## **WEST CARSON**

## TRANSIT ORIENTED DISTRICT SPECIFIC PLAN















### County of Los Angeles

## WEST CARSON TOD SPECIFIC PLAN



#### **ACKNOWLEDGMENTS**

#### **BOARD OF SUPERVISORS**

Hilda Solis, First District

Mark Ridley-Thomas, Second District

Sheila Kuehl, Third District

Janice Hahn, Fourth District, Chair

Kathryn Barger, Fifth District

#### SECOND SUPERVISORIAL DISTRICT

Karly Katona, Associate Chief Deputy

David Riccitiello, Senior Deputy for Economic

Development

Ronald Fisher Jr., Assistant Deputy

Charles Turner, Assistant Deputy for Economic

Development

#### REGIONAL PLANNING COMMISSION

Doug Smith, First District

David W. Louie, Second District

Laura Shell, Third District

Elvin W. Moon, Fourth District, Chair

Pat Modugno, Fifth District, Vice Chair

## DEPARTMENT OF REGIONAL PLANNING

Amy J. Bodek, AICP, Director of Regional Planning

Dennis Slavin, Chief Deputy Director

Mark Child, AICP, Deputy Director

Soyeon Choi

Connie Chung, AICP

Leon D. Freeman, AICP

Nick Franchino, AICP, GISP

Anita D. Gutierrez, MPL, AICP

Daniel Hoffman, GISP

Maya Saraf

## OFFICE OF THE COUNTY COUNSEL

Elaine M. Lemke, Assistant County Counsel
Jill M. Jones, Senior Deputy County Counsel
Starr Coleman, Senior Deputy County Counsel

## WEST CARSONTOD SPECIFIC PLAN TASK FORCE

Los Angeles County Arts Commission

Community Development Commission of the County of Los Angeles

Los Angeles County Department of Health Services

Los Angeles County Department of Mental Health

Los Angeles County Department of Parks and Recreation

Los Angeles County Department of Public Health

Los Angeles County Department of Public Works

Los Angeles County Sheriff's Department

Assembly Member David Hadley's Office

City of Carson

City of Los Angeles

Harbor City/Harbor Gateway Chamber of Commerce

Harbor City Neighborhood Council

LA BioMed

Metro

South Bay Cities Council of Governments

Torrance Transit

#### **TABLE OF CONTENTS**

Chapter 1: Introduction	8
INTRODUCTION	9
OVERVIEW	9
COUNTY FOCUS ONTRANSIT ORIENTED DEVELOPMENT	9
PURPOSE & INTENT	11
SPECIFIC PLAN LOCATION	12
PROJECT SETTING AND BACKGROUND	14
RELATIONSHIP TO OTHER RELEVANT PLANS AND PROGRAMS	18
COMMUNITY ENGAGEMENT	20
ORGANIZATION OF THE SPECIFIC PLAN HOW TO USE THE SPECIFIC PLAN/SPECIFIC PLAN AUTHORITY	23
HOW TO USE THE SPECIFIC PLAN/SPECIFIC PLAN AUTHORITY	24
Chapter 2: Vision, Goals, and Policies	25
VISION, GOALS AND POLICIES	26
VISION STATEMENT	26
OVERALL GOALS & POLICIES	27
Chapter 3: Land Use and Design Guidelines	33
LAND USE & URBAN DESIGN FRAMEWORK/REGULATING CODE	
PURPOSE AND SCOPE	34 34
LAND USE APPLICABILITY	35
SPECIAL REQUIREMENTS	35
REGULATING CODE	40
GENERAL DEVELOPMENT STANDARDS	103
URBAN DESIGN STANDARDS	107
Chapter 4: Mobility and Public Realm	133
INTRODUCTION	134
GOALS AND POLICIES	134
STREET NETWORK	136
TORRANCE BOULEVARD	136
VERMONT AVENUE	137
NORMANDIE AVENUE	138
CARSON STREET	140
223 <sup>RD</sup> STREET	141
TRANSIT CIRCULATION	142
LOCAL BUS SERVICES BUS AND BIKE INTERFACE	143 144
TRANSIT ACCESS, COMFORT AND SAFETY	144
FIRST-LAST MILE STRATEGIES	144
PATHWAYS	147
STREETSCAPE IMPROVEMENTS	149
PUBLIC REALM DESIGN AND PARK STRATEGIES	157
PEDESTRIAN ENVIRONMENT	158
NEW PARK OPPORTUNITIES	176
BICYCLE CIRCULATION	184
SAFETY AND COMFORT	191
SAFE ROUTES TO SCHOOL	191
PARKING STANDARDS	194

Chapter 5: Infrastructure	198
INTRODUCTION	199
WATER SERVICES	199
WATER SERVICES EXISTING CONDITIONS	199
WATER SERVICES FUTURE CONDITIONS	201
SEWER SERVICES	205
SEWER SERVICES EXISTING CONDITIONS	206
SEWER SERVICES FUTURE CONDITIONS	207
STORM WATER SERVICE	210
STORM DRAINAGE EXISTING CONDITIONS	210
STORM DRAINAGE FUTURE CONDITIONS	210
GREEN INFRASTRUCTURE RECOMMENDATIONS	211
SOLID WASTE MANAGEMENT	214
ELECTRICAL SERVICES	214
NATURAL GAS SERVICES	215
TELECOMMUNICATIONS AND CABLE SERVICES	215
Chapter 6: Economic Development Strategy	216
ECONOMIC DEVELOPMENT STRATEGY	217
INTRODUCTION	217
OPPORTUNITIES FOR ECONOMIC DEVELOPMENT	217
Chapter 7: Implementation and Administration	226
IMPLEMENTATION AND ADMINISTRATION	227
GENERAL ADMINISTRATION	227
PROJECT REVIEW PROCEDURES	231
IMPLEMENTATION AND FINANCING STRATEGY	235
LOCAL TAX INCREMENT AND ASSESSMENT DISTRICTS	236
OTHER LOCAL SOURCES OF FUNDS	237
REGIONAL AND STATE SOURCES OF FUNDS	238
FEDERAL SOURCES	241

#### LIST OF FIGURES

FIGURE 1.1REGIONAL LOCATION	10
FIGURE 1.2 PROJECT AREA	13
FIGURE 1.3 LOCAL CONTEXT	15
FIGURE 3.1 LAND USE FRAMEWORK PLAN	36
FIGURE 3.2 PROPOSED ZONING: WEST CARSON RESIDENTIAL 1 AREAS	4
FIGURE 3.3 PROPOSED ZONING: WEST CARSON RESIDENTIAL 3 AREAS	45
FIGURE 3.4 PROPOSED ZONING: WEST CARSON RESIDENTIAL 4 AREAS	5′
FIGURE 3.5 STREETS WITH FRONTAGE REQUIREMENTS	52
FIGURE 3.6 PROPOSED ZONING: RESIDENTIAL PLANNED DEVELOPMENT AREAS	59
FIGURE 3.7 PROPOSED ZONING: NEIGHBORHOOD COMMERCIAL AREAS	6
FIGURE 3.8 PROPOSED ZONING: UNLIMITED COMMERCIAL AREAS	66
FIGURE 3.9 PROPOSED ZONING: INDUSTRIAL FLEX AREAS	7′
FIGURE 3.10 ENCROACHMENT PLANE FOR INDUSTRIAL USES ABUTTING RESIDENTIAL USES	78
FIGURE 3.11 PROPOSED ZONING: HARBOR- UCLA MEDICAL ZONE AREAS	82
FIGURE 3.12 PROPOSED ZONING: MIXED USE 1 ZONE AREAS	84
FIGURE 3.13 PROPOSED ZONING: MIXED USE 2 ZONE AREAS	94
FIGURE 3.14 PROPOSED ZONING; PUBLIC ZONE AREAS	102
FIGURE 3.15 SHOPFRONT FRONTAGE TYPE	114
FIGURE 3.16 FORECOURT FRONTAGE TYPE	116
FIGURE 3.17 GALLERY FRONTAGE TYPE	118
FIGURE 3.18 ARCADE FRONTAGE TYPE	120
FIGURE 3.19 TERRACE FRONTAGE TYPE	122
FIGURE 3.20 STOOP FRONTAGE TYPE	124
FIGURE 4.1 STREET NETWORK	139
FIGURE 4.2 EXISTING TRANSIT NETWORK	143
FIGURE 4.3 FLOATING BUS STOP AND BIKE CHANNEL DESIGN	144
FIGURE 4.4 PROPOSED TRANSIT STOP RELOCATION	145
FIGURE 4.5 FIRST AND LAST MILE PATHWAY NETWORK MAP	148
FIGURE 4.6 PROPOSED VERMONT AVENUE STREETS CAPE IMPROVEMENTS	150
FIGURE 4.7 PROPOSED CARSON STREET STREETSCAPE IMPROVEMENTS	15
FIGURE 4.8 GREEN-BACKED SHARROWS	152
FIGURE 4.9 PROPOSED 223RD STREET 82'-ROW STREETSCAPE IMPROVEMENTS	152
FIGURE 4.10 PROPOSED 223RD STREET 100'-ROW STREETSCAPE IMPROVEMENTS	153
FIGURE 4.11 PROPOSED 220TH STREET STREETSCAPE IMPROVEMENTS (HARBOR-UCLA MEDICAL CENTER)	154
FIGURE 4.12 PROPOSED 220TH STREET STREETSCAPE IMPROVEMENTS	154
FIGURE 4.13 PROPOSED 220TH STREET PEDESTRIAN BRIDGE IMPROVEMENTS	15
FIGURE 4.14 PROPOSED NORMANDIE AVENUE STREETSCAPE IMPROVEMENTS	156
FIGURE 4.15 PEDESTRIAN NETWORK MAP	159
FIGURE 4.16 PEDESTRIAN CROSSING MAP	162
FIGURE 4.17 STREET TREE PLAN	165
FIGURE 4.18 STREET TREES: CARSON STREET	169
FIGURE 4.19 STREET TREES: VERMONT AVENUE	170
FIGURE 4.20 STREET TREES: 220TH STREET (WEST OF VERMONT AVENUE)	17
FIGURE 4.21 STREET TREES: 220TH STREET (EAST OF VERMONT AVENUE)	172
FIGURE 4.22 STREET TREES: 223RD STREET (WEST OF VERMONT AVENUE)	173
FIGURE 4.23 STREET TREES: 223RD STREET (EAST OF VERMONT AVENUE)	174
FIGURE 4.24 DESIGN RECOMMENDATIONS	17
FIGURE 4.25 NEW PARK OPPORTUNITIES	177
FIGURE 4.26 POCKET PARK CONCEPT AT THE CALTRANS PARK-N-RIDE LOT AT CARSON STREET AND INTERSTATE 110	178
FIGURE 4.27 POCKET PARK CONCEPT AT THE EAST END OF 220TH STREET	179
FIGURE 4.28 POCKET PARK CONCEPT AT 208TH STREET AND JAVELIN STREET	180
FIGURE 4.29 POCKET PARK CONCEPT FOR THE HARBOR-UCLA KINDERCARE SITE (OPTION 1)	18
FIGURE 4.30 POCKET PARK CONCEPT FOR THE HARBOR-UCLA KINDERCARE SITE (OPTION 2)	182
FIGURE 4.31 POCKET PARK CONCEPT FOR THE EAST END OF 214TH STREET	183
FIGURE 4.32 BIKE FACILITY TYPES	184
FIGURE 4.33 BICYCLE NETWORK	186

FIGURE 4.34 PROPOSED 208TH STREET WATER CHANNEL BIKEWAY	188
FIGURE 4.35 MEYLER STREET ELEMENTARY SCHOOL SAFE ROUTES TO SCHOOL MAP	192
FIGURE 4.36 VAN DEENE AVENUE ELEMENTARY SCHOOL SAFE ROUTES TO SCHOOL MAP	193
FIGURE 4.37 PARKING	195
FIGURE 5.1 WATER SYSTEM- PIPE MATERIAL	200
FIGURE 5.2 WATER SYSTEM- PIPE SIZE	202
FIGURE 5.3 WATER SERVICES AREA OF CONCERN	204
FIGURE 5.4 SANITARY UTILITIES	206
FIGURE 5.5 SEWER SERVICES AREA OF CONCERN	209
FIGURE 5.6 STORM DRAIN SYSTEM	213
LIST OF TABLES	
TABLE 3.1 LAND USE SUMMARY	39
TABLE 3.2 USE REGULATIONS: R-1 ZONE	42
TABLE 3.3 SITE CONFIGURATION REGULATIONS: R-1 ZONE	43
TABLE 3.4 USE REGULATIONS: R-3 ZONE	46
TABLE 3.5 SITE CONFIGURATION REGULATIONS: R-3 ZONE	47
TABLE 3.6 USE REGULATIONS: R-4 ZONE	53 54
TABLE 3.7 SITE CONFIGURATION REGULATIONS: R-4 ZONE TABLE 3.8 FRONTAGE CATEGORIES: R-4 ZONE	54 55
TABLE 3.9 USE REGULATIONS: NC ZONE	62
TABLE 3.10 SITE CONFIGURATION REGULATIONS: NC ZONE	63
TABLE 3.11 USE REGULATIONS: UC ZONE	67
TABLE 3.12 SITE CONFIGURATION REGULATIONS: UC ZONE	68
TABLE 3.13 USE REGULATIONS: IF ZONE	72
TABLE 3.14 SITE CONFIGURATION REGULATIONS: IF ZONE	74
TABLE 3.15 FRONTAGE CATEGORIES: IF ZONE	75
TABLE 3.16 YARD SETBACK FOR NEW INDUSTRIAL USES ABUTTING A RESIDENTIAL USE	79
TABLE 3.17 SITE CONFIGURATION REGULATIONS (HARBOR-UCLA MEDICAL)	81
TABLE 3.18 USE REGULATIONS: MU1 ZONE	85
TABLE 3.19 SITE CONFIGURATION REGULATIONS: MU1 ZONE	87
TABLE 3.20 FRONTAGE CATEGORIES: MU1 ZONE	88
TABLE 3.21 USE REGULATIONS: MIXED USE 2 (MU2)	92
TABLE 3.22 SITE CONFIGURATION REGULATIONS: MU2 ZONE	96
TABLE 3.23 FRONTAGE CATEGORIES: MU2 ZONE	97
TABLE 3.24 USE REGULATIONS (P ZONE)	100
TABLE 3.25 SITE CONFIGURATION REGULATIONS (P ZONE)	101
TABLE 3.26 FRONTAGE CATEGORIES	112
TABLE 3.27 SHOPFRONT FRONTAGE TYPE	114
TABLE 3.28 FORECOURT FRONTAGE TYPE	115
TABLE 3.29 GALLERY FRONTAGE TYPE	117
TABLE 3.30 ARCADE FRONTAGE TYPE	119
TABLE 3.31 TERRACE FRONTAGE TYPE	121
TABLE 3.32 STOOP FRONTAGE TYPE	123
TABLE 4.1 MINIMUM BICYCLE PARKING REQUIREMENTS	190
TABLE 4.2 PARKING REQUIREMENTS TABLE 7.1 MODIFICATIONS	196 232
	ZJZ

## 

WEST CARSON TOD SPECIFIC PLAN [9]

#### INTRODUCTION

#### **OVERVIEW**

The West Carson Transit Oriented District (TOD) Specific Plan offers an incredible opportunity to create more engaging and vibrant places by leveraging the community's assets, connecting uses and activities, and attracting future investment. Los Angeles County Metropolitan Transportation Authority's Carson Station's proximity to numerous community facilities, including the Harbor-UCLA Medical Center campus, creates opportunities for improving the built environment and overall community livability, but there are also challenges that must be addressed as part of a successful planning process.

The West Carson TOD Specific Plan (Specific Plan) will guide future transit oriented development to create a distinct identity; improve connections and access for all users; and improve the safety, economic vitality, and overall quality of life for the West Carson community.

The Specific Plan will be used in conjunction with the Los Angeles County 2035 General Plan (General Plan) and Los Angeles County Code (County Code) to provide more detailed design and development criteria for individual project proposals and public improvements. The plan defines the proposed land use plan, development standards, infrastructure improvements, design guidelines, and implementation programs for any proposed project in the Specific Plan area.

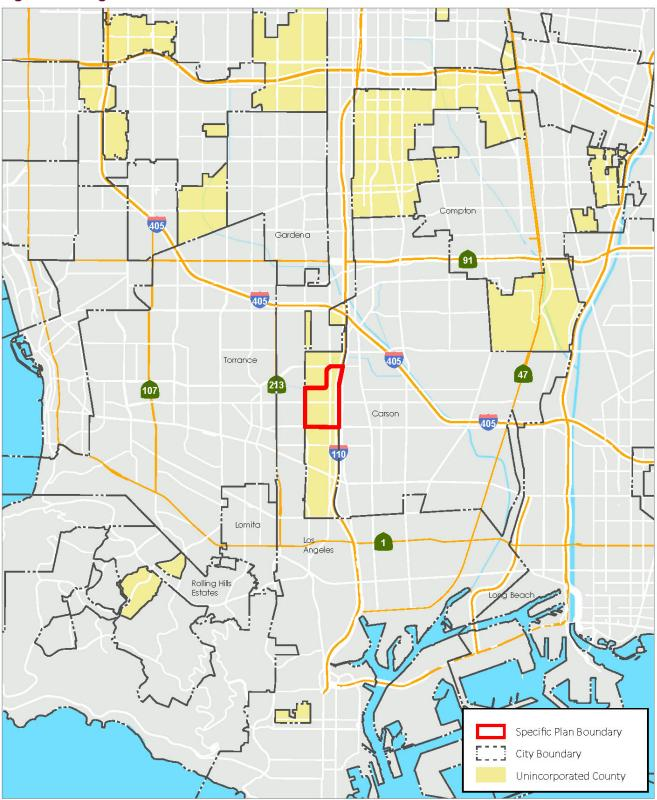
## COUNTY FOCUS ON TRANSIT ORIENTED DEVELOPMENT

The County of Los Angeles (County) adopted a strong policy framework in its General Plan for implementing smart growth and providing healthy, livable, and equitable communities. As part of the General Plan update, the County identified several urban and suburban areas with access to major transit and commercial corridors as priority policy areas for infill development. These transit oriented district priority areas are recognized as areas well suited for higher density housing and major commercial, mixed uses surrounding existing employment, and civic activity nodes. To spur this type of development, the General Plan establishes the TOD Program, which provides guidance for the preparation of TOD specific plans (or similar mechanisms) to address the unique characteristics and needs of each community with regard to access, connectivity, pedestrian improvements, and safety.

#### What is a Specific Plan?

A specific plan is one of several policy or regulatory tools used by local governments to guide community development. While a general plan sets forth goals, objectives, policies, programs for the entire jurisdiction, the specific plan does so for a localized area and in greater detail. The authority for preparing a specific plan is in the California Government Code sections 65450 through 65457. The law allows, but does not require, the planning agency to prepare and adopt specific plans for the systematic execution of the general plan. According to State law, all specific plans must consistent with the adopted general plan, and all subdivision and development activity must be consistent with the specific plan.

Figure 1.1 Regional Location



WEST CARSON TOD SPECIFIC PLAN [11]

The West Carson TOD Specific Plan applies to a portion of the unincorporated area in the Second District known as "West Carson.' Throughout the planning process several stakeholders expressed general disagreement with the area being identified as "West Carson.'

Use of the name to identify the unincorporated area within which this Specific Plan is located is not intended to establish a precedent. Should the of name this unincorporated area be changed at some time in future, this TOD Specific Plan would be updated

These plans are to be used as policy and implementation tools to:

- »» Increase walking, bicycling, and transit ridership and reduce vehicle miles traveled.
- »» Facilitate compact, mixed-use development.
- »» Increase economic activity.
- »» Facilitate the public investment of infrastructure improvements.
- »» Streamline the environmental review process for future infill development projects.

While the term "transit oriented development" is used to refer to individual development projects, buildings, or other improvements in proximity to transit stations (often as public/private partnerships), it does not accurately capture the important relationship between transit stations and their surrounding communities. "Transit oriented district" (sometimes referred to as transit oriented community) is a more appropriate term for referring to areas, neighborhoods, or communities with concentrated residential, commercial, and mixeduse development served by high-quality transit. The provision of a variety of transportation options for these districts or communities will help to reduce greenhouse gas (GHG) emissions, increase transit ridership, promote walking and biking, reduce vehicle miles traveled, and facilitate housing and employment opportunities for all residents in the region. It will also improve the performance of the street, highway, and freeway system. Given the presence of the Harbor-UCLA Medical Center, Carson Station functions as both an origin and destination station that could benefit from the type of development and improvements that transit oriented communities can provide.

#### **PURPOSE & INTENT**

The overall purpose of the Specific Plan is to provide comprehensive direction for the development and facilitate implementation of the goals and policies of the General Plan, including the vision for the TOD priority areas. The intent of the Specific Plan is to expand opportunities for compact, infill development that is compatible with and supports the intensification of Harbor-UCLA, yet is sensitive to the existing single-family neighborhoods. The Specific Plan facilitates increased housing opportunities and employment-generating uses proximate to the Carson Street (rapid bus transitway) station to take advantage of the significant local and regional transit services already provided in the area. The Specific Plan lays the foundation to create a more walkable, transit-oriented area with a mix of land uses that is accessible by all modes of transportation, including transit, walking, and bicycling.

The Specific Plan will not only establish a vision for the West Carson community, but will provide the regulatory framework—which includes policies, development standards, design standards, and recommended capital improvement projects—that will help to achieve that vision. An implementation and financing strategy is also included to support future implementation of the plan.

#### SPECIFIC PLAN LOCATION

The unincorporated territory of West Carson encompasses about 2.3 square miles of land between the cities of Torrance to the north, Harbor City (City of Los Angeles neighborhood) to the south, Carson to the east, and the cities of Los Angeles and Torrance to the west. The Specific Plan covers approximately 319 acres in West Carson within a half-mile radius of Metro's Carson Station, a bus rapid transit stop along a designated bus lane adjacent to Interstate 110. The project area is generally bounded by the 208th Street flood control channel to West Torrance Boulevard to the north, 223rd Street to the south, Interstate 110 to the east, and Normandie Avenue to the west as seen in Figure 1.2, Project Area.

A notable portion (22 percent) of the project area contains the Harbor-UCLA Medical Center, a major employment center that draws people from across the entire Los Angeles region. The project area is also just south of the Harbor Gateway Transit Center, which is a regional transit hub that connects the South Bay area to Downtown Los Angeles and other locations throughout the County. To the west of the project area is the community planning area known as Harbor Gateway in the City of Los Angeles, and to the east is the City of Carson.

Interstate 110, which runs along the eastern edge of the project area, travels north-south for about 32 miles, connecting Pasadena and Downtown Los Angeles in the north with San Pedro and the Port of Los Angeles in the south. Interstate 110 is a principle route for freight traveling from the port of Los Angeles to rail yards and warehouses further inland, which has resulted in a high number of industrial land uses adjacent to the highway.

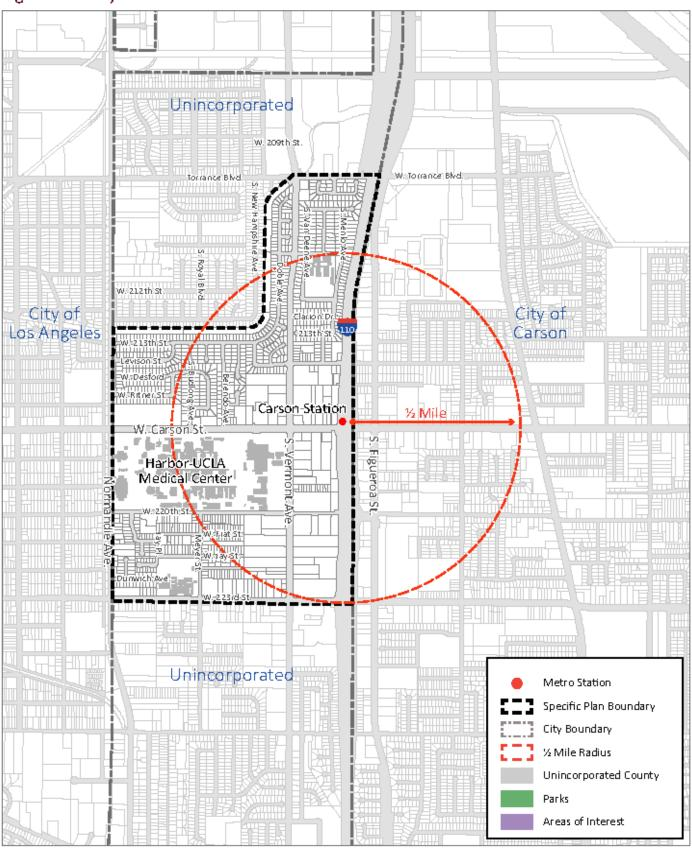
The plan area's relation to its regional vicinity is displayed in Figure 1.3, Local Context.





WEST CARSON TOD SPECIFIC PLAN [13]

Figure 1.2 Project Area



CHAPTER 1. INTRODUCTION

#### PROJECT SETTING AND BACKGROUND

Currently, the Carson Street corridor through the West Carson community is crowded and full of activity—it is a high traffic thoroughfare serving travel needs to Interstate 110, adjacent cities, surrounding neighborhoods, and the Harbor-UCLA Medical Center.

#### Land Use and Urban Design Character

Central to the Specific Plan project area is the Harbor-UCLA campus, which is the activity hub of the West Carson community. Surrounding the campus along the north side of Carson Street and east side of Vermont Avenue are mainly low-density strip malls and auto-centric businesses—such as chain fast-food establishments, supermarkets, pharmacies, gas stations, and health-care-related offices. Commercial development in the project area is characterized by large community-serving retailers interspersed with smaller stores and services that vary in scale, style, orientation, lot coverage, and setback from the sidewalk and property lines. On-site parking is generally provided either at the front or side of a building and is typically underutilized. Many of the commercial structures are older, poorly maintained, and lack quality of design.

Beyond this commercial core, the project area is made up of residential development in the northern and southern portions, including two public elementary schools. Land uses along Vermont Avenue, the primary north-south arterial running through the community, consists of several multi-family housing projects and small areas of light industrial properties, many of which are used for warehousing, distribution, and storage, and small equipment-manufacturing facilities. Very few parcels are vacant in the project area, and there are no designated public parks.

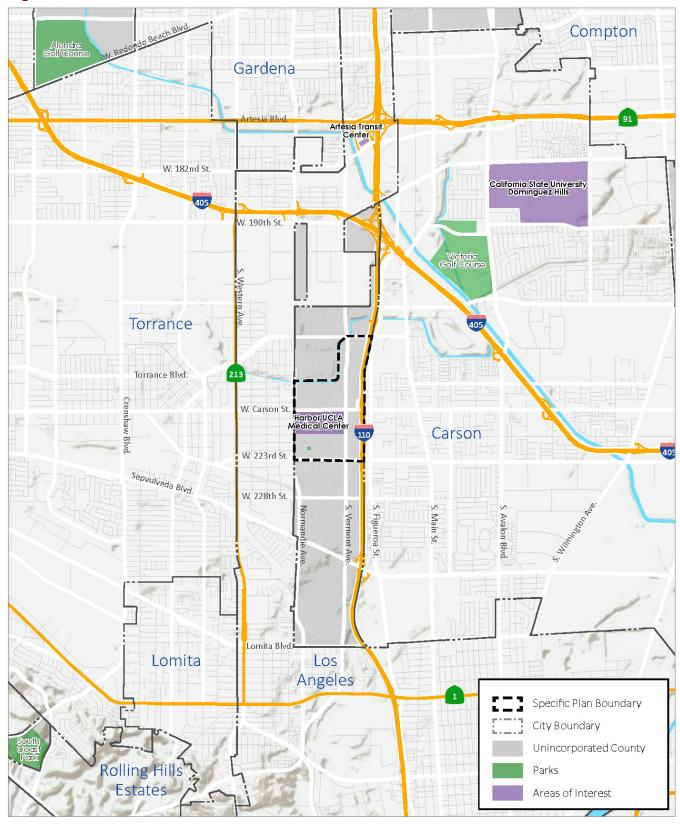
#### Mobility and Parking

West Carson is well served by bus transit, regional arterial roadways, and the adjacent Interstate 110 freeway. Roadways function well overall, with congestion occurring primarily along Carson Street and Vermont Avenue in proximity to Carson Street. It has main bus transit corridors with multiple bus routes from various local transit agencies and a bus rapid transit station at Interstate 110 and Carson Street. On-street parking is sufficient overall to serve the area's residential and commercial uses, but constrained along roadways surrounding the Harbor-UCLA Medical Center.

Though there is a completed sidewalk network, the overall pedestrian and bikeway network is limited and somewhat disconnected.

WEST CARSON TOD SPECIFIC [ 15 ]

Figure 1.3 Local Context



[16] CHAPTER 1. INTRODUCTION



The current environment is not friendly or attractive and feels unsafe to users and therefore does not promote bicycle and walking.

#### Infrastructure

Current water supply, sanitary systems, and drainage systems in West Carson are in good condition, and capacities are sufficient to serve the existing community. Solid-waste-processing facilities serving West Carson and the Los Angeles metropolitan area as a whole lack capacity to handle expected future volumes of waste.

#### **Economic Market Conditions**

West Carson differs in several key ways from the County as a whole: It features a proportionally large Health Care sector, slightly faster employment growth, and higher rate of homeownership.

Within West Carson, in 2015, the four largest sectors by number of jobs: Health Care (19.8 percent), Construction (10.9 percent), Wholesale Trade (10.8 percent), and Accommodation and Food Services (9.8 percent) accounted for 51.3 percent of all jobs in the area. The Harbor- UCLA Medical Center is the largest employer in the Study Area, also home to the Los Angeles Biomedical Research Institute (LA BioMed), one of the largest independent, not-for-profit biomedical research institutes in the United States.

Between 2010 and 2015, the total number of jobs in West Carson grew from 14,866 to 17,014, an increase of 14.4 percent, indicating that the local economy has begun to recover from the Great Recession. In addition, this pace of



WEST CARSON TOD SPECIFIC PLAN [17]



job growth has been significantly faster than the County, where the number of jobs increased 8.8 percent over the same time period. Passage of the Affordable Care Act is likely responsible for a portion of the increase in healthcare jobs, while the expansion of the medical center and new residential development are primarily responsible for new construction jobs.

#### **Unemployment Rate**

West Carson has a lower unemployment rate than the County. In August 2015, the unemployment rate in West Carson was 5.9 percent, lower than the County's rate of 7.0 percent.

#### Major Employment Generators

The Harbor-UCLA Medical Center campus is a key economic driver for the West Carson economy and wider South Bay region. Its 70 primary and specialty-care clinics are staffed by more than 4,000 employees, and supported by an annual operating budget of approximately \$677 million.

The Campus Master Plan proposes to add nearly 1.1 million square feet<sup>1</sup> of new medical space, augmenting the existing footprint of 1.1 million square feet. This major renovation represents a crucial investment in the Healthcare sector, a significant growth industry within the County.

The Biotechnology industry is also expected to grow as a result of the Campus Master Plan. LA Biomed already attracts millions of research dollars each year; vaccines and other medical discoveries originating at LA BioMed have already resulted in a number of spin-off companies—including several based in Southern California. Once the Master Plan is complete, LA BioMed's aging research facilities will be consolidated into a thriving, incubator space with 202,000 square feet of new facilities.

In addition to LA BioMed's research facilities, the County approved the creation of a new 250,000 square foot Bioscience Tech Park to be located on the Harbor-UCLA Medical Center campus. This will be a public/private partnership to develop a \$110-125 million facility that would create between 800 and 900 jobs.<sup>2</sup> Until now, however, the lack of a larger "hub" of biomedical research facilities has been a detriment to this sector's growth.

<sup>1</sup> County Department of Public Works. Notice of Preparation of an Environmental Impact Report and Notice of Public Scoping Meeting. June 29, 2015.

<sup>2</sup> MyLAnews.com. "LA County Lays Groundwork for Biotech Park at Harbor-UCLA Medical Center." April 28, 2015.

CHAPTER 1. INTRODUCTION

## RELATIONSHIP TO OTHER RELEVANT PLANS AND PROGRAMS

This section describes how existing County or applicable agency plans and programs have helped set the discussion and regulatory framework for the Specific Plan area.

#### Los Angeles County 2035 General Plan

The General Plan identifies 11 Planning Areas and provides goals and objectives for all of the unincorporated areas in the County. West Carson is identified in the General Plan as an Opportunity Area for TOD redevelopment and infill, with significant portions of the project area designated as Industrial Flex District, Neighborhood Center, or Corridor. This Specific Plan shall be consistent with the General Plan.

#### **Los Angeles County Code**

Since the project area is in unincorporated territory, the regulations defined in this Specific Plan are in addition to the provisions of Title 22 (Planning and Zoning) and others as noted by the County Code. The provisions of the Specific Plan shall prevail and supersede the applicable provisions of the County Code.

#### Los Angeles County TOD Access Study

In February 2013, the Department of Regional Planning (Regional Planning) conducted a TOD Access Study as part of the General Plan in consultation with the Department of Public Works (Public Works) and Metro. The purpose of the study was to assess station access capacity and needs within nine proposed TODs throughout the County, including Carson Station. Several recommendations regarding bike facilities were made for the area surrounding Carson Station, and Regional Planning has been working in conjunction with Public Works to incorporate many of those recommended facilities, including Class IV bike lanes and a cycle track.

#### Harbor-UCLA Medical Center Master Plan

In 2016, the County proposed the Harbor-UCLA Campus Master Plan to enhance the unique, interactive relationship between the clinical, educational, and research components of the Harbor-UCLA Medical Center campus. The Harbor-UCLA Campus Master Plan envisions a significantly different campus from what exists today. The new campus design is intended to better engage Carson Street and the surrounding community through a new pedestrian trail along Carson Street and a landscape design that opens the campus more to the street. The master plan also presents an opportunity to address certain issues that affect the

WEST CARSON TOD SPECIFIC PLAN [19]

surrounding community, such as crime, safety, and sanitation concerns with the homeless population. To inform the campus planning efforts, the master plan considers the quality of the built environment of the Harbor-UCLA Medical Center and incorporates the following built-environment principles:

- >>> Create a friendlier, more easily accessible place for patients.
- »» Enhance the integration of the campus with Carson Street activity.
- »» Enhance the integration of the campus with transit oriented development along Vermont Avenue and Carson Street.
- »» Improve the physical relationships between Harbor-UCLA and LA BioMed to enhance the operational efficiency of the campus.



#### Other Relevant Regulatory Plans and Programs

Below is a list of other regulatory agencies or documents that will need to be consulted as the Specific Plan is developed, for any type of development in the plan area or project area.

»» First-Last Mile Strategic Plan (Metro). This plan contains guidelines and outlines a specific infrastructure improvement strategy, the Metro Pathway, to facilitate easy, safe, and efficient access to Metro transit facilities, including the Carson Street BRT station. It is intended to serve as a resource to agencies in the region working to update programs, land-use plans, planning guidelines, business models, entitlement processes, and other tools that take advantage of the County's significant investment in the public transportation network. Relevant strategies from the First-Last Mile plan were applied to mobility recommendations for this Specific Plan.



CHAPTER 1. INTRODUCTION

- »» Harbor Gateway Community Plan (City of Los Angeles). This plan contains the land use, circulation, and service systems goals, policies, and programs for incorporated Harbor Gateway community planning area of the City of Los Angeles adjacent the project area to the west, and guides the land use decisions regarding development.
- »» Carson Master Plan of Bikeways (City of Carson). This plan contains goals, policies, and actions; proposed bicycle infrastructure improvements and programs; funding sources; and design guidelines to comprehensively plan for bicycle transportation throughout the city of Carson, including Carson Street adjacent to the Specific Plan area. This plan was used in identifying appropriate bikeway connections from West Carson into Carson.
- »» Carson Street Mixed-Use District Master Plan (City of Carson). This plan contains development standards and design guidelines; public improvement objectives, concepts, and design proposals; and implementation strategies for the proposed mixed-use district on a 1.75-mile section of Carson Street in the City of Carson. The development regulations and streetscape improvements were considered in preparing the standards for this Specific Plan.

#### COMMUNITY ENGAGEMENT

As part of the planning process for the Specific Plan, County staff from Regional Planning facilitated community outreach events that helped shape the Specific Plan.

#### West Carson TOD Specific Plan Task Force

The West Carson TOD Specific Plan Task Force was convened by Regional Planning for the express purpose of guiding the preparation of this plan. The task force consisted of Regional Planning staff; representatives from other County agencies, including the Departments of Public Health, Parks and Recreation, Public Works, the Community Development Commission, the Arts Commission; and other key stakeholders, including the Cities of Carson and Los Angeles and Metro. Task Force members met quarterly throughout the Specific Plan preparation process to review key project products and provide input at major milestones of the project and on draft documents.

Throughout the planning process for the Specific Plan, Regional Planning staff met with and received input from the following community groups and stakeholders:

- »» Harbor City/Harbor Gateway Chamber of Commerce
- »» South Bay Cities Council of Governments
- »» Harbor City Neighborhood Council
- >>> South Bay Coalition to End Homelessness
- »» Harbor-UCLA Medical Center
- »» Van Deene Avenue Elementary School
- »» Second District Board Office
- »» Del Amo Action Committee
- »» Torrance Transit
- »» Developers: Equassure, Inc., Blackwood Real Estate, Abode Communities
- »» West Carson residents
- »» Prevention Institute
- >>>> LA BioMed
- »» California Department of Transportation (Caltrans)

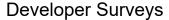


#### **Community Workshops**

On November 17, 2015, and February 6, 2016, Regional Planning hosted two public workshops to solicit community input regarding the Specific Plan project. Attendees included residents, business owners, County staff, and property owners. Key themes from the workshops included:

- »» Astrong desire for pedestrian and bicycle improvements and street beautification.
- »» Improved access and amenities.
- »» Limited density mixed-use development along main corridors.
- >>> Beautification of existing commercial development.

- »» Measures to reduce traffic speeds along Vermont Avenue.
- »» Better gateway and entryway monuments that define the community.
- »» Improved pedestrian safety and access in proximity to elementary schools.
- »» A great need for parks and community space.
- »» Open parts of the Harbor-UCLA campus to the community.
- »» Redesign Carson Metro Silver Line Station to improve safety and access.
- »» Address homeless population surrounding the Harbor-UCLA campus.



The County distributed a survey to developers in the County-South Bay-West Carson area to solicit information regarding the strength of the commercial and residential markets, potential redevelopment opportunity sites, and incentives that would better attract development in West Carson. The surveys were distributed in written format and had a small but valuable number of respondents. Respondent feedback noted the following findings:

- »» The residential market for high density housing (at up to 200 dwelling units per acre (du/ac) is very strong based on very low amount of multi-family housing stock, but would require parcel assembly.
- >>> The commercial market is likely overserved and contributes to low rental rates and vacancies.
- >>> The mixed-use areas identified in the Specific Plan along Carson Street present good opportunity sites.
- »» Affordable housing projects are likely to score very competitively for cap-and-trade funding and special needs/affordable housing subsidies.
- »» Developers are most interested in a streamlined entitlement process incentive.







WEST CARSON TOD SPECIFIC PLAN [23]

#### Harbor-UCLA Medical Center Surveys

In May 2016, surveys were distributed to employees at the Harbor-UCLA-Medical Center to collect information on employee commutes, housing options, and amenity and improvement suggestions for the Specific Plan area. The survey was distributed both in written and online formats and had over 180 respondents.

The average commute for most employees to the medical center was between two and 10 miles, and the majority of those drive alone.

Factors that employees noted would encourage them to use public transit included improved safety at and around the stations, accessibility to the stations, more frequent/later service, and fewer transfers between lines. Employees also noted that a larger supply of more decent, affordable, and primarily single-family housing and improved safety in West Carson would encourage them to live closer to the hospital campus. Suggested improvements for the Specific Plan area included: a wider variety of places to eat and drink, improved landscaping and open spaces, a farmers' market, improved lighting at night, control of the transient population, a shuttle service, and pedestrian improvements.

#### ORGANIZATION OF THE SPECIFIC PLAN

The Specific Plan covers the following topics:

- Introduction. Covers the purpose and context for the Specific Plan, an overview of the planning process, and the plan's relationship to other relevant plans and programs.
- 2. Vision & Goals. Outlines the vision for the community and the overarching goals and policies for achieving that vision.
- 3. Land Use and Urban Design Framework. Identifies the land use and urban design framework, including permitted uses and regulations and development standards for each of the Specific Plan zones, including building height, density, parking, site configuration, building design, open space and landscaping requirements, and other design standards.
- **4. Mobility.** Provides a summary of the proposed mobility plan, including the vehicular, pedestrian, bicycle, transit, and parking networks.
- **5. Infrastructure.** Addresses the critical infrastructure requirements associated with future development in the Specific Plan area, including water, sewer, stormwater, solid waste, and public services.

CHAPTER 1. INTRODUCTION

- **6. Economic Development.** Highlights opportunities for economic development in the plan area and associated community benefits.
- **7. Capital Improvement Plan.** Details the capital improvement recommendations and phasing for the plan.
- 8. Implementation and Administration. Provides specific implementation and financial strategies for realizing the goals of the Specific Plan as well as describing project review and administrative procedures required for amendments and/or modifications to the plan.

### HOW TO USE THE SPECIFIC PLAN/SPECIFIC PLAN AUTHORITY

Under California Law (Government Code §§ 65450 et seq.), cities and counties may adopt specific plans to develop policies, programs, and regulations to implement the jurisdiction's adopted general plan. The specific plan, therefore, serves as a bridge between the general plan and individual development projects.

Specific plans are similar to development zoning ordinances in that they establish implementation through the use of development regulations. However, unlike the County Code, the West Carson TOD Specific Plan is targeted to a specific planning area to allow for greater flexibility and specificity.

This Specific Plan was adopted by ordinance and is intended to be used by residents, business and property owners, developers, designers, County staff, and elected officials in the review of proposed development projects in the project area. The Specific Plan should be used in conjunction with the goals, policies, and regulations in the General Plan and County Code to guide users through the development review process. It is important to note that the Specific Plan only establishes land use zones, land use regulations, and development standards. Any particular development proposals would occur through private investment following the adoption of the Specific Plan.

# 02

VISION, GOALS, AND POLICIES

#### **VISION, GOALS AND POLICIES**

The Specific Plan is shaped by the community's vision for the area in the future. A combination of underutilized land; a community's desire for a new identity, streetscape and façade improvements, and enhanced pedestrian and bicycle connections; and the project area's proximity to a freeway, Metro transit stop, and a major employment center make West Carson an ideal candidate for reinvestment and future development opportunities. The Specific Plan will establish the foundation for a more livable, accessible, and sustainable community by:

- Changing zoning to allow for new housing and mixed-use development opportunities
- Focus on a multimodal approach to transportation
- Create a strong identity for the project area
- Allow for development flexibility to meet market demands

The Specific Plan develops a land use and development framework that could ultimately support 3,574 new residential units and 4,602,660 new square feet of commercial and employment space. This chapter will provide a detailed summary of that vision, and describe specific goals and policies to help guide this Specific Plan in achieving that vision.

#### VISION STATEMENT

This is a vision for how the Specific Plan area will look 20 years from now as future development decisions and public improvements are guided by the Specific Plan.

The West Carson TOD area is the heart of the unincorporated area known as West Carson. Harbor UCLA Medical Center and LA BioMed are the employment and health care hubs for the area, with the new campus expansion and improvements being well integrated with the adjacent community. The Specific Plan area is safe, attractive, and economically thriving. The area has a unique blend of commercial uses that serve the well-established neighborhoods of West Carson, as well as the employees of the area. Street improvements have made it easier and safer to access transit stations, employment, shopping areas, and schools. transit service and facilities in the area have increased ridership, and reduced commuting by car. New high quality housing and mixeduse development has replaced aging and obsolete buildings along Carson Street and Vermont, adding new life and activity along these key corridors. This new housing supports local businesses, provides a range of multi-family housing types, increases property

values, and helps to meet the demand for housing in the community. Public open space in the form of pocket parks and a multi-purpose path has been developed within the Specific Plan area, helping to address the need for green spaces and outdoor recreation areas. Long-time residents and high levels of home ownership continue to be a hallmark of this community.

#### **OVERALL GOALS & POLICIES**

The overarching goals and policies for the Specific Plan are intended to provide structure to the plan, and will be used to evaluate future development proposals.

The following goals and policies were developed based on input from the community members, stakeholders, County Task Force, and County staff:

**Goal 1:** Create a distinct identity in the West Carson community.

- »» Policy 1.1. Promote a strong and authentic sense of place through community collaboration, compact and walkable building design, a range of housing choices and employment, and enhancement of open space opportunities.
- »» Policy 1.2. Activate the public realm through the addition of appropriately scaled mixed-use development and attractive streetscape.
- »» Policy 1.3. Locate defining gateway features at focal entry points.
- »» Policy 1.4. Address the community's park needs and deficiencies by constructing pocket parks on underutilized parcels, roadway segments, and other spaces that may be repurposed for recreational use.
- »» Policy 1.5. Preserve the character of residential neighborhoods.
- »» Policy 1.6. Require proposed development to contribute to a pedestrian-friendly walking environment and neighborhood character.
- »» Policy 1.7. Design buildings with entrances and windows oriented to the street to emphasize a community, pedestrian atmosphere. Where possible, on-site parking should not be located in front of a building.



- »» Policy 1.8. Activate school campuses through programming, such as farmer's markets, sports classes, etc.
- »» Policy 1.9. Incorporate new development that increases density along corridors and in proximity to transit while respecting the character of surrounding neighborhoods
- »» Policy 1.10. The expansion and renovation of the Harbor-UCLA Medical campus should integrate into and support the activity of the surrounding community.

## **Goal 2:** Improve connections within the community and increase access to transit.

- »» Policy 2.1. Implement complete streets design that contributes to a multi-modal transportation system in collaboration with Caltrans, Metro, and the City of Carson.
- »» Policy 2.2. Implement streetscape features such as street lighting, landscaping, and wayfinding to create safer and attractive bike/pedestrian connections and linkages throughout the community.
- »» Policy 2.3. Improve and prioritize access to local bus stops and the Metro's Silver Line Station in new roadway development and design.
- »» Policy 2.4. Establish a connected pedestrian and bicycle network that links the Metro's Silver Line Station, Harbor-UCLA Medical Center, residential neighborhoods, local schools, and retail corridors.



Example photo illustrating pedestrian scaled mixed-use development, as described in Policy 1.2.



Example photo illustrating a pedestrain friendly plaza with street lighting, landscaping, and wayfinding that creates a safe and attractive connection to transit, as described in Policy 2.2.

- »» Policy 2.5. Collaborate with Harbor-UCLA Medical Center to provide enhanced bike and pedestrian facilities on campus property along Carson Street.
- »» Policy 2.6. Pursue the feasibility of constructing a multipurpose trail along the 208th Street flood control drain.

## **Goal 3:** Ensure the health and safety of residents, visitors, and employees.

- »» Policy 3.1. Engage with the surrounding jurisdictions, including Caltrans, to incorporate better lighting and visibility of pedestrian bridges and other public facilities within the projectarea.
- »» Policy 3.2. Implement traffic calming features along main corridors to improve safety and flow and discourage vehicular travel through residential neighborhoods.
- »» Policy 3.3. Create safer routes to schools and parks through increased signage, lighting, landscaping, and pedestrian connections around schools.
- »» Policy 3.4. Improve visibility and access to the Metro's Silver Line Station and local bus stops through increased lighting, signage, and crosswalks.

WEST CARSON TOD SPECIFIC PLAN [30]



Example photo illustrating signage at a local bus stop as described in Policy 3.4.



Example rendering illustrating a new residential development with ground-floor retail.

- »» Policy 3.5. Incorporate open space, parks, plazas, and/ or recreational facilities as part of new developments to address the community's deficiencies.
- »» Policy 3.6. Address long-term over-sized vehicle parking violations through code revisions to improve the safety and aesthetics of the residential neighborhoods and multi- modal transportation.
- »» Policy 3.7. Work with service providers to support the transient population affiliated with the Harbor-UCLA Center.

#### Goal 4: Ensure economic vitality of the project area.

- Continue active engagement and partnership with the Harbor-UCLA Medical Center.
  - »» Policy 4.1. Take advantage of the nearby Harbor-UCLA Medical Center and provide workforce development and healthcare related employment resources for local residents.
  - »» Policy 4.2. Encourage the expansion and retention of high- performing industry clusters within West Carson, including healthcare, biomed, and biotech.
  - »» Policy 4.3. Leverage new County Biomed Economic Development initiatives to ensure success of private uses on the Harbor-UCLA Medical Center campus and help catalyzenew investments in the Plan Area.
- Encourage employment-generating uses where possible.
  - »» Policy 4.4. Continue to allow employment-generating uses along Vermont Avenue, with the flexibility to incorporate new residential development where feasible.
  - »» Policy 4.5. Incorporate adequate buffering and other land use practices to improve the compatibility between industrial and non-industrial uses.
- Leverage existing strong demand for new residential development.
  - »» Policy 4.6. Support a broader mix of uses and development along both Carson Street and Vermont Avenue.
  - »» Policy 4.7. Preserve existing stock of affordable housing and promote diversification of housing choices for various income groups.

- »» Policy 4.8. Consider development proposals with unique financing that unbundle the cost of parking from the cost of housing.
- Spur a revitalized retail sector along Carson Street.
  - »» Policy 4.9. Activate street frontages to encourage retail activity with aesthetic improvements to commercial development.
  - »» Policy 4.10. Improve access to shopping centers for pedestrians, vehicles, transitusers, and bicyclists.

## **Goal 5:** Encourage a diverse mix of land uses and transit oriented development.

- »» Policy 5.1. Provide a variety of housing choices within a half- mile distance to the Metro's Silver Line Station.
- »» Policy 5.2. Incentivize mixed uses in specific areas to encourage employment-generating uses near the Metro Silver Line Station.
- »» Policy 5.3. Reduce parking standards and incorporate parking garages along major corridors to increase the viability of development.

## **Goal 6:** Improve the quality of life for existing residents with improvements to the public realm.

- »» Policy 6.1. Make the community a more pleasant place to walk and bike.
- »» Policy 6.2. Provide secure bicycle parking adjacent to the Metro Silver Line Station and ensure new development provides bicycle parking.
- »» Policy 6.3. Enhance the public realm with street trees, street furniture, bicycle lanes, improved sidewalks, lighting, and pedestrian paths.
- »» Policy 6.4. Improve underutilized sites—such as parking lots and vacant property—with community gardens, farmers markets, pocket parks.
- »» Policy 6.5. Increase public amenities, such as a community pool, multi-purpose path along the 208th Street drainage channel, recreation center, library, fitness studio, and others.

- »» Policy 6.6. Encourage outdoor dining and seating areas in mixed-use areas.
- »» Policy 6.7. Seek out opportunities to enhance the Caltrans park-and-ride lot, to activate the space so that it is an asset to the community.
- »» Policy 6.8. Increase the supply of different housing types affordable to the community.
- »» Policy 6.9. Streamline and expedite affordable housing developments through the project and environmental review process and coordinate with private and non-profit organizations.
- »» Policy 6.10. Ensure that there is no net loss of affordable housing units in the community.

## **Goal 7:** Maximize the use of sustainable development practices.

- »» Policy 7.1. Encourage resource-efficient building techniques, materials, and other principles of green building design in new construction, renovation, and landscaping.
- »» Policy 7.2. Incorporate "green" building practices into the planning, design, construction, and operation of Countyowned facilities.
- »» Policy 7.3. Promote tree planting in the public and private realm for shade, cooling, and aesthetic benefits.



Example photo illustrating an enhanced public realm along a street, as described in Policy 6.3.

# 03

LAND USE AND DESIGN GUIDELINES

## LAND USE AND URBAN DESIGN FRAMEWORK/REGULATING CODE

#### 3.1 PURPOSE AND SCOPE

This Land Use and Urban Design Framework is intended to achieve a specific pattern of development in accordance with the envisioned future of the West Carson community. The standards in this section regulate the development of buildings, streets, and public spaces with a focus on the physical, built environment and the relationship between the private and public realms. Certain standards may apply onlytospecificplanningareas, and are indicated assuchinthis section.

Development standards established in this Specific Plan are tailored and summarized to each zoning designation based on its location, adjacent streets, and intended use, as shown in Figure 3.1, Land Use Framework Plan. The Regulating Code below includes development standards for each applicable planning area, as follows:

- »» Use regulations, which provide permitted and conditionally permitted uses in the Specific Plan area (see Appendix A. Glossary for use definitions). Those uses not specifically listed in this Specific Plan or Title 22 of the County Code, are subject to a determination by the Director of Regional Planning (Director) as either permitted, permitted subject to a conditional use permit, or prohibited consistent with the intent of the planning area and the Specific Plan. Decisions of the Director are appealable to the Regional Planning Commission (RPC).
- »» Built form standards, which address specific aspects of site development, including building mass and placement adjacent to streets and other buildings.
- »» Building frontage standards, which identify permitted frontage types per applicable street.
- »» Open space standards, which address the required amount of private and public open space for residential and non-residential developments.
- »» Parking standards, which address the placement and number of required vehicle and bicycle parking spaces for residential and non-residential developments.
- »» Landscape standards, which address the placement and type of vegetation, for residential and non-residential developments.

- »» Signage standards, which address placement, type, and design for different signs.
- »» Other design standards, which address other streetscape elements such as lighting, furnishings, public art, outdoor dining, etc.

#### 3.2 LAND USE APPLICABILITY

The provisions of this **Regulating Code** are applicable to all lots in the Specific Plan area and shall supersede the provisions in the County Code. The County shall administer the provisions of this Regulating Code in conjunction with the State of California Government Code and the General Plan and County Code. Where this Regulating Code differs from provisions in the County Code, the provisions herein shall prevail. If the Specific Plan is silent on an issue, the provisions of the County Code shall prevail.

Design standards and guidelines in Section 3.6, Urban Design, of this Specific Plan shall be used in concert with the development standards in the Regulating Code. No construction, modification, addition, placement, or installation of any building or structure shall occur, nor shall any new use commence on any lot, on or after the effective date of this Specific Plan, except in conformity with the provisions of this Specific Plan.

#### 3.3 SPECIAL REQUIREMENTS

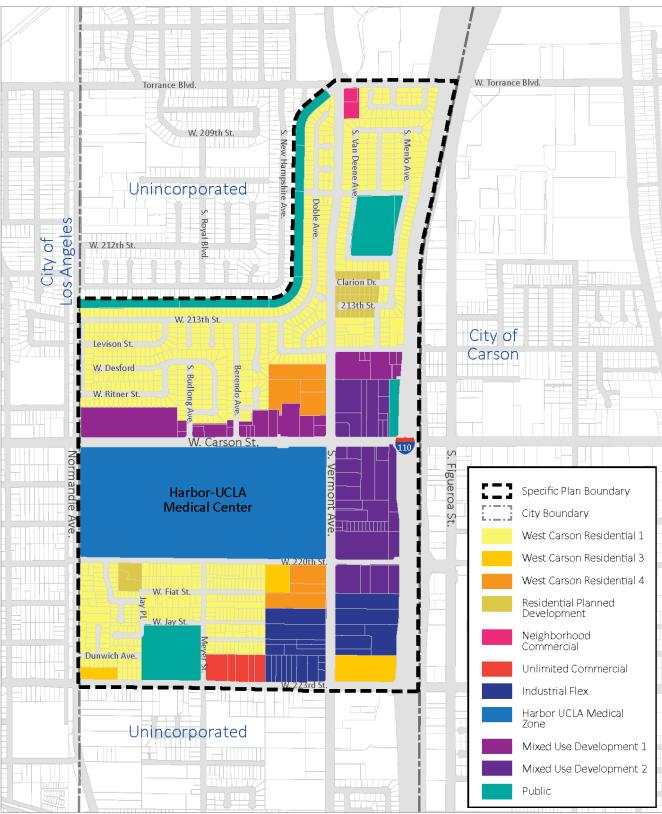
The following requirements shall be required for all zoning designations where applicable.

#### 3.3.1 Housing Element Requirements

California law requires that cities and counties zone land to encourage and facilitate their fair share of housing growth—referred to as the regional housing needs assessment (RHNA). The preparation of this Specific Plan provides the County with the opportunity to create new affordable units to accommodate the needs of the residents.

WEST CARSON TOD SPECIFIC PLAN [ 36 ]

Figure 3.1 Land Use Framework Plan



# 3.3.2 Existing Structures

Reuse of existing structures shall comply with applicable codes, including, but not limited to, Title 26 of the County Code (Building Code), Title 24 of the California Code of Regulations (physical access regulations), and requirements of the Americans with Disabilities Act (ADA).

Prior to issuance of use and occupancy permits, existing buildings, open space areas, and other site improvements shall be aesthetically upgraded through architectural and landscape improvements. Such improvements may include, but are not limited to:

- »» Upgraded façade treatments, including the use of plaster, brick, stone, and/or other approved materials.
- »» Upgraded window types and treatments.
- »» Upgraded entries, including doorways, covered walkways, decorative paving.
- >>> Upgraded roofing materials and roof overhangs.
- »» Updated color scheme for buildings.
- >>> Decorative treatment of all exposed site walls.
- >>> Enhancement of private patios and balconies.
- »» Extensive planting of trees and shrubs throughout the site, including parking areas and common open space areas.
- >>> Improved landscape design of front yards and common areas.
- »» Improved landscape design along building perimeters and entries.
- >>> Improvements to common recreational areas including provision of shelters, lighting, and refurbishing of facilities.
- »» Addition of pedestrian amenities including paths, benches, shade trees, trash receptacles, drinking fountains, lighting, and decorative paving.
- »» Addition of bicycle facilities including bike racks.
- »» Creation of project entryways through signage and landscape design, as applicable.
- »» Creation of signage program for building identification and directional signs.
- »» Upgraded and consistent signage, including project identification, addressing, and directional signs.

WEST CARSON TOD SPECIFIC PLAN [38]

>>> Enhanced lighting scheme for building entrances, common areas, paths, and parking areas.

»» Application of defensible space techniques in landscaping and lighting.

## 3.3.3 Accessory Dwelling Units

An Accessory Dwelling Unit (ADU) is a secondary dwelling unit with complete independent living facilities for one or more persons and generally takes three forms: detached (separate from the primary structure), attached (connected to the primary structure), and repurposed existing space (space such as a master bedroom within the primary residence converted into an independent living unit).

## 3.3.4 Transitional Housing

"Transitional housing," as defined in California Government Code Section 65582(h), is housing configured as rental housing developments, but operated under program requirements that call for the termination of assistance and recirculation of the assisted unit to another eligible program recipient at some predetermined future point in time, which shall be no less than six months from beginning of assistance. Transitional housing shall be considered a residential use of property, and may be subject only to those restrictions that apply to other residential dwellings of the same type (single-family, multi-family) in the same zone.

#### 3.3.5 Alternative Financial Service

"Alternative Financial Service" means a use that charges a percentage fee to provide a loan or cash a check. This term includes, but is not limited to, deferred deposit transaction (payday) lender, check casher, and motor vehicle (auto) title lenders. This term shall not include a check cashing service or any state or federally chartered bank, credit union, mortgage lender, savings and loan association, industrial loan company, or non-profit financial institution. Alternative Financial Services are prohibited within the Specific Plan area.

Table 3.1 Land Use Summary

			ESTIMATED BUILDOUT	
ZONING DESCRIPTION	ACRES	PERCENT	RESIDENTIAL	NON- RESIDENTIAL
RESIDENTIAL				
West Carson Residential 1	118	37.0%	851 units	-
West Carson Residential 3	7	2.2%	171 units	-
West Carson Residential 4	12	3.8%	484 units	-
Residential Planned Development	5	1.7%	88 units	-
NON-RESIDENTIAL				
Neighborhood Commercial	1	0.4%	-	14,787 sq. ft.
Unlimited Commercial	4	1.3%	30 units	50,620 sq. ft.
Industrial Flex	22	6.8%	486 units	1,133,779 sq. ft.
Harbor UCLA Medical	71	22.4%	100 units	1,941,339 sq. ft.
Mixed Use Development 1	20	6.2%	143 units	483,460 sq. ft.
Mixed Use Development 2	31	9.8%	1,223 units	978,675 sq. ft
Public	27	8.5%	-	-
TOTAL	319	100%	3,574*	4,602,660 sq. ft.
* The total may not equal the sum of the components due to rounding.				

WEST CARSON TOD SPECIFIC PLAN [40]

## 3.4 REGULATING CODE

# 3.4.1 West Carson Residential 1 Zone (R-1)

## 3.4.1.1 Purpose and Intent

The West Carson Residential 1 (R-1) Zone is intended to preserve the scale and form of the area's existing single-family residential neighborhoods. The R-1 Zone provides primarily for single-family detached homes, up to nine dwelling units per acre.

## Development Potential Summary

»» Total Developable Area: 118 acres

»» Residential: Max. 851 units

## 3.4.1.2 Use Regulations

The land use regulations define permitted, conditionally permitted, and prohibited uses in R-1 Zone, as shown in Table 3.2, Use Regulations: R-1 Zone. Use regulations shall remain consistent with Chapter 22.18, R-1 Single-Family Residence Zone, unless otherwise specified in this section.

Accessory uses and structures are permitted when customarily associated with, and subordinate to, a permitted use on the same site, and would include:

- >>> Carport
- »» Accessory dwelling units
- »» Home occupation subject to provisions of Chapter 22.18
- »» Patio cover/trellis
- >>> Swimming pool, spa, and jacuzzi

Torrance Blvd. W. Torrance Blvd. W. 209th St. S. Menlo Ave. Van Deene Ave Unincorporated Los Angeles City of W. 212th St. Clarion Dr. 213th St. W. 213th St. City of Levison St. Carson W. Desford W. Ritner St. W. Carson St. 110 S. Figueroa S. Vermont Ave Harbor-UCLA **Medical Center** W. 220th St. W. Fiat St. W. Jay St. Dunwich Ave. Unincorporated Specific Plan Boundary City Boundary West Carson Residential 1

Figure 3.2 Proposed Zoning: West Carson Residential 1 Areas

WEST CARSON TOD SPECIFIC PLAN [42]

Table 3.2 Use Regulations: R-1 Zone

USE	
RESIDENTIAL	
Single-family dwelling units, attached/detached; residential planned unit developments.	Permitted
Multi-family dwelling unit (including apartment houses)	Prohibited
PUBLIC/INSTITUTIONAL	
School	Conditional
Parks and playgrounds with appurtenant facilities customarily found in conjunction therewith	Permitted
COMMERCIAL	
Juvenile halls	Prohibited

## 3.4.1.3 Development Standards

Standards for the R-1 Zone shall remain consistent with Chapter 22.18 (R-1 Single Family Residential Zone) in Title 22 of the County Code unless otherwise specified in this section and Section 3.6, Urban Design Standards, below. The following development standards regulate new site and building development by establishing standards for intensity, building height, open space, and other elements. They have been developed to accommodate the single-family residential uses anticipated. They are intended to preserve established single-family neighborhoods, improve connectivity, and provide screening and landscape design along roadways.

Table 3.3 Site Configuration Regulations: R-1Zone

ТҮРЕ	MINIMUM	MAXIMUM
DENSITY		
Single-family	1 du/ac	9 du/ac
BUILDING SETBACK		
Front Setback	15 ft.	None
Side Setback	5 ft. <sup>1</sup>	None
Rear Setback	10 ft.	None
BUILDING HEIGHT		
Floors	None	2 stories
Building Height	None	35 ft. <sup>2</sup>

<sup>1.</sup> Where a lot or parcel of land is less than 50 feet in width, such lot or parcel of land may have interior side yards equal to 10 percent of the average width, but in no event less than three feet in width.

2. Building height shall excludechimneys and rooftop antennas.

#### a. Landscaping

- Drought-tolerant landscaping requirements shall be consistent with Section 4.106.5 of Title 31 (Green Building Standards) of the County Code.
- Front Yard Landscaping
  - »» With the exception of the required paved driveway and walkway, all areas within the street-fronting yard shall be landscaped and maintained.
- Wherever possible, existing trees shall be maintained.
- Fences
  - »» If perimeter fencing is required for security reasons, a Ministerial Site Plan Review (MSRP) application shall be required.

The Director may approve wrought-iron style fences up to five feet high that do not obscure views.

- »» Barbed wire and chain-link fencing are prohibited.
- Utility and mechanical equipment
  - »» All utility and mechanical equipment shall be placed in locations that are not exposed to view from the street or shall be screened from view. Satellite dishes shall be located away from public view.
  - »» Screening elements shall be an integral part of the building's design.

## 3.4.2. West Carson Residential 3 Zone (R-3)

## 3.4.2.1 Purpose and Intent

The West Carson Residential 3 (R-3) Zone is intended to provide opportunities for medium density developments containing multiple units, such as townhomes and stacked flats up to 30 dwelling units per acre. The development standards for this designation promote a variety of attached products types, including courtyard housing, row homes, garden apartments, and podium developments to provide a variety of housing options to serve the needs of the West Carson community.

## a. Development Potential Summary

»» Total Developable Area: 7 acres

»» Residential: Max. 171 units

## 3.4.2.2 Use Regulations

The land use regulations define permitted uses within the R-3 Zone as shown in Table 3.5, Use Regulations: R-3. Use regulations shall remain consistent with Chapter 22.18, R-3 Limited Density Residence Zone, unless otherwise specified in this section.

Accessory uses and structures are permitted when customarily associated with, and subordinate to, a permitted use on the same site.

Figure 3.3 Proposed Zoning: West Carson Residential 3 Areas

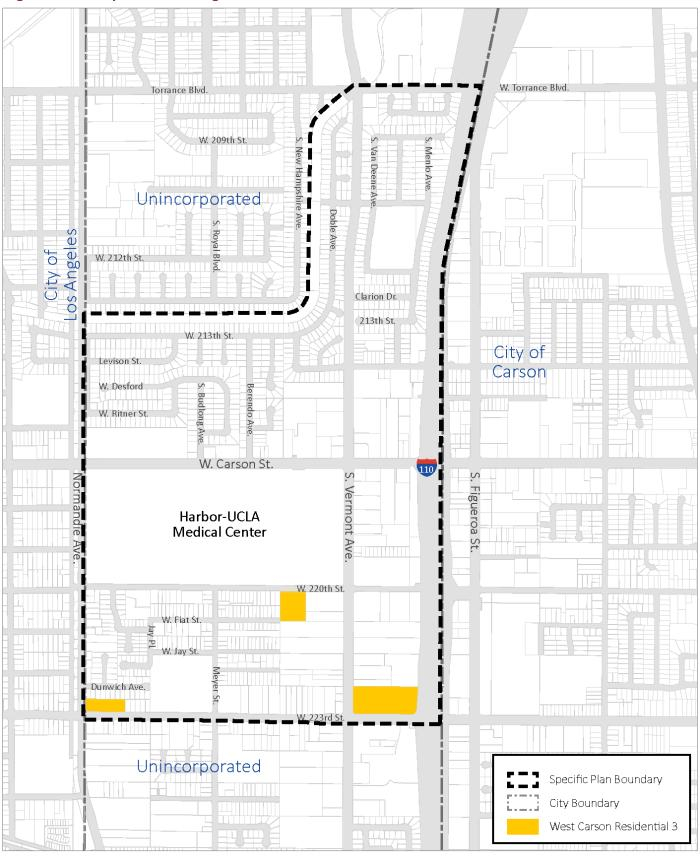


Table 3.4 Use Regulations: R-3 Zone

USE	
RESIDENTIAL	
Single-family dwelling units, attached/detached; residential planned unit developments.	Permitted
Multi-family dwelling units (including apartment houses)	Permitted
PUBLIC/INSTITUTIONAL	
School	Conditional
Churches, temples, and other places of worship	Conditional
Childcare Center	Conditional
Parks, playgrounds with appurtenant facilities customarily found in conjunction therewith	Permitted
SERVICE COMMERCIAL	
Hospital (including convalescent home, nursing home, and maternity home)	Conditional
Golf courses	Prohibited
Juvenile halls	Prohibited

### 3.4.2.3 Development Standards

Standards for the R-3 Zone shall remain consistent with Chapter 22.18, R-3 Limited Density Multiple Residence Zone, unless otherwise specified in this section and Section 3.6, Urban Design Standards, below. The following development standards regulate new site and building development by establishing standards for intensity, building height, open space, and other elements. They have been developed to accommodate the single- and multi-family residential uses anticipated. They are intended to buffer established single-family neighborhoods from non-residential uses, improve connectivity, and provide screening and landscape design along roadways.

Table 3.5 Site Configuration Regulations: R-3 Zone

ТҮРЕ	MINIMUM	MAXIMUM
DENSITY		
Multi-family	18 du/ac	30 du/ac
BUILDING SETBACK		
Front Setback	10 ft.	None
Side Setback	5 ft.	None
Rear Setback	10 ft.	None
BUILDING HEIGHT		
Floors	None	3 stories
Building Height	None	40 ft <sup>1</sup>

<sup>1.</sup> Building height shall exclude chimneys and rooftop antennas.

#### a. Landscaping

- Drought-tolerant landscaping requirements shall be consistent with Section 4.106.5 in Title 31 (Green Building Standards) of the County Code.
- Required Open Space: 200 square feet per dwelling unit for multifamily developments for common recreational-leisure areas, private areas, or a combination of both as follows:
  - »» Minimum dimension for private areas is seven-feet.
  - >>> Minimum dimension for common areas is 20-feet.
  - »» Side and rear yards may be included in the calculation of open space, but not required front yard setback area.
  - »» Open space areas shall have no parking, driveway, or right- ofway encroachments.
  - »» All common areas shall be improved as either active or passive facilities, with landscaping or hardscape elements designed to serve the residents of the project. All common areas shall be developed and professionally maintained in accordance with approved landscape and irrigation plans.
  - >>> Pedestrian walkways within a project shall be a minimum of four feet in width.
  - »» Private useable open space shall be contiguous to the residential units served and screened for privacy.
  - >>> Courtyard internal to a project, or enclosed on at least three sides, shall have a minimum width of 40-feet.

## Front Yard Landscaping

- »» With the exception of the required paved driveway and walkway, all areas within the street-fronting yard shall be landscaped and maintained.
- >>> Where possible, existing trees shall be maintained.

#### Fences

- »» If perimeter fencing is required for security reasons, a MSPR application shall be required. The Director may approve wrought-iron style fences up to five-feet high that do not obscure views.
- »» Barbed wire and chain-link fencing are prohibited.

### Utility and Mechanical Equipment

- »» All utility and mechanical equipment shall be placed in locations that are not exposed to view from the street or shall be screened from view. Satellite dishes shall be located away from public view.
- »» Screening elements shall be an integral part of the building's design.

## b. Circulation and Parking

- Bicycle and pedestrian circulation facilities shall provide connections to surrounding uses in the plan area and to regional bicycle facilities where applicable.
- On-site parking shall not occupy more than 30 percent of any street frontage.
- Parking shall not be located in any required front or side yard area
- Carports shall be architecturally compatible with the design of the main structures in the project.
- Parking structures shall be architecturally integrated with the project design and shall be screened from view at street level by architectural detailing, façade treatment, artwork, landscaping, or similar visual features to enhance the street façade.
- Use of asphalt for paving driveways and walkways is prohibited.

# 3.4.3 West Carson Residential 4 (R-4)

## 3.4.3.1 Purpose and Intent

The West Carson Residential 4 (R-4) Zone is established to provide opportunities for development of high density multiple units, as either apartments or condominiums, up to 50 dwelling units per acre. The intent is to promote desirable high density projects close to transit and other services. The development standards for this designation promote a variety of product types given the range of lot sizes and configurations. This designation is also intended to encourage the development of affordable and workforce housing to serve the needs of the West Carson community, and especially associated with Harbor- UCLA Medical Center.

## a. Development Potential Summary

»» Total Developable Area: 12 acres

»» Residential: Max. 484 units

## 3.4.3.2 Use Regulations

The land use regulations that define permitted, conditionally permitted, and prohibited uses within R-4 Medium Density Multiple Residence Zone are consistent with Chapter 22.18 except as noted in Table 3.6, Use Regulations: R-4 Zone, or as noted below under Accessory Uses.

Accessory uses and structures are permitted when customarily associated with, and subordinate to, a permitted use on the same site, and would include:

- >>> Administrative office
- »» Caretaker's quarter
- »» Assembly/multi-purpose building
- »» Maintenance/storage facility and structure
- »» Patio cover/trellis
- »» Swimming pool, spa, and Jacuzzi
- >>> Tennis court, basketball courts, and other multi-purpose courts, recreation and community buildings.

Figure 3.4 Proposed Zoning: West Carson Residential 4 Areas

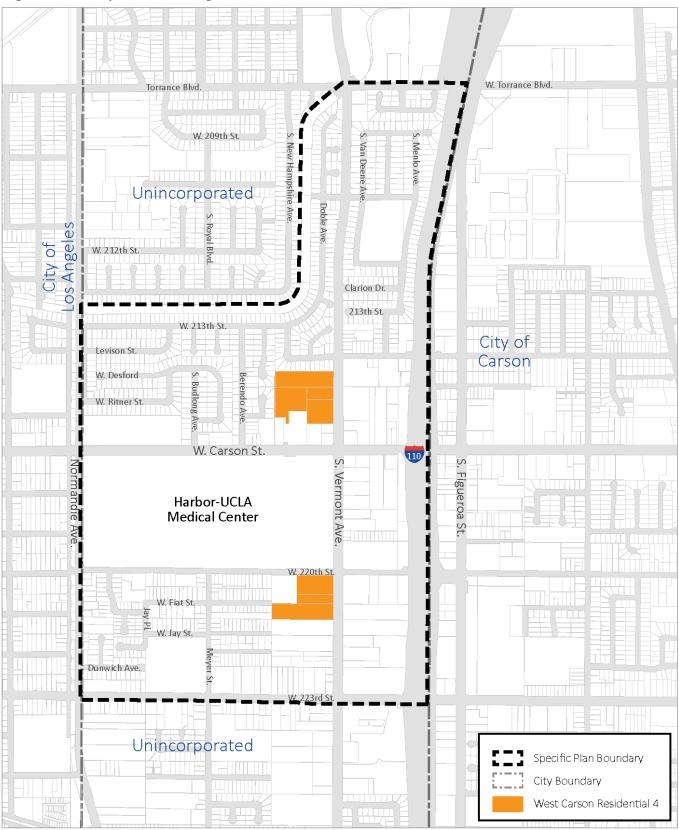


Figure 3.5 Streets with Frontage Requirements



Table 3.6 Use Regulations: R-4Zone

USE		
RESIDENTIAL		
Multi-family dwelling units (including apartment houses)	Permitted	
PUBLIC/INSTITUTIONAL		
Churches, temples and other places of worship	Conditional	
School	Conditional	
Parks, playgrounds with appurtenant facilities customarily found in conjunction therewith	Permitted	
SERVICE COMMERCIAL		
Hospital (including convalescent home, nursing home, and maternity home.)	Conditional	
Golf courses	Prohibited	
Hotel	Prohibited	

### 3.4.3.3 Development Standards

Standards for the R-4 Zone shall remain consistent with Chapter 22.18, R-4 Medium Density Multiple Residence Zone, unless otherwise specified in this section and Section 3.6, Urban Design Standards, below. The following development standards regulate new site and building development by establishing standards for intensity, building height, open space, and other elements. They have been developed to accommodate the multi-family residential uses anticipated.

Table 3.7 Site Configuration Regulations: R-4Zone

ТҮРЕ	MINIMUM	MAXIMUM
DENSITY		
Multi-family	30 du/ac	50 du/ac
BUILDING SETB	ACK	
Front Setback	10 ft.	None
BUILDING HE	IGHT	
Floors	None	4 stories
Building Height	None	50 ft <sup>1</sup>

<sup>1.</sup> Building height shall exclude chimneys and rooftop antennas.

## a. Frontages

All new development within the R-4 Zone adjacent to a street with frontage requirements, as shown in Figure 3.5, Streets with Frontage Requirements, shall have a primary building façade and entry from the identified street and shall adhere to the following building frontage requirements. These frontages dictate the relationship between the street (back of right-of-way) and the façade of the ground floor of the building (see Section 3.6.2, Building Design, for building frontage design standards and guidelines).

- Building orientation shall be determined by the location of the primary entrance, which shall indicate the front of the building.
- Where not a designated frontage, all building sides abutting major public rights-of-way shall require architectural treatment.

- Pedestrian access to public right-of-way is required either through common corridors or courtyards from buildings adjacent to the road.
- Open fencing is allowed, but a solid wall higher than threefeet is not allowed.

Table 3.8 Frontage Categories: R-4Zone

TYPE	VERMONT AVENUE
Shopfront	Permitted
Forecourt	Permitted
Gallery	Permitted
Arcade	Permitted
Terrace	Permitted
Stoop	Permitted

See Section 3.6.2, Building Design, for building frontage design standards and guidelines.

## b. Built Form &Landscaping

- Residential development shall provide adequate private or common laundry facilities reserved for the exclusive use of the residents residing in the development.
- Use of asphalt for paving driveways and walkways is prohibited.
- Required Open Space: 200 square feet per dwelling unit for multi-family developments for common recreational-leisure areas, private areas, or a combination of both as follows:
  - »» Minimum dimension for private areas is seven-feet.
  - »» Minimum dimension for common areas is 20-feet.
  - »» Side and rear yards may be included in the calculation of open space, but not the required front yard setback area.
  - »» Open space areas shall have no parking, driveway, or rightof-way encroachments.
  - »» All common space areas shall be improved as either active or passive facilities, with landscaping or hardscape elements designed to serve the residents of the project, and should have strong connections to building entries and pedestrian paseos.

- »» All common areas shall be developed and professionally maintained in accordance with approvedlandscape and irrigation plans.
- >>> Pedestrian walkways within a project shall be a minimum or four-feet in width.
- »» Private useable open space shall be contiguous to the residential units served and screened for privacy.
- »» Courtyard internal to a project, or enclosed on at least three sides, shall have a minimum width of 40-feet.

#### Site Landscaping

- »» A minimum of 20 percent of the project site shall be landscaped or hardscaped with open, useable outdoor space.
- »» With the exception of the required paved driveway and walkway, all areas within the street-fronting setback area shall be landscaped and maintained.
- >>> Where possible, existing trees shall be maintained.
- »» Post-construction landscape designs shall comply with all Green Building Landscape Design standards per Section 4.106.5 in Title 31 (Green Building Standards) of the County Code. Specifically:
  - O» Turf areas shall not exceed 25 percent of the total landscaped area.
  - Non-invasive drought-tolerant plant and tree species appropriate for the climate zone region shall be utilized in at least 75 percent of the total landscaped area.
  - O» Hydrozoning irrigation techniques shall be incorporated into the landscape design.

#### Fences

»» If perimeter fencing is required for security reasons, a MSPR application shall be required. The Director may approve wrought-iron style fences up to five feet high that do not obscure views.

- »» Barbed wire and chain-link fencing are prohibited.
- Utility and Mechanical Equipment
  - »» All utility and mechanical equipment shall be placed in locations that are not exposed to view from the street or shall be screened from view. Satellite dishes shall be located away from public view.
  - »» Screening elements shall be an integral part of the building's design.

#### c. Circulation and Parking

- Bicycle and pedestrian circulation facilities shall provide connections to surrounding uses and to the plan area networks.
- On-site parking shall not occupy more than 30 percent of the total frontage on any linear front or side street.
- Parking shall not be located in the street-fronting yard area.
- Carports shall be architecturally compatible with the design of the main structures in the project.
- Parking structures shall be architecturally integrated with the project design and shall be screened from view at street level by architectural detailing, façade treatment, artwork, landscaping, or similar visual features to enhance the street façade.

# 3.4.4. Residential Planned Development

#### 3.4.4.1 Purpose and Intent

The Residential Planned Development Zone is established, consistent with Section 22.18, Residential Planned Development (RPD) in Title 22, to promote residential amenities beyond those expected under conventional single-family development, to achieve greater flexibility in design, to encourage well-planned neighborhoods through creative and imaginative planning as a unit, and to provide for appropriate use of land that is sufficiently unique in its physical characteristics or other circumstances to warrant special methods of development.

### a. Development Potential Summary

>>> Total Developable Area: 5 acres

»» Residential: 88 dwelling units

# 3.4.4.2 Use Regulations

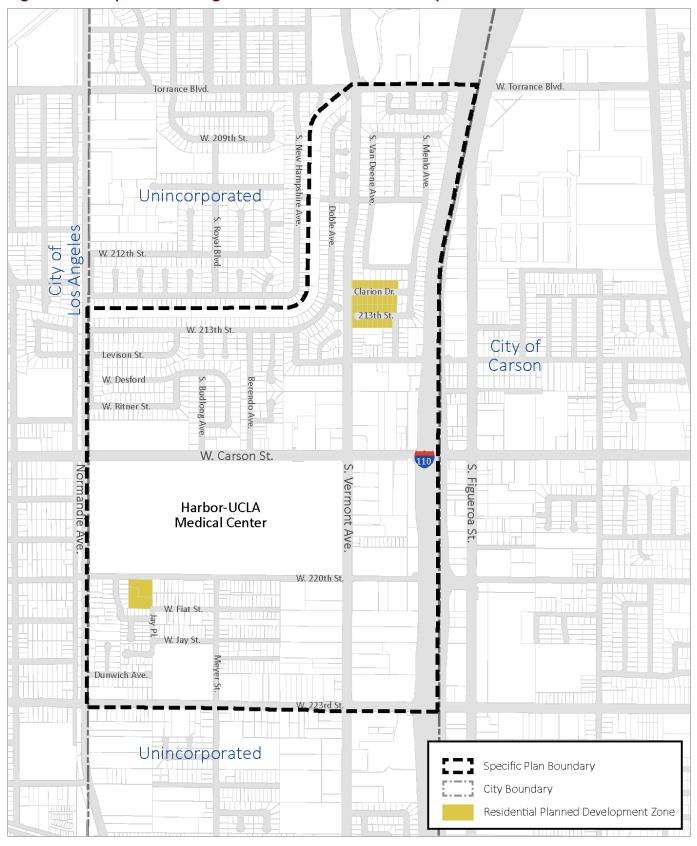
The land use regulations that define permitted, conditionally permitted, and prohibited uses within RPD Zone shall remain consistent with Chapter 22.18 in Title 22.

Accessory uses and structures are permitted when customarily associated with, and subordinate to, a permitted use on the same site.

### 3.4.4.3 Development Standards

Standards for the RPD Zone shall remain consistent with Chapter 22.18 (RPD Zone) in Title 22 of the County Code.

Figure 3.6 Proposed Zoning: Residential Planned Development Areas



## 3.4.5 Neighborhood Commercial (NC)

## 3.4.5.1 Purpose and Intent

The Neighborhood Commercial Zone (NC Zone) is established to serve the local retail and service needs of the residents in West Carson. This zone is suited for the two- to five-acre shopping center, often anchored by a grocery store, with ancillary goods, services, and restaurants that serve the daily needs of nearby residents. The intent is to maintain and promote the continuation of the neighborhood-service commercial center along the northern edge of the Study Area at Vermont Avenue. The NC Zone allows for the development of a range of neighborhood-serving retail and service uses.

## a. Development Potential Summary

»» Total Developable Area: 1 acre

»» Non-residential: 14,787 sq. ft.

### 3.4.5.2 Use Regulations: NC Zone

The land use regulations define permitted, conditionally permitted, and prohibited uses within the NC Zone, as shown in Table 3.9, Use Regulations: NC Zone. Use regulations for the NC Zone shall remain consistent with Chapter 22.18, C-2 Neighborhood Business, unless otherwise specified in this section.

Accessory uses are permitted within a detached subordinate building or structure, the use of which is customarily identical to that of the main building or the main use of the land, and which is located in the same or a less restrictive zone on the same lot or parcel of land with the main building or use. A MSPR application shall be required for any proposed accessory uses. The Director may approve accessory uses that are consistent with the use regulations and development standards of the NC Zone.

W. Torrance Blvd. Torrance Blvd W. 209th St. Unincorporated Los Angeles W. 212th St. Clarion Dr. 213th St. W. 213th St. City of Levison St. Carson W. Desford W. Ritner St. W. Carson St. 110 S. Figueroa St. Harbor-UCLA **Medical Center** W. 220th St. W. Fiat St. Dunwich Ave. Unincorporated Specific Plan Boundary City Boundary Neighborhood Commercial

Figure 3.7 Proposed Zoning: Neighborhood Commercial Areas

Table 3.9 Use Regulations: NC Zone

USE		
RESIDENTIAL		
Single-family dwelling units, attached/detached; residential planned unit developments.	Prohibited	
Mixed use developments (commercial/residential)	Conditional	
Multi-family dwelling units (including apartment houses)	Conditional	
PUBLIC/INSTITUTIONAL		
Schools	Conditional	
Fire station	Conditional	
SERVICE COMMERCIAL		
Acute care/rehabilitation uses	Conditional	
Alternative Financial Service	Prohibited	
Automobile service station	Conditional	
Automobile battery and repair shops, painting/auto body, muffler, washing, or sales.	Prohibited	
Amusement rides and devices	Prohibited	
Bulk recycling vending	Prohibited	
Car wash	Prohibited	
Drive-through establishments and drive- through lanes	Prohibited	
Smoking-oriented, tobacco, pipe, and vape shops	Prohibited	
Pawn shops	Prohibited	
Union halls	Prohibited	

#### 3.4.5.3 Development Standards

Standards for the NC Zone shall remain consistent with Chapter 22.20 (C-2 Neighborhood Business Zone) in Title 22 of the County Code unless otherwise specified in this section and Section 3.6, Urban Design Standards, below. The following development standards regulate new site and building development by establishing standards for intensity, building height, open space, and other elements. They have been developed to accommodate the neighborhood-serving retail and service uses anticipated. They are intended to maintain and promote the continuation of the neighborhood-service commercial center along the northern edge of the study area at Vermont Ave.

Table 3.10 Site Configuration Regulations: NC Zone

ТҮРЕ	MINIMUM	MAXIMUM
FLOOR AREA RATIO (FAR)		
	None	.35
BUILDING SETBACK		
Carson Street	10 ft.	None
Torrance Boulevard	10 ft.	None
Interior Yard (Side or Rear)	0 ft.	None
Interior Yard Adjacent to Residential (Side or Rear)	15 ft.	None
BUILDING HEIGHT		
Building Height	None	45 ft. <sup>1</sup>

<sup>1.</sup> Building height shall exclude chimneys and rooftop antennas.

### a. Landscaping

- Site Landscaping
  - »» A minimum of 20 percent of the lot shall be landscaped with trees, shrubs, ground cover, flowering perennials and biennials, and shall be continuously maintained in good condition. Parking lot landscaping does not count toward this requirement. Pedestrian walkways, plazas, and outdoor dining areas may be developed in the landscape area.

Setback areas may be included in this requirement.

»» Chapter 22.126 establishes site tree requirements, including those for surface parking lots.

- Sites with multiple buildings shall be clustered to the extent possible with shared outdoor spaces and with direct pedestrian access between uses, from parking areas, and from the street.
- Buildings shall be oriented to the street.

### b. Circulation & Parking

 Bicycle and pedestrian circulation facilities shall provide connections to surrounding uses and to the plan area networks.

## 3.4.6 Unlimited Commercial (UC)

## 3.4.6.1 Purpose and Intent

The Unlimited Commercial Zone (UC Zone) is established to meet the commerce and service needs of the resident and business community of West Carson, while ensuring compatibility with adjacent land uses. Given proximity to the elementary school and single-family neighborhoods, multifamily residential is also allowed in a stand-alone or mixed-use configuration up to 30 dwelling units per acre. The intent is to encourage a range of retail, personal, and professional services, as well as multi-family residential in a well-designed, walkable environment.

## a. Development Potential Summary

»» Total Developable Area: 4 acres

»» Non-residential: 50,620 square feet

»» Residential: 30 units

#### 3.4.6.2 Use Regulations: UC Zone

The land use regulations define permitted, conditionally permitted, and prohibited uses within the UC Zone, as shown in Table 3.11, Use Regulations: UC Zone. Use regulations for the Unlimited Commercial Zone shall remain consistent with Chapter 22.20, Part 4 (C-3 General Commercial Zone) in Title 22 of the County Code unless otherwise specified in this section.

Accessory uses and structure are permitted when customarily associated with, and subordinate to, a permitted use on the same site.

Table 3.11 Use Regulations: UC Zone

USE		
RESIDENTIAL		
Single-family dwelling units, attached/detached; residential planned unit developments.	Prohibited	
Mixed use developments (commercial/residential)	Permitted	
Multi-family dwelling units (including apartment houses)	Permitted	
PUBLIC/INSTITUTIONAL		
Schools	Permitted	
Preschool or childcare facility	Conditional	

Figure 3.8 Proposed Zoning: Unlimited Commercial Areas

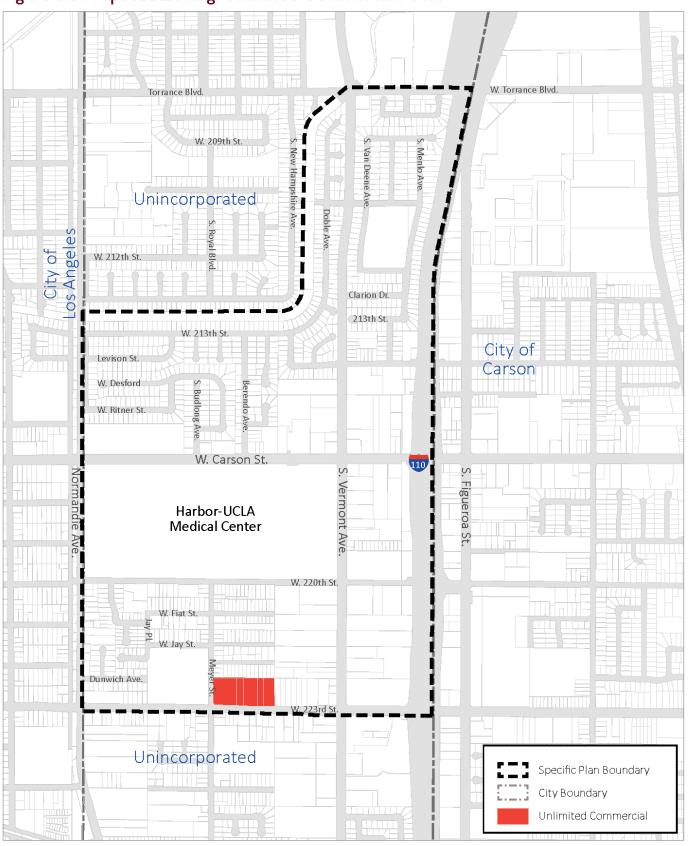


Table 3.11 Use Regulations: UC Zone

USE	
COMMERCIAL SALES	
Auction houses	Prohibited
Boat and other marine sales	Prohibited
Mobilehome sales	Prohibited
Recreational vehicle sales	Prohibited
Trailer sales, box, and utility	Prohibited
SERVICE COMMERCIAL	
Automobile related uses including repair, battery, painting/auto body, muffler, service, washing, sales, or rental.	Prohibited
Alternative Financial Service	Prohibited
Recreational vehicle/Truck rentals	Prohibited
Pawn Shops	Prohibited

#### 3.4.6.3 Development Standards

Standards for the UC Zone shall remain consistent with Chapter 22.20, C-3 General Commercial Zone, unless otherwise specified in this section and Section 3.6, Urban Design Standards, below. The following development standards regulate new site and building development by establishing standards for intensity, building height, open space, and other elements. They have been developed to accommodate the retail, personal and professional services, and multi-family residential uses anticipated.

# a. Built Form &Landscaping

- Drought-tolerant landscaping requirements shall be consistent with Section 4.106.5 in Title 31 (Green Building Standards) of the County Code.
- When sharing an interior property line with an existing singlefamily zone, the following requirements shall apply:
  - »» Windows, balconies, or similar openings shall be oriented to minimize any direct line-of-sight into adjacent units or onto private patios or backyards adjoining the property line.
  - >>> The third floor shall be stepped back by a minimum of 10-feet.

WEST CARSON TOD SPECIFIC PLAN [68]

Table 3.12 Site Configuration Regulations: UC Zone

ТҮРЕ	MINIMUM	MAXIMUM
DENSITY		
Multi-family	None	30 du/ac
FLOOR AREA RATIO (FAR)		
All Buildings	None	0.5
BUILDING SETBACK		
West 223rd Street	10 ft.	25 ft¹
Meyler Street	10 ft.	25 ft
Interior Yard (Side or Rear)	0 ft.	None
Interior Yard Adjacent to Residential (Side or Rear)	15 ft.	None
BUILDING HEIGHT		
Floors		3 stories <sup>2</sup>
Building Height	None	40 ft <sup>3,4</sup>

- 1. For 60% of the property frontage.
- 2. Building height shall exclude chimneys, rooftop antennas, and rooftop recreational spaces.
- 3. Excluding signs which are permitted by Part 10 of Chapter 22.114, chimneys and rooftop antennas.
- 4. Minimum floor-to-ceiling height of the ground floor for a retail use in a mixed- use development shall be 15 feet.
  - New development fronting 223rd Street shall not exceed 40-feet and three stories in height. In addition, new development, including setbacks and stepbacks, will be a maximum of 50 feet in depth from the property line along the street.
  - Site Landscaping:
    - »» A minimum of 20 percent of the lot shall be landscaped with trees, shrubs, ground cover, flowering perennials and biennials, and shall be continuously maintained in good condition.
      - » Parking lot landscaping does not count toward this requirement.

- » Pedestrian walkways, plazas, and outdoor dining areas may be developed in the landscape area.
- o » Setback areas may be included this requirement.
- »» Tree planting and maintenance requirements shall be consistent with Chapter 22.126, Tree Requirements, except as follows:
  - A minimum of three trees shall be planted for every 10,000 square feet of developed lot area regardless of number of parking spaces.
  - Wherever possible, existing trees shall be maintained.
- »» With the exception of the required paved driveway and walkway, all areas within the street-fronting setback area shall be landscaped and maintained.
- Required Open Space: 200 square feet per dwelling unit for multi-family developments for common recreational-leisure areas, private areas, or a combination of both.
  - >>> Minimum dimension for private areas is seven-feet.
  - >>> Minimum dimension for common areas is 20-feet.
  - »» Side and rear yards may be included in the calculation of open space, but not the required front yard setback area.
  - »» Open space areas shall have no parking, driveway, or right- of-way encroachments.
  - »» All common space areas shall be improved as either active or passive facilities, with landscaping or hardscape elements designed to serve the residents of the project and should have strong connections to building entries and pedestrian paseos.

### b. Circulation & Parking

 Bicycle and pedestrian circulation facilities shall provide connections to surrounding uses and to the plan area networks. WEST CARSON TOD SPECIFIC PLAN [70]

## 3.4.7 Industrial Flex (IF)

## 3.4.7.1 Purpose and Intent

The Industrial Flex District is intended to allow opportunities for non-industrial uses, including commercial, office, and multifamily residential uses, where appropriate, to occur within the light industrial areas south of 220th Street. The Industrial Flex District recognizes the transition that is occurring in the West Carson area from traditional, small-scale light industrial uses. to a broader range of uses to serve the community, including service commercial uses, professional and medical office, and multi-family residential. Over time, the Industrial Flex District will provide a more compatible transition to the existing singlefamily and multi-family residential areas. Residential uses are intended to provide for housing options and affordability, particularly workforce housing and dwelling units in proximity to both employment uses and transit. The development standards for this designation include conditions for allowing multi-family residential, including minimum project size and adjacency requirements to address potential compatibility concerns.

## a. Development Potential Summary

»» Total Developable Area: 22 acres

»» Non-Residential: 1.133.779 sq. ft.

»» Residential: Max. 486 units

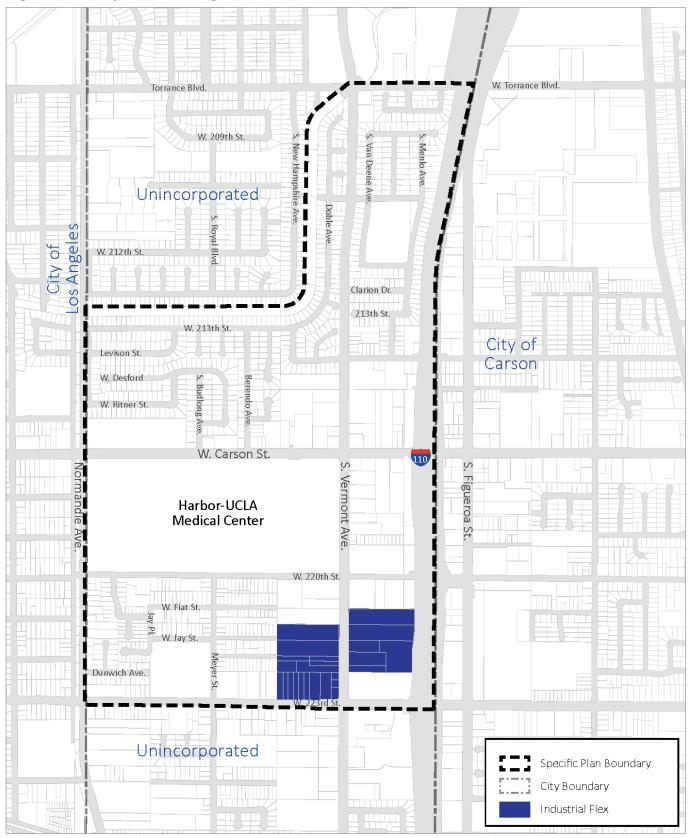
### 3.4.7.2 Use Regulations: IF Zone

The land use regulations define permitted, conditionally permitted, and prohibited uses in the Industrial Flex zone, as shown in Table 3.13, Regulations (IF). Standards for the Industrial Flex Zone shall remain consistent with Chapter 22.22 (M-1 Light Manufacturing Zone) in Title 22 of the County Code unless otherwise specified in this section.

Accessory uses and structures are permitted when customarily associated with, and subordinate to, a permitted use on the same site, and would include:

- »» Administrative office
- »» Assembly/multi-purpose building
- »» Caretaker's quarter
- »» Enclosed, screened, outdoor storage
- »» Maintenance/storage facility and structure
- »» Patio cover/trellis

Figure 3.9 Proposed Zoning: Industrial Flex Areas



WEST CARSON TOD SPECIFIC PLAN [72]

- >>> Swimming pool, spa, and Jacuzzi
- »» Tennis court, basketball courts, and other multi-purpose courts, recreation and community buildings

Table 3.13 Use Regulations: IF Zone

### USE **RESIDENTIAL** Mixed use developments Permitted (commercial/residential) Multi-family dwelling units (including apartment Permitted houses) Single-family dwelling units, attached/detached; Prohibited residential planned unit developments. **PUBLIC/INSTITUTIONAL** Churches, temples and other places of Permitted worship Hospital (including convalescent home, nursing home, and maternity home.) Conditional Parks, playgrounds with appurtenant facilities Permitted customarily found in conjunction therewith School Conditional SERVICE COMMERCIAL Acute care/rehabilitation uses Conditional Alternative Financial Service Prohibited Automobile service station Prohibited Automobile related uses including repair, battery, painting/auto body, muffler, service, **Prohibited** washing, sales, or rental. Prohibited Amusement rides and devices Health club/gymnasium Permitted Hotel Permitted Movie theater Permitted Alcoholic beverage sales Conditional

Table 3.13 Use Regulations: IF Zone

USE	
Restaurant, family, specialty, and food hall	Permitted
Theater, including live performance	Permitted
Drive-through establishments and drive-through lanes	Prohibited
Pawn Shops	Prohibited
Smoking-oriented including tobacco, pipe, and vape shops	Prohibited
INDUSTRIAL	
Assembly plants	Prohibited
Auction houses	Prohibited
Concrete batching	Prohibited
Heavy industrial uses, including distribution	Prohibited
Light industrial use, general (including fabrication, manufacturing, and assembly) directly adjacent to residential.	Conditional
Meat markets/slaughter	Prohibited
Moving van/operations yards	Prohibited
Oil wells and accessory facilities	Prohibited
Recreational vehicle sales and rentals	Prohibited
Refrigeration plants	Prohibited
Technology exchange/transfer service	Permitted
OFFICE	
General office	Permitted
Medical office/healthcare center	Permitted
Professional office	Permitted

WEST CARSON TOD SPECIFIC PLAN [74]

## 3.4.7.3Development Standards

Standards for the Industrial Flex Zone shall remain consistent with Chapter 22.22 (M-1 Light Manufacturing Zone) in Title 22 of the County Code, unless otherwise specified in this section and Section 3.6, Urban Design Standards, below. The following development standards regulate new site and building development by establishing standards for intensity, building height, open space, and other elements. They have been developed to accommodate the light industrial, limited commercial retail, and multi-family residential uses anticipated.

### a. Frontages

All new development adjacent to a street with frontage requirements as shown in Figure 3.5, Streets with Frontage Requirements, shall have a primary building façade and entry from the identified street and shall adhere to the following

Table 3.14 Site Configuration Regulations: IF Zone

ТҮРЕ	MINIMUM	MAXIMUM
DENSITY		
Multi-family	30 du/ac	70 du/ac
FLOOR AREA RATIO (FAI	R)	
All Buildings	0.25	2.5
BUILDING SETBACK		
West 223rd Street	10 ft.	25 ft. <sup>1</sup>
Interior Yard (Side or Rear)	0 ft.	None
Interior Yard Adjacent to Residential (Side or Rear)	15 ft.	None
BUILDING HEIGHT		
Floors		4 stories <sup>2</sup>
Building Height	None	50 ft. <sup>3</sup>

- 1. For 60% of the property frontage.
- 2. Building height shall exclude chimneys, rooftop antennas, and rooftop recreational spaces.
- 3. Minimum floor-to-ceiling height of the ground floor for a retail use in a mixed- use development shall be 15 feet.

building frontage requirements. These frontages dictate the relationship between the street (back of right-of-way) and the façade of the ground floor of the building (see Section 3.6.2, Building Design, for building frontage design standards and guidelines).

- »» Building orientation shall be determined by the location of the primary entrance, which shall indicate the front of the building.
- »» All building sides abutting major public rights-of-way shall require architectural treatment.
- »» Pedestrian access to public right-of-way is required either through common corridors or courtyards from buildings adjacent to the road.
- »» Open fencing is allowed, but a solid wall greater than three-feet high shall not be allowed.

Table 3.15 Frontage Categories: IF Zone

TYPE	VERMONT AVENUE	223RD STREET
Shopfront	Permitted	Permitted
Forecourt	Permitted	Permitted
Gallery	Permitted	Permitted
Arcade	Permitted	Not permitted
Terrace	Permitted	Permitted
Stoop	Not permitted	Permitted

See Section 3.6.2, Building Design, for building frontage design standards and guidelines.

WEST CARSON TOD SPECIFIC PLAN [76]

### b. Built Form &Landscaping

- Multi-family residential units shall only be allowed under specific conditions to address potential compatibility concerns as follows:
  - »» Minimum project size of two-acres whichever is greater.
  - »» Adjacency uses are non-industrial or light industrial uses that do not emit excessive emissions, odor, noise, or vibration.
  - **>>>** Environmental remediation of the land if required.
- Site Landscaping
  - »» Drought-tolerant landscaping requirements shall be consistent with Section 4.106.5 in Title 31 (Green Building Standards) of the County Code.
  - »» A minimum of 20 percent of the lot shall be landscaped with trees, shrubs, ground cover, flowering perennials and biennials, and shall be continuously maintained in good condition.
    - Parking lot landscaping does not count toward this requirement.
    - Pedestrian walkways, plazas, and outdoor dining areas may be developed in the landscape area.
    - » Setback areas may be included this requirement.
  - »» Tree planting and maintenance requirements shall be consistent with Chapter 22.126, Tree Requirements, except as follows:
    - »» A minimum of three trees shall be planted for every10,000 square feet of developed lot area regardless of number of parking spaces.
    - »» Wherever possible, existing trees shall be maintained.
    - »» With the exception of the required paved driveway and walkway, all areas within the street-fronting setback area shall be landscaped and maintained.
    - »» Required Open Space: 200 square feet per dwelling unit for multi-family developments for common recreational-leisure areas, private areas, or a combination of both.
      - Minimum dimension for private areas is sevenfeet.

- ON Minimum dimension for common areas is 20-feet.
- Side and rear yards may be included in the calculation of open space, but not the required front yard setback area.
- Open space areas shall have no parking, driveway, or rightof-way encroachments.
- All common space areas shall be improved as either active or passive facilities, with landscaping or hardscape elements designed to serve the residents of the project and should have strong connections to building entries and pedestrian paseos.

## Lighting

»» All outdoor lighting systems shall be directed away from the window of a residential uses.

## c. Circulation & Parking

- Bicycle and pedestrian circulation facilities shall provide connections to surrounding uses and to the plan area networks.
- Provisions for common vehicular access points and shared parking shall be encouraged and coordinated with any adjacent/proximate development plans where practical.

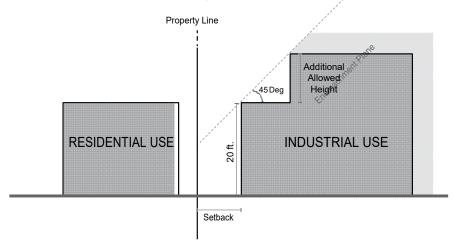
## d. Special Requirements

- When sharing an interior property line with an existing singlefamily zone, the following requirements shall apply:
  - »» Windows, balconies, or similar openings shall be oriented to minimize any direct line-of-sight into adjacent units or onto private patios or backyards adjoining the property line.
  - ">>> The third and fourth floor shall be stepped back by a minimum of 10-feet.
- Residential units may not be located within 500-feet of the edge of the freeway right-of-way. Other uses such as parking are allowed.
- Developments greater than 100 units will be conditioned to provide public benefit to serve the greater community, including public open space, street trees, public art, community/entrance monument, public open space furnishings, or other features needed within the plan area and approved by the Director.

 An application for new construction or expansion of development within the IF Zone shall be subject to the requirements included in Section 22.26.020 for review of the project's impacts on infrastructure.

- e. Special Requirements: Adjacency to Residential Use If an industrial use is next to a residential use, then these additional standards apply:
- Building Height: Any new industrial building or structure shall be within an encroachment plane sloping upward and inward at a 45 degree angle commencing 20-feet above the existing grade at the inside line of the side yard setback as illustrated in Figure 3.10.

Figure 3.10 Encroachment Plane for Industrial Uses Abutting Residential Uses



- Enclosures: Materials and equipment that emit dust, smoke, gas, fumes, cinder, or refuse matter shall be completely enclosed and mechanically ventilated to prevent fugitive emissions unless another regulatory agency requires natural ventilation. Stacks, vents, and flares are exempt from the enclosure requirement.
- Yard Setback: A new industrial building, structure, or addition shall provide the yard setbacks identified in Table 3.16 when abutting a residential use.

Table 3.16 Yard Setback for New Industrial Uses
Abutting a Residential Use

ТҮРЕ	FRONT	SIDE	REAR
MINIMUM REQUIRED SETBACK			
Lot depth > 100 ft	15 ft.	-	15 ft.
Lot depth ≤ 100 ft	5 ft.	-	5 ft.
Lot width ≥ 50 ft	-	15 ft.	-
Lot width > 30 ft < 50 feet	-	5 ft.	-
Lot width ≤ 30 ft	-	3 ft.	-

- Noise generating uses or activities such as fabrication, manufacturing, and assembly, shall not exceed the presumed ambient noise level specified in Chapter 12.08 of Title 12 of the County Code.
  - »» Applicants shall submit to Regional Planning an acoustic evaluation report issued by a licensed noise consulting professional which identifies compliance options for noise mitigation. Applicants shall comply with the stated performance-based mitigation measures.
  - »» Baseline and other ambient noise levels shall be measured at the property line. If the ambient sound levels at the site exceed the allowable ambient levels, the existing site's ambient level becomes the new allowable baseline and no increase in that level shall be allowed.
- For new residential development next to industrial use, required common open space shall be fully buffered from an industrial use by a building on the same project site.

WEST CARSON TOD SPECIFIC PLAN [80]

## 3.4.8 Harbor-UCLA Medical Zone

## 3.4.8.1 Purpose and Intent

The Harbor-UCLA Medical Zone is established to support the existing and future needs of the Harbor-UCLA Medical Center campus while ensuring compatibility with adjacent land uses. The intent is to accommodate the Harbor-UCLA Master Plan, which seeks to maintain, improve, and expand the hospital facilities; clinic facilities; medical office; research and development; community-serving uses and facilities; and associated supportive uses such as transitional housing, incidental retail, parking, and public open space. It is also intended to encourage expanded pedestrian walkways to improve connectivity between the Harbor-UCLA Medical Center, LA BioMed research and development facility, Carson Street uses, Carson Street Station, and the West Carson community.

## a. Development Potential Summary

»» Total Developable Area: 71 acres

»» Non-Residential: 1,941,339 sq. ft.

»» Residential: Max. 100 units

## 3.3.8.2 Use Regulations (Harbor-UCLA Medical)

 Uses shall be consistent with the Harbor-UCLA Medical Center Campus Master Plan.

### 3.4.8.3 Development Standards

The following development standards regulate new site and building development by establishing standards for intensity, building height, open space, and other elements. They have been developed to accommodate the mix of commercial, office, and other hospital-supportive uses anticipated.

## b. Built Form &Landscaping

- Site, building, and landscaping design shall be consistent with the Harbor-UCLA Medical Center Campus Master Plan and as follows:
- Landscaping
  - »» Large facades/walls of structures within 20-feet of a roadway, such as parking structures, operations plant, or other buildings, shall be screened with trees, large shrubs, and other vegetation to soften and buffer massing from the surrounding community.

»» Landscaping along Carson Street shall be permeable and open to the street to allow visibility; encourage access and connectivity to/from the walking path along Carson Street and hospital campus; and create an attractive, inviting pedestrian experience.

Table 3.17 Site Configuration Regulations (Harbor-UCLA Medical)

TYPE	MINIMUM	MAXIMUM	
DENSITY			
Residential	None	30 du/ac	
FLOOR AREA RATIO (	FLOOR AREA RATIO (FAR) <sup>1</sup>		
Non-residential	None	.78	
BUILDING SETBACK			
South Vermont Avenue	5 ft.	None	
Carson Street	5 ft.	None	
Local Road	15 ft.	None	
BUILDING HEIGHT			
Floors			
Building Height	None	None <sup>1</sup>	

<sup>&</sup>lt;sup>1</sup> Building height will be consistent with the Harbor-UCLA Medical Center Campus Master Plan.

Figure 3.11 Proposed Zoning: Harbor- UCLA Medical Zone Areas



# 3.4.9 Mixed Use 1 (MU1) Zone

# 3.4.9.1 Purpose and Intent

The Mixed Use 1 Zone (MU1 Zone) is located primarily along Carson Street and is intended to promote development of a mix of commercial, office, and residential, with an emphasis on neighborhood and medical campus serving retail, restaurant and services uses. Uses can either be developed in a standalone or vertical mixed-use configuration. The MU1 Zone provides for a range of small to large retail or mixed use centers, multi-family residential uses up to 30 dwelling units per acre, and private/public open space components, with strong bicycle and pedestrian connections to the Carson Street Station, medical campus to the south, and broader West Carson community.

## a. Development Potential Summary

»» Total Developable Area: 20 acres

»» Non-Residential: 483,460 sq. ft.

»» Residential: Max. 143 units

## 3.4.9.2 Use Regulations: MU1 Zone

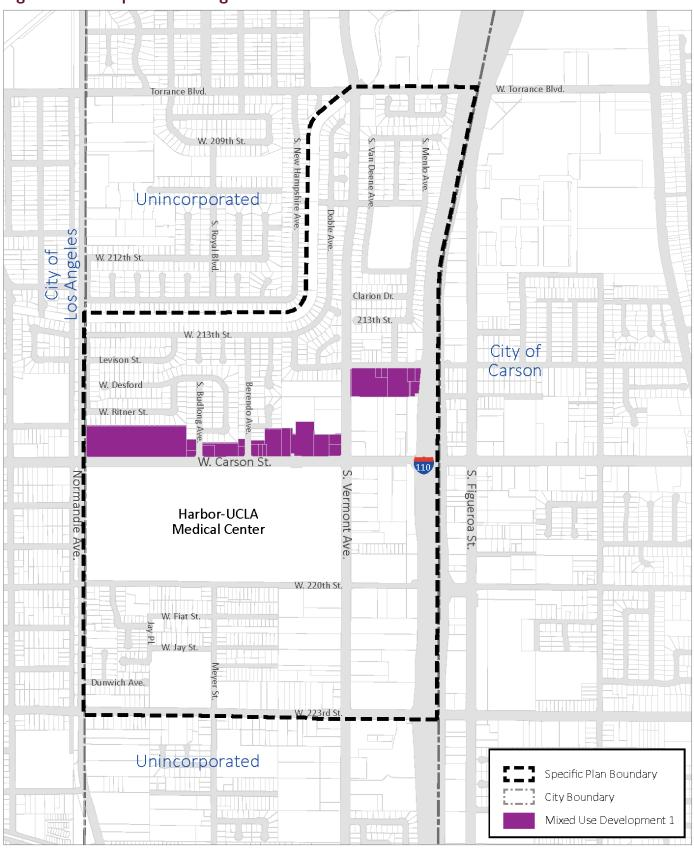
The land use regulations define permitted, conditionally permitted, and prohibited uses in the Mixed Use 1 Zone, as shown in Table 3.18, Use Regulations: MU1 Zone.

Accessory uses and structures are permitted when customarily associated with, and subordinate to, a permitted use on the same site, and would include:

- »» Administrative office
- »» Assembly/multi-purpose building
- »» Caretaker's quarter
- »» Enclosed, screened, and outdoor storage
- »» Maintenance/storage facility and structure
- >>> Patio cover/trellis
- »» Swimming pool, spa, and jacuzzi
- »» Tennis court, basketball courts, and other multi-purpose courts, recreation and community buildings

WEST CARSON TOD SPECIFIC PLAN

Figure 3.12 Proposed Zoning: Mixed Use 1 Zone Areas



HOA.103086245.1

Table 3.18 Use Regulations: MU1 Zone

USE	
RESIDENTIAL	
Mixed use developments (commercial residential)	Permitted
Multi-family dwelling units (including apartment houses)	Permitted
PUBLIC/INSTITUTIONAL	
Art and cultural facility	Permitted
Churches, temples, and other places of worship	Permitted
Fire station	Conditional
Parks, playgrounds with appurtenant facilities customarily found in conjunction therewith	Permitted
School	Conditional
SERVICE/RETAIL COMMERCIAL	
Acute care/rehabilitation uses	Conditional
Automobile service station	Prohibited
Automobile related uses including repair, battery, painting/auto body, muffler, service, washing, sales, or rental.	Prohibited
Amusement rides and devices	Prohibited
Alternative Financial Service	Prohibited
Bakery, coffee house/café, delicatessen/cafeteria	Permitted
Bank and financial institution	Permitted
childcare Center	Conditional
Commercial recreational facility	Permitted
Entertainment uses, including restaurants, non- adult- only theaters, and other similar venues	Permitted
Grocery/market	Permitted
Health club/gymnasium	Permitted
Hotel	Permitted
Movie theater	Permitted
On-site alcoholic beverage sales establishment	Conditional

WEST CARSON TOD SPECIFIC PLAN [86]

Table 3.18 Use Regulations: MU1Zone

USE	
Drive-through establishments and drive- through lanes	Prohibited
Pawn Shops	Prohibited
Theater, including live performance	Permitted
Smoking-oriented including tobacco, pipe, and vape shops	Prohibited
OFFICE	
General office	Permitted
Medical office	Permitted
Professional office	Permitted

## 3.4.9.2 Development Standards

The following development standards regulate new site and building development by establishing standards for intensity, building height, open space, and other elements. They have been developed to accommodate the mix of commercial, office, and residential uses anticipated. The standards are intended to encourage the development of medium density housing as well as daily retail and service commercial uses to serve the needs of the West Carson community. Development standards include street-based frontage standards regulating building frontages along existing and new streets to form adequate and pedestrian-friendly building faces. The following development standards apply in conjunction with Section 3.6, Urban Design Standards, below.

Table 3.19 Site Configuration Regulations: MU1Zone

TYPE	MINIMUM	MAXIMUM
DENSITY		
Residential	18 du/ac	30 du/ac
FLOOR AREA RATIO (FAR)		
Non-residential	0.5	1.0
BUILDING SETBACK		
South Vermont Ave	5 ft.	15 ft.
Carson Street	5 ft.	15 ft.
Local Road	15 ft.	None
InteriorYard(Sideor Rear)	0 ft.	None
Interior Yard Adjacent to Residential (Side or Rear)	15 ft.	None
BUILDING HEIGHT		
Floors		3 stories
Building Height	None	40 ft <sup>1</sup>

<sup>1.</sup> Building height shall exclude chimneys, rooftop antennas, and rooftop recreation spaces.

## a. Frontages

All new development adjacent to a street with frontage requirements, as shown in Figure 3.5, Streets with Frontage Requirements, shall have a primary building façade and entry from the identified street and shall adhere to the following building frontage requirements. These frontages dictate the relationship between the street (back of right-of-way) and the façade of the ground-floor of the building (see Section 3.6.2, Building Design, for building frontage design standards and guidelines).

- »» Building orientation shall be determined by the location of the primary entrance, which shall indicate the front of the building.
- »» All building sides abutting major public rights-of-way shall require architectural treatment.

WEST CARSON TOD SPECIFIC PLAN [88]

»» Pedestrian access to public right-of-way is required either through common corridors or courtyards from buildings adjacent to the road.

»» Open fencing is allowed, but a solid wall greater than threefeet high shall not be allowed.

Table 3.20 Frontage Categories: MU1Zone

TYPE	CARSON STREET	VERMONT AVENUE
Shopfront	Permitted	Permitted
Forecourt	Permitted	Permitted
Gallery	Permitted	Permitted
Arcade	Permitted	Permitted
Terrace	Permitted	Permitted
Stoop	Not permitted	Permitted

See Section 3.6.2, Building Design, for building frontage design standards and guidelines.

### b. Built Form & Landscaping

- When sharing a property line with an existing single-family zone, the following requirements shall apply:
  - »» Windows, balconies, or similar openings shall be oriented to minimize any direct line-of-sight into adjacent units or onto private patios or backyards adjoining the property line.
  - »» Required interior yards (side or rear) shall feature a landscaped buffer designed and continuously maintained to maximize the privacy of adjoining single-family homes. At the time of planting, plant materials shall be of a size that maturity and maximum privacy will be achieved within five years.
  - >>> The third floor shall be stepped back by a minimum of 10-feet.
  - »» New development fronting Vermont Avenue or 214th Street shall not exceed 40-feet and three stories in height. In addition, new development, including setbacks and stepbacks, will be a maximum of 50-feet in depth from the property line along the street.

- Any development that includes dwelling units shall provide adequate private or common laundry facilities reserved for the exclusive use of the residents of the development.
- Any development that includes dwelling units shall be set back a minimum of 100-feet from Interstate 110.
- An increase in FAR is allowed to encourage lot consolidation in the MU1 Zone as follows:
  - >>> 0.5 acre to 1.0 acre = 0.10 increase in FAR
  - »» 1.1 acre to 2 acres = 0.25 increase in FAR, and five-feet increase in height
  - »» 2.1 acre or more = 0.50 increase in FAR, and 10feet increase in height

#### Facades

- »» Street wall facades shall be architecturally enhanced. This may be accomplished through the use of arcades, colonnades, recessed entrances, window details, bays, and variation in building materials, color, and other details. The maximum total blank wall area (without windows or entrances) shall not exceed 30 percent of the first-story wall for non-residential and 50 percent for residential
- »» The façade detailing of mixed-use buildings shall visually differentiate ground-floor uses from upper-story uses. The base shall visibly anchor the building to the ground with a treatment of higher quality materials.
- »» The façade detailing of commercial or retail entries shall be differentiated from residential entries.

## Design Features

- »» Projecting features, such as balconies, porches, bays, and dormer windows, are encouraged to create distinction between units and to provide "eyes" on the street.
- »» Private balconies shall be screened by translucent materials that shield visibility of personal items from public view.
- »» All primary ground-floor common entries or individual dwelling unit or commercial entries fronting on streets shall be or oriented to the street, not to the interior or to a parking lot.
- »» Buildings having 100-feet or more of street frontage shall be designed to provide roofs of varying heights.

»» All glass in windows or entrances on the first two stories shall be either clear or lightly tinted to maximize pedestrian visibility of building interiors from the sidewalk area. Mirrored, highly reflective, or densely tinted glass shall be prohibited for use in windows and entrances.

- »» Operable windows that front Interstate 110 should be avoided.
- Utility and Mechanical Equipment
  - »» All utility and mechanical equipment shall be placed in locations that are not exposed to view from the street or shall be screened from view. Satellite dishes shall be located away from public view.
  - »» Screening elements shall be an integral part of the building's design.
- Required Residential Open Space
  - »» 100 square feet per dwelling unit for common recreational-leisure areas, private areas, or a combination of both.
  - »» Minimum dimension for private areas is seven-feet.
  - >>> Minimum dimension for common areas is 20-feet.
  - »» Side and rear yards may be included in the calculation of open space, but not the required front yard setback area.
  - »» Open space areas shall have no parking, driveway, or rightof-way encroachments.
  - »» All common areas shall be improved as either active or passive facilities, with landscaping or hardscape elements designed to serve the residents of the project. All common areas shall be developed and professionally maintained in accordance with approved landscape and irrigation plans.
  - »» Common recreational space shall be located on the same property as the residential it serves and shall be available exclusively for the use of all residents of the development.
  - »» Where a rooftop is used for common recreational space, the rooftop shall incorporate landscaping, decorative paving and materials, and amenities. Mechanical equipment storage areas shall not be counted toward meeting the requirement.
  - >>> Pedestrian walkways within a project shall be a minimum or four-feet in width.

- »» Private useable open space shall be contiguous to the residential units served and screened for privacy.
- »» Courtyard internal to a project, or enclosed on at least three sides, shall have a minimum width of 40-feet.
- Required Non-residential OpenSpace
  - »» 500 square feet of non-residential open space requirement for projects less than two acres.
  - »» 2,500 square feet of non-residential open space requirement for projects greater than two acres.
  - »» Non-residential open space requirement may be satisfied by outdoor dining areas, plazas, or other useable outdoor use as approved by the Director.
  - »» Public plazas, urban pocket parks, outdoor dining, promenades, public art, and other outdoor public amenities shall be designed to activate ground-floor uses, engage residents and visitors.
  - »» Open spaces shall be appropriately landscaped and provide adequate shade through the placement of trees or other shade devices, including umbrellas, awnings, trellises, and canopies that are integrated into the building or over the open space.

## c. Special Requirements

 An application for new construction or expansion of development within the MU1 Zone shall be subject to the requirements included in Section 22.26.020 for review of the project's impacts on infrastructure. WEST CARSON TOD SPECIFIC PLAN [ 92 ]

# 3.4.10 Mixed Use 2 (MU2) Zone

## 3.4.10.1 Purpose and Intent

The Mixed Use 2 Zone (MU2 Zone) is intended to be developed over time as a transit-supportive environment providing a higher-intensity mix of retail, office, restaurant uses, and residential development in a compact, walkable setting. This designation encourages a range of multiple-family residential housing products in either a stand-alone or mixed-use configuration, up to 70 dwelling units per acre. The development standards and design requirements address vital private/public open space components, bicycle and pedestrian connections to the Carson Street Station and medical campus to the west, and proximity to the Interstate 110 freeway. The MU2 Zone is intended to promote community redevelopment through higher intensity, transit- supporting infill development.

## a. Development Potential Summary

»» Total Developable Area: 31 acres

»» Non-residential: 978,675 sq. ft.

»» Residential: Max. 1,223 units

# 3.4.10.2 Use Regulations: MU2Zone

The land use regulations define permitted uses within the Mixed Use 2 zone, as shown in Table 3.21, Use Regulations: MU2 Zone.

Table 3.21 Use Regulations: MU2Zone

USE	
RESIDENTIAL	
Mixed use developments (commercial/residential)	Permitted
Multi-family dwelling units (including apartment houses)	Permitted
PUBLIC/INSTITUTIONAL	
Art and cultural facility	Permitted
Churches, temples, and other places of worship	Permitted

Table 3.21 Use Regulations: MU2 Zone

USE	
Fire station	Conditional
Parks, playgrounds with appurtenant facilities customarily found in conjunction therewith	Permitted
School	Conditional
SERVICE/RETAIL COMMERCIAL	
Acute care/rehabilitation uses	Conditional
Alternative Financial Service	Prohibited
Automobile service station	Prohibited
Automobile related uses including repair, battery, painting/auto body, muffler, service, washing, sales, or rental.	Prohibited
Amusement rides and devices	Prohibited
Bakery, coffee house/café, and delicatessen/cafeteria	Permitted
Bank and financial institution	Permitted
Preschool or childcare center	Conditional
Commercial recreational facility	Permitted
Entertainment uses, including restaurants, non-adult-only theaters, and other similar venues	Permitted
Grocery/market	Permitted
Health club/gymnasium	Permitted
Hotel	Permitted
Movie theater	Permitted
Alcoholic beverage sales	Conditional
Drive-through establishments and drive- through lanes	Prohibited
Theater, including live performance	Permitted
Smoking-oriented including tobacco, pipe, and vape shops	Prohibited

Figure 3.13 Proposed Zoning: Mixed Use 2 Zone Areas

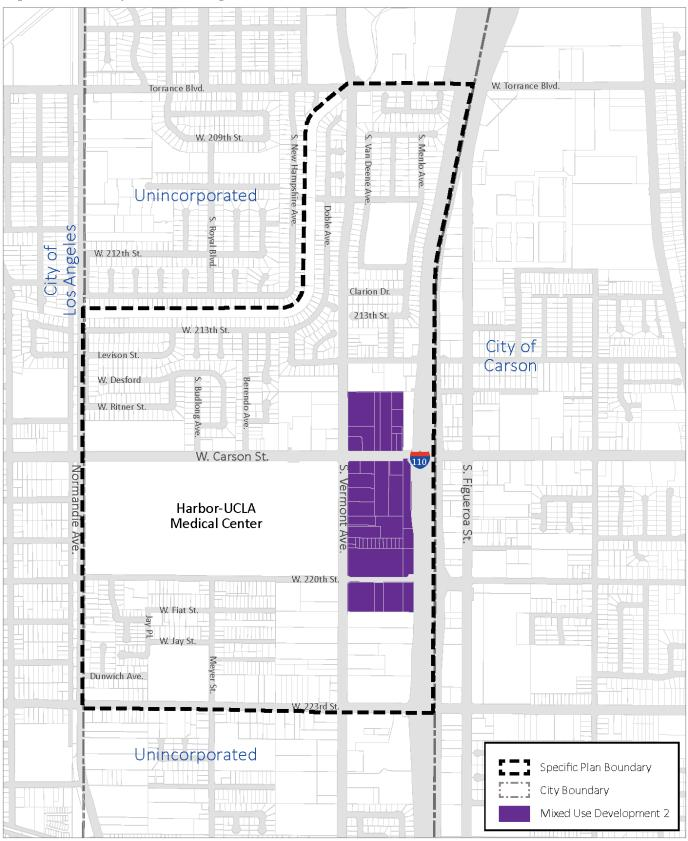


Table 3.21 Use Regulations: MU2 Zone

USE	
General office	Permitted
Medical office	Permitted
Professional office	Permitted

## 3.4.10.3 Development Standards

The following development standards regulate new site and building development by establishing standards for intensity, building height, open space, and other elements. They have been developed to accommodate the mix of retail, office, restaurant, and residential uses anticipated. The standards are intended to encourage the development of high density housing and retail and service commercial uses to serve the needs of the West Carson community. Development standards include street-based frontage standards regulating buildings frontages along existing and new streets to form adequate and pedestrian-friendly building faces. The following development standards apply in conjunction with Section 3.6, Urban Design Standards, below.

WEST CARSON TOD SPECIFIC PLAN [96]

Table 3.22 Site Configuration Regulations: MU2 Zone

TYPE	MINIMUM	MAXIMUM
DENSITY		
Residential	31 du/ac	70 du/ac
FLOOR AREA RATIO (FAR) <sup>1</sup>		
Non-residential	None	3.0
BUILDING SETBACK		
West 223rd Street/Meyler Street	10 ft.	25 ft.
Interior Yard Adjacent to Residential (Side or Rear)	15 ft.	None
BUILDING HEIGHT		
Floors	None	5 stories
Building Height		60 ft. <sup>1</sup>

<sup>&</sup>lt;sup>1</sup> Height excluding signs that are permitted by Chapter 22.114, chimneys, and rooftop antennas.

## a. Frontages

All new development adjacent to a street with frontage requirements, as shown in Figure 3.5, Streets with Frontage Requirements, shall have a primary building façade and entry from the identified street and shall adhere to the following building frontage requirements. These frontages dictate the relationship between the street (back of right-of-way) and the façade of the ground floor of the building (see Section 3.6.2, Building Design, for building frontage design standards and guidelines).

- »» Building orientation shall be determined by the location of the primary entrance, which shall indicate the front of the building.
- »» All building sides abutting major public rights-of-way shall require architectural treatment.
- »» Pedestrian access to public right-of-way is required either through common corridors or courtyards from buildings adjacent to the road.
- »» Open fencing is allowed, but a solid wall greater than threefeet high shall not be allowed.

Table 3.23 Frontage Categories: MU2 Zone

ТҮРЕ	CARSON STREET	VERMONT AVENUE
Shopfront	Permitted	Permitted
Forecourt	Permitted	Permitted
Gallery	Permitted	Permitted
Arcade	Permitted	Permitted
Terrace	Permitted	Permitted
Stoop	Not permitted	Not permitted

See Section 3.6.2, Building Design, for building frontage design standards and guidelines.

## b. Built Form &Landscaping

- Development at the corner of the intersection of Carson Street and Vermont Avenue shall provide the following:
  - »» A corner entrance or an entrance oriented toward each street.
  - »» Architectural style and detail of buildings that create interest, including display windows, façade materials, colors, art features, rooftop elements, and stepbacks.
- Any development that includes dwelling units shall provide adequate private or common laundry facilities reserved for the exclusive use of the residents of the development.

## Façades

- »» Street wall façades shall be architecturally enhanced. This may be accomplished through the use of arcades, colonnades, recessed entrances, window details, bays, and variation in building materials, color, and other details. The maximum total blank wall area (without windows or entrances) shall not exceed 30 percent of the first story wall for non-residential and 50 percent for residential.
- "> The façade detailing of mixed-use buildings shall visually differentiate ground-floor uses from upper-story uses. The base shall visibly anchor the building to the ground with a treatment of higher quality materials.

"> The façade detailing of commercial or retail entries shall be differentiated from residential entries.

## Design Features

- »» Projecting features, such as balconies, porches, bays, and dormer windows shall be used to create distinction between units and provide "eyes" on the street.
- »» Private balconies shall be screened by translucent materials that shield visibility of personal items from public view.
- »» All primary ground-floor common entries or individual dwelling unit or commercial entries fronting on streets shall be oriented to the street, not to the interior or to a parking lot.
- »» Buildings having 100-feet or more of street frontage shall be designed to provide façade articulation and roofs of varying heights.
- »» All glass in windows or entrances on the first two stories shall be either clear or lightly tinted to maximize pedestrian visibility of building interiors from the sidewalk area.
- Mirrored, highly reflective, or densely tinted glass shall be prohibited for use in windows and entrances.
- Utility and Mechanical Equipment
  - »» All utility and mechanical equipment shall be placed in locations that are not exposed to view from the street or shall be screened from view. Satellite dishes shall be located away from public view.
  - »» Screening elements shall be an integral part of the building's design.
- Required Residential Open Space
  - »» 100-square feet per dwelling unit for common recreationalleisure areas, private areas, or a combination of both.
  - >>> Minimum dimension for private areas is seven-feet.
  - >>> Minimum dimension for common areas is 20-feet.
  - »» Side and rear yards may be included in the calculation of open space, but not the required front-yard setback area.
  - »» Open space areas shall have no parking, driveway, or rightof-way encroachments.
  - »» All common areas shall be improved as either active or passive facilities, with landscaping or hardscape elements designed to serve the residents of the project. All common areas shall be developed and professionally maintained in accordance with approved landscape and irrigation plans.

- »» Common recreational space shall be located on the same property as the residential it serves and shall be available exclusively for the use of all residents of the development.
- >>> Where a rooftop is used for common recreational space, the rooftop shall incorporate landscaping, decorative paving and materials, and amenities. Mechanical equipment storage areas shall not be counted toward meeting the requirement.
- »» Pedestrian walkways within a project shall be a minimum of four-feet in width.
- »» Private useable open space shall be contiguous to the residential units served and screened for privacy.
- »» Courtyard internal to a project, or enclosed on at least three sides, shall have a minimum width of 40-feet.
- Required Non-residential OpenSpace
  - >>> 500 square feet non-residential open space requirement for projects less than two acres.
  - »» 2,500 square feet non-residential open space requirement for projects greater than two acres.
  - »» Non-residential open space requirement may be satisfied by outdoor dining areas, plazas, or other useable outdoor use, as approved by the Director.
  - »» Public plazas, urban pocket parks, outdoor dining, promenades, public art, and other outdoor public amenities shall be designed to activate ground-floor uses, engage residents and visitors.
  - »» Open spaces shall be appropriately landscaped and provide adequate shade through the placement of trees or other shade devices, including umbrellas, awnings, trellises, and canopies that are integrated into the building or over the open space.

### c. Special Requirements

 An application for new construction or expansion of development within the MU2 Zone shall be subject to the requirements included in Section 22.26.020 for review of the project's impacts on infrastructure. WEST CARSON TOD SPECIFIC PLAN [ 100 ]

# 3.4.11 Public Zone (P Zone)

## 3.4.11.1 Purpose and Intent

The West Carson Public Zone provides for established public uses including schools, parks, 208th Street Drain channel, the Carson Street Transit Station park-and-ride, and other public uses. This designation is intended to promote the use of publicly owned land for the purposes of community open space, connection, and activity.

## a. Development Potential Summary

»» Total Developable Area: 27 acres

>>> Non-residential: 0 sq. ft.

## 3.4.11.2 Use Regulations: PZone

The land use regulations define permitted uses within the Public zone, as shown in Table 3.24, Use Regulations: P Zone.

Table 3.24 Use Regulations: P Zone

USE	
PUBLIC/INSTITUTIONAL	
Parks, playgrounds with appurtenant facilities customarily found in conjunction therewith	Permitted
School	Permitted

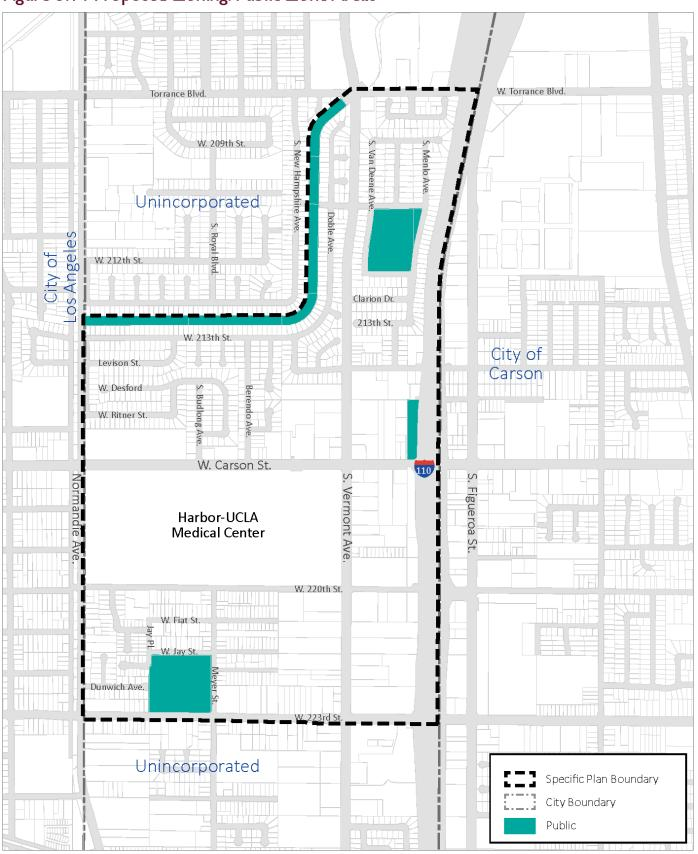
## 3.4.11.3 Development Standards

The following development standards regulate new site development by establishing standards for intensity, open space, and other elements. The development standards for Public Zone have been tailored to its future use as additional recreational opportunities in the community occur and should be used in conjunction with Section 3.6, Urban Design Standards, below.

Table 3.25 Site Configuration Regulations: PZone

ТҮРЕ	MINIMUM	MAXIMUM		
FLOOR AREA RATIO (FAR) <sup>1</sup>				
All areas	None	.10		
BUILDING SETBACK				
Front	None	15 ft.		
Rear	10 ft.	None		
Side	10 ft.	None		
BUILDING HEIGHT				
Floors		2 stories		
Building Height	None	30 ft.		

Figure 3.14 Proposed Zoning: Public Zone Areas



## 3.5 GENERAL DEVELOPMENT STANDARDS

The following general regulations shall apply to new development and the reuse of existing structures and facilities, unless specific exceptions are described elsewhere in the Specific Plan.

# **Use Regulations**

## **Alcohol Beverage Sales**

The County established standards for all on- and off-site alcoholic beverage sales establishments to promote and protect the public health, safety, and general welfare and preserve and enhance the quality of the community. Applicants shall refer to Chapter 22.158 for standards and guidelines relating to establishments that include the sales of alcoholic beverages for on- and off-site consumption. Alcohol beverage sales require a conditional use permit, as identified in the use regulations of the zone in which the establishment is located.

## **Outside Storage**

All uses shall be conducted within a completely enclosed building, except for off-street parking, loading, approved horticultural nursery accessory uses, approved temporary uses, and any outdoor dining specifically permitted in conjunction with eating establishments. Minor ancillary outdoor storage (service vehicle parking, materials storage, or limited equipment assembly associated with a permitted use) may be located outside a building in certain planning areas as an accessory use, provided that there is solid screening and no negative noise or aesthetic impacts on adjacent properties.

## **Interim and Temporary Uses**

Interim uses on County-owned properties shall require approval of a special event permit pursuant to Title 22 of the County Code, as applicable. Temporary uses shall be regulated pursuant to Title 22 of the County Code, as applicable.

### **Utilities**

All utility lines serving a new development, with the exception of interim uses, shall be placed underground by the developer in accordance with the County's policies for locating utilities underground.

»» Existing utility lines shall also be placed underground with development, where feasible and as required by the County. WEST CARSON TOD SPECIFIC PLAN [ 104]

»» No structures shall be permitted to be developed over active pipelines, abandoned lines, or utility easements, except where approved by the Director of Public Works.

- »» All utility line and connection costs to the backbone infrastructure/utility system (water supply, sanitary sewer facilities, reclaimed water supply, storm drainage, and other utilities) needed to serve individual projects shall be the responsibility of the new user/owner, or as otherwise determined as a result of a negotiated development agreement or lease.
- »» All water supply, sanitary sewer facilities, reclaimed water supply, storm drainage, and other facilities shall be provided in accordance with adopted master plans of the respective service providers. Costs shall be assigned to each development lot or parcel in accordance with a cost-benefit formula established by the County, based on estimated engineering construction costs, or as otherwise determined as a result of a negotiated development agreement.

### **Antennae and Satellite Dish Standards**

All provisions of the County Code, as applicable, shall apply.

### **Mechanical Equipment**

Compressors, air conditioning units, vents, exhausts, or similar mechanical equipment located outside a building shall comply with the following:

- »» All such equipment shall be screened from view from any abutting street or adjacent use. Screening shall be an integral part of the overall architectural design of the project. The top of any screening shall be a minimum of six inches above the top of any mechanical equipment.
- »» All mechanical equipment shall be maintained in a clean and proper condition to prevent breakdown.

### **Roof-Mounted Solar Collector Panels**

»» Roof-mounted solar collector panels shall be mounted flush with the surface where possible. Where panels cannot effectively perform if flush mounted, justification in the form of efficiency calculations may be submitted to Regional Planning for consideration of alternative mounting configurations.

### **Refuse Collection Facilities**

»» All outdoor refuse collection facilities shall be screened visually from streets and highways. Collection areas shall be shielded from view in all directions, either within a building or within a solid masonry wall of sufficient height to conceal materials temporarily accumulated for collection. The enclosure shall be designed to complement the main building materials.

# Encroachments and Site Development

### **Encroachments**

The following encroachments into setback areas are allowed, subject to Title 26 (Building Code) of the County Code:

- »» Architectural features
- »» Eaves
- »» Fireplaces
- »» Mechanical equipment
- »» Steps and staircases (open)
- »» Covered patio trellis or canopies, unenclosed on at least two sides, may encroach into the required side- or rear-yard setback provided they do not cover more than 50 percent of the private yard or open space area on a residential property and comply with the California Building Code related to distance requirements between adjacent structures.

#### **Park Provisions**

»» Requirements and standards in the Title 21 (Subdivisions) of the County Code will be utilized in reviewing public or private park proposals per parkland dedication requirement.

### Environmental

## Grading

»» All earthwork shall be conducted in accordance with the grading regulations found in Title 26 of the County Code and manual and grading requirements in Los Angeles County. Grading permits shall consider consistency with the urban design concept. Compliance with National Pollutant Discharge Elimination System (NPDES) regulations related to storm drain runoff from construction sites, as implemented in the County, shall be required.

WEST CARSON TOD SPECIFIC PLAN [ 106]

#### Vibration

No vibration associated with any use shall be permitted that is discernible beyond the boundary line of the property, unless the vibration does not negatively impact an adjacent property.

### Fumes, Odors, and Other Forms of Air Pollution

If any use produces odors, toxic gases, or noxious matter in such quantities as may be readily detectable at any point outside the property lines of the premises, and/or may become a public nuisance or hazard, the use shall be modified to prevent such emissions. Emissions shall be in compliance with the South Coast Air Quality Management District standards.

### **Hazardous Materials**

Ensure that the use, handling, storage, and transportation of hazardous materials comply with the California Government codes and Health and Safety Codes, and all provisions of Titles 11 (Health and Safety), 12 (Environmental Protection), and 32 (Fire Code) of the County Code.

### **Noise Control**

Plans for noise attenuation of residential units near arterial highways and the freeway, which ensure that interior and exterior noise levels do not exceed state requirements and the Noise Control Ordinance in Title 12 (Environmental Protection) of the County Code, shall be submitted for review and approval prior to building permits being issued to accommodate reuse and/or subdivision approval for residential development, whichever occurs first.

All uses shall be subject to provisions of the Noise Control Ordinance in Title 12 (Environmental Protection) of the County Code.

## **Enforcement of EIS/EIR Mitigation Measures**

Amendments to section 21081.6 of the California Public Resources Code, as applicable, shall apply. The amendments provide that measures to mitigate or avoid significant effects on the environment shall be fully enforceable through permit conditions, agreements, or other measures.

## 3.6 URBAN DESIGN STANDARDS

Design will play a crucial role in implementing the vision for West Carson. The layout of the blocks, site design, architectural character, outdoor spaces, landscaping, and views will contribute to a "sense of place" that is unique to West Carson.

General development design standards provide a regulatory framework for the physical design of the Specific Plan area to ensure the creation of a livable, accessible, and sustainable community. It is important to establish a strong set of design criteria that will create a strong identity for the project area while allowing for flexibility to meet market demands.

The purpose of these guidelines and standards is to provide direction that will create a comprehensive approach to high quality design as it relates to West Carson. These are provided in addition to the development standards under Section 3.4, Regulating Code, above. These standards and guidelines are not meant to dictate a particular architectural style in the area, but to foster innovative design features and site-appropriate architecture that is constructed with quality materials and complemented by landscape, open spaces, and connectivity between uses.

The terms "should" and "shall" are used throughout the Urban Design Standards and are used purposefully to indicate required and suggested standards. The use of shall indicates that a requirement is mandatory and the standards and specifications are applicable without deviation. The use of should indicates that a requirement is a recommendation and the standards and specifications are advisory.



Example photo illustrating buildings in relation to the public realm.

WEST CARSON TOD SPECIFIC PLAN [ 108]

## 3.6.1 SITE DESIGN

Site design is an important process critical to any development that may occur in the Specific Plan area. The resulting outcome, conveyed in a project's site plan, will determine how buildings are placed on a site, where access will occur, and how structures and spaces are located in relation to each other and to adjacent off-site uses. The following standards and guidelines shall be integrated in the site design of all new projects. Alternatives will be permitted only if the intent of the design standard is met.

# 3.6.1.1 Building Placement and Orientation

Building placement and orientation have a large impact on the way people experience a developed site and on the building's relationship with local conditions such as views, wind, and sun movements. Visually interesting buildings that are oriented to the street shape the area's character and the visitor's experience. Locating parking behind buildings, placing buildings closer to the public street edge, and placing a majority of active ground-floor uses on the same frontage all contribute to making the public street frontage more inviting to pedestrians.

- »» Buildings shall be oriented toward public street, pedestrian pathways, or public open spaces to create a strong presence and encourage activity along the street frontage.
- »» Certain zones have street frontage requirements (see Figure 3.5, Streets with Frontage Requirements), and buildings shall comply with the frontage type requirement specified for the applicable planning area in Section 3.4. Furthermore, the design of the frontage shall comply with the frontage type standards provided in Section 3.6.2, Building Design.



Example photo illustrating a public space created as part of adjacent development.

- »» Buildings should be oriented for energy efficiency (e.g., to capture day lighting, minimize heat gain, take advantage of prevailing breezes, and for natural ventilation).
- »» There shall be an accessible, well-marked, and well-lit travel path of a minimum of four-feet in width provided between parking, buildings, and sidewalks.

# 3.6.1.2 Site Access

- »» Vehicular access points shall be designed to minimize conflicts with pedestrians through the consideration of curb-cut locations and widths, sight lines, and lighting. Entrance and exit points shall be well marked and lit.
- »» To slow traffic and enhance the overall site design, site entry and edge design features shall be incorporated, such as colored or textured paving treatments, landscaping, signage, and monuments.
- »» Areas between buildings and open spaces shall be linked to and connected by safe, convenient, and accessible pedestrian and bicycle facilities.
- >>> Dead-end driving aisles should be avoided.
- »» Non-residential uses—especially multi-building development projects—shall use shared driveways to reduce conflicts with pedestrians.

# 3.6.1.3 Parking Structures

- »» Above-ground parking structures shall be internalized, screened, or wrapped with other active ground-floor uses (e.g., retail, office, or residential) along public streets so they are only visible at access points for vehicles and less visible from major streets.
- »» The façades of parking structures that are not lined with active uses shall be screened using architectural solutions and/or landscaping that is integrated into the structure's design (e.g., perforated panels, landscape/vine screens, columnar trees, or public art elements).
- »» Parking structures shall be designed with materials, color, and detail compatible with the principle building.
- »» Parking structures should have shaded structures/photovoltaic arrays on the top deck to reduce heat island effects.



Example photo illustrating a parking structure with architectural and screening features.

WEST CARSON TOD SPECIFIC PLAN [110]

»» Parking structures shall screen night lighting to avoid spillover and glare on nearby properties.

»» Parking structures should incorporate usage technology to assist visitors and minimize the time spent searching for a space.

# 3.6.1.4 Parking (Access)

- »» Parking shall be located behind, at the side, or at the rear of buildings (away from the street) and can be provided in underground garages, above-ground garages, or interior parking courts.
- »» The perimeter of parking areas and driveways adjacent to streets and pedestrian pathways shall be screened from street views with a low street wall, berms, fences, or landscaping. Screening shall be low enough to ensure that parking remains visible to passerby views.
- »» New developments shall provide accessible, well-lit, and secure bicycle parking visible from buildings, right-ofway, or public open spaces.
- »» Surface parking lots shall take advantage of adjacent building shade where feasible, or provide sufficient tree coverage to reduce the urban heat island effect and provide shade for vehicles and pedestrians.

# 3.6.1.5 Service & Loading Areas

- >>> Where feasible, access to service and loading areas should be provided from a secondary or service road.
- »» Service and loading areas shall be located behind primary structures or properly shielded through fences, gates, landscaping, berms, etc.
- »» Access to service and loading areas shall be clearly marked and not block adjacent vehicular or pedestrian circulation.
- »» Toconsider noise impacts on adjacent properties, service and loading areas should be located away from residential properties or have restricted hours of use.

# 3.6.1.6 Utility, Storage, Trash, and Recycling Facilities

»» Utilities shall be located away from the public right-of-way either within a building recess or landscaped or gated area. Where feasible, utility lines should be undergrounded.

# 3.6.2 BUILDING DESIGN

This section addresses the design elements of a building that help create an interesting public realm, including building frontage treatment, façade design and composition, colors and materials, windows and doors, and roofs. New buildings shall contribute to defining the character of the street and shall represent a single architectural style that all materials and details are true to. Architects are encouraged to innovate, but with full awareness of and respect for appropriate height, massing, variety, and quality of materials that result in a building with architectural integrity.

# 3.6.2.1 Frontages

This Specific Plan identifies permitted ground-floor frontage types per applicable street type along Carson Street, Vermont Avenue, and 223rd Street. This section provides design standards for each frontage type to ensure that proposed development relates to the street and meets community design objectives. These frontages dictate the relationship between the street (back of right-of-way) and the façade of the ground floor of the building. Along each applicable roadway, buildings shall be designed with at least one of the permitted frontage types based on the street it fronts, per Table 3.26 Frontage Categories, Figure 3.5, Streets with Frontage Requirements.

All new development adjacent to a street with frontage requirements shall have a primary building façade and entry from the identified street and shall adhere to the following building frontage requirements.

These frontage standards shall be used along with other development and design standards herein. While this Specific Plan provides for a variety of frontage types, the actual choice, design, and architectural style are the decision of the property owner based on the proposed uses, site plan, and building design.

Guidelines for all frontage types are provided below. Tables 3.27 to on the following pages describe the intent of each frontage type and provide guidelines for application to the building façade and street front.

- »» Primary building façades shall align with the right-ofway, property lines, or easement line unless setbacks are allowed
- »» Non-primary building walls shall be consistent in design with the primary building front to the extent possible. Non-primary building walls are not required to use frontage types provided in this Specific Plan.





Example photo illustrating a building aligned with the right-of-way.

WEST CARSON TOD SPECIFIC PLAN [112]

»» The term "clear" means that the identified area is free of encroachments.

- »» Canopies, awnings, signs, balconies, and other architectural projections shall clear eight-feet above the adjacent sidewalk and may encroach into the pedestrian zone up to a maximum of four-feet provided a minimum six-foot-wide clear and unobstructed path is provided, unless approved by the Director or the Director of Public Works (see also Section 3.19.3).
- »» Building orientation shall be determined by the location of the primary entrance, which shall indicate the front of the building.
- »» Modification of design standards due to site specific, utility conflicts, or other unforeseen factors shall require approval from the Director.

Table 3.26 Frontage Categories

TYPE	CARSON STREET	VERMONT AVENUE	223 <sup>RD</sup> STREET
Shopfront	Permitted	Permitted	Permitted
Forecourt	Permitted	Permitted	Permitted
Gallery	Permitted	Permitted	Permitted
Arcade	Permitted	Permitted	Not permitted
Terrace	Permitted	Permitted	Permitted
Stoop	Not permitted	Permitted	Permitted

See Section 3.6.2, Building Design, for building frontage design standards and guidelines.

# Table 3.27 Shopfront Frontage Type

# SHOPFRONT FRONTAGE

# DESCRIPTION

A shopfront is a frontage wherein the building façade and entrance are at sidewalk grade and close to the pedestrian zone. Shopfronts include large areas of transparent openings and doors and are commonly equipped with cantilevered roof(s) or awning(s). Shopfronts typically provide access directly from sidewalks and are oriented to display ground-level commercial uses.

This frontage type is conventional for commercial use. This frontage type can be used in conjunction with terrace and/or forecourt to create a more engaging street.

# **GUIDELINES**

A great variety of shopfront designs are possible, but the following should apply:

- Desirable shopfront façade area is at least 15-feet tall, as measured from the adjacent walk, and minimum 10feet wide.
- b. Shopfronts may be recessed from the primary building facade by up to five-feet.
- c. The shopfront should provide clear views of merchandise displays.
- d. A base of similar or visually "heavier" materials than the walls is recommended below display windows.
- e. Doors should be substantial, well detailed, and match the materials, design, and character of the display windows.
- f. Canopies and awnings should be integrated to shopfront openings.
- g. Remaining open areas within the frontage zone shall be landscaped per Section 3.6, Public Realm Design.

WEST CARSON TOD SPECIFIC PLAN [114]



Example photo illustrating shopfront frontage type.



Example photo illustrating shopfront frontage type.



Example photo illustrating shopfront frontage type.

Figure 3.15 Shopfront Frontage Type





Images for illustrative purposes only.

# Table 3.28 Forecourt Frontage Type

# **FORECOURT FRONTAGE**

# DESCRIPTION

A forecourt is a frontage wherein a portion of the building façade is recessed from the primary building façade. The forecourt may be used as an entry court and open space for residential uses, or as additional shopping or seating areas for commercial uses. Forecourts with large trees and lush landscaping offer visual and environmental variety to the urban streetscape.

This frontage type is appropriate for either residential and/or commercial uses. A combination of both uses can be achieved by using the forecourt as a residential entrance while commercial uses occupy street adjacent building space. This type can be used in conjunction with shopfronts and stoops as a transition into residential frontage.

# **GUIDELINES**

A great variety of forecourt designs are possible, but the following should apply:

- a. A minimum of 10 feet and maximum of 40-feet deep.
- b. A minimum of 20-feet and maximum of 50-feet wide or 50 percent of the lot width, whichever is less.
- c. One building entry shall front onto the forecourt.
- d. The forecourt may also be raised from the sidewalk, creating a small retaining wall at the property line with entry steps to the forecourt, but shall not exceed three-feet in height from the adjacent sidewalk grade, so long as ADA compliant.
- e. The proportions and solar orientation of the forecourt should be carefully considered for user comfort. Canopies of large trees placed within the forecourt may overhang into the pedestrian zone.
- f. A fence or wall at the property line may be used to define the private space of the court and shall comply with Section 3.6 Public Realm Design.
- g. Entrances and pedestrian "gateways" may be announced by posts or pilasters, and may be combined with trellises, special landscaping, decorative lighting, public art, or other special features.
- h. Remaining open areas within the frontage zone shall be landscaped per Section 3.6.3, Public Realm Design.

WEST CARSON TOD SPECIFIC PLAN [116]





Figure 3.16 Forecourt FrontageType





Images for illustrative purposes only.

# Table 3.29 Gallery Frontage Type

# **GALLERY FRONTAGE**

# DESCRIPTION

A gallery is a frontage wherein the building façade has an attached, cantilevered shed or a lightweight colonnade overlapping the sidewalk. The colonnade may support a roof or balcony above. Balconies may be used for outdoor dining. The gallery covering the sidewalk provides pedestrian shelter and opportunities for covered outdoor dining.

This frontage type is conventional for commercial use.

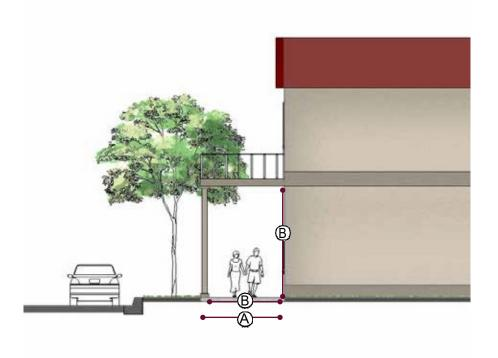
# **GUIDELINES**

A great variety of gallery designs are possible, but the following should apply:

- a. A minimum of 10-feet and maximum of 15-feet deep. Galleries may overlap the whole width of the sidewalk within the pedestrian zone but may not encroach into the landscape area.
- b. Galleries should be no less than 12-feet wide and 10-feet tall.
- c. Galleries should align with adjacent galleries and/or arcades to the extent possible.
- d. Spacing between openings and/or columns should be a minimum of 10-feet.
- e. Shopfront openings within galleries should be at least 10-feet tall and shall provide clear views of merchandise displays within the space.
- f. The height and the proportions of the gallery should correspond to storefront openings and the building façade consistent with the architectural style of the building.
- g. Soffits, columns/arches should be treated consistent with the architecture of the building.
- h. Entrances should be at sidewalk grade.
- The pedestrian zone sidewalk and gallery frontage portions in the frontage zone should be consistent in design and material.
- j. Remaining open areas in the frontage zone shall be landscaped per Section 3.6.3, Public Realm Design.

WEST CARSON TOD SPECIFIC PLAN [118]







Example photo illustrating gallery frontage type

Images for illustrative purposes only.

# Table 3.30 Arcade Frontage Type

# ARCADE FRONTAGE

# DESCRIPTION

An arcade is a frontage wherein the building façade is aligned close to the pedestrian zone with a colonnade recessed into the building. The colonnade supports habitable commercial or residential space above. The colonnade covering the sidewalk provides pedestrian shelter and opportunities for covered outdoor dining.

This frontage type is conventional for commercial use.

# **GUIDELINES**

A great variety of arcade designs are possible, but the following should apply:

- a. A minimum of 10-feet and maximum of 15-feet deep.
- Arcades should be no less than 12-feet wide and 10-feet tall.
- c. Arcades should align with adjacent galleries and/or arcades to the extent possible.
- d. Spacing between openings and/or columns should be a minimum of 10-feet.
- e. Shopfront openings within arcades should be at least 10 feet tall and shall provide clear views of merchandise displays within the space.
- f. The height and the proportions of the arcade should correspond to storefront openings and the façade consistent with the architectural style of the building.
- g. Soffits, columns/arches should be treated consistent with the architecture of the building.
- h. Entrances should be at sidewalk grade.
- Remaining open areas within the frontage zone shall be landscaped per Section 3.6.3, Public Realm Design.

WEST CARSON TOD SPECIFIC PLAN [ 120]





Images for illustrative purposes only.



Images for illustrative purposes only.

# Table 3.31 Terrace Frontage Type

# TERRACE FRONTAGE

# DESCRIPTION

A terrace is a frontage wherein the building façade is set back from the street, paseo, or open space, by an elevated open area that is paved or planted. This frontage type can effectively buffer building uses from the sidewalk.

This type is recommended for residential and commercial use as it allows for semi-private use of frontage areas.

# **GUIDELINES**

A great variety of terrace designs are possible, but the following should apply:

- a. A minimum of five-feet to maximum of eight-feet deep. Terrace design should take into consideration landscape areas, where adjacent to public landscape easement, to the extent possible.
- b. Terraces should be raised to transition into the building but maintain ADA access.
- c. A minimum of six-feet wide clear for entry landing.
- d. Fences defining the terrace should not exceed threefeet in height from the highest adjacent grade of the terrace and comply with Section 3.6.3, Public Realm Design.
- e. Planted terraces and remaining open areas within the frontage zone shall be landscaped per Section 3.6.3, Public Realm Design.

WEST CARSON TOD SPECIFIC PLAN [ 122]

# Figure 3.19 Terrace Frontage Type







Images for illustrative purposes only.

# Table 3.32 Stoop Frontage Type

# STOOP FRONTAGE

# DESCRIPTION

A stoop is a frontage wherein the building façade is separated from the street, paseo, or open space by an entrance to the elevated ground floor of the building. The entrance is usually an exterior stair and landing and may be covered.

This type is recommended for ground-floor residential use as it facilitates a transition onto more residential frontage.

# **GUIDELINES**

A great variety of stoop designs are possible, but the following should apply:

- a. A minimum of three-feet and maximum of five-feet deep.
- b. Fences or walls defining the stoop should not exceed three-feet from the highest adjacent grade of the stoop and shall comply with Section 3.6.3, Public Realm Design.
- c. Stoops should be raised to transition into the building. The ground- story entry should not be elevated more than three-feet above the adjacent sidewalk.
- d. Stoops should correspond directly with the building entry(s) and be at least three-feet wide (perpendicular to or parallel with the adjacent walk).
- e. Building façade may be set back the depth of the entry stair from the sidewalk.
- f. The stoop may include a covered roof, awning, or door inset within the building front.
- g. Remaining open areas within the frontage zone shall be landscaped per Section 3.6.3, Public Realm Design.

WEST CARSON TOD SPECIFIC PLAN [ 124]



Figure 3.20 Stoop FrontageType

Images for illustrative purposes only.

# 3.6.2.2 Corner Treatment

- »» Buildings at the corner of prominent intersections should have a corner entrance or an entrance oriented toward each adjacent street.
- »» Special attention should be paid to the architectural style and detail of buildings at prominent intersections, including display windows, façade materials, colors, art features, rooftop elements, and stepbacks.
- »» Corner buildings along major roadways (Vermont Avenue, Carson Street, Torrance Boulevard, 223rd Street, and Normandie Avenue), should incorporate vertical elements such as towers, spires, domes, etc., to act as a landmark and orientation point.

# Example photo illustrating a

Example photo illustrating a corner architectural treatment.

# 3.6.2.3 Building Entrances

- »» Primary building entrances shall be located along major corridors and corners (Vermont Avenue, Carson Street, Torrance Boulevard, 223rd Street, and Normandie Avenue).
- »» Secondary building entrances shall be treated similarly in style and material as primary entrances to the extent possible.
- >>> Each individual storefront entrance should be clearly defined and distinct from others.
- »» In mixed-use buildings, entrances to residential units shall use a separate main entrance located on the primary street.
- »» Residential uses shall have secured entrance areas that are separate from non-residential uses, but accessible from pedestrian pathways and residential parking areas.
- »» Incorporate Crime Prevention Through Environmental Design (CPTED) measures by creating well-lit and active entryways. Intimidating security features such as window grills or spiked gates are prohibited.

Example photo illustrating clearly defined and distinct building entrances.

# 3.6.2.4 Scale, Mass, and Articulation

Building massing refers to how the development program is shaped into a structure that gives a building its architectural form. For example, a building can have a taller mass in one wing, step down in another wing, and have a tower that emphasizes its entrance—all of which is achieved by modeling its massing. Building massing can be used to frame public spaces, step down to adjacent uses, and provide architectural variety. It is generally more interesting to see multiple buildings with a variety of heights and massing rather than a uniform large building block.



Example photo illustrating a building with massing that creates architectural variety.

WEST CARSON TOD SPECIFIC PLAN [ 126]



Example photo illustrating a building façade with a distinct base and varying treatment to breakup building mass.



Example photo illustrating a building with a highlighted entryway.

- »» Building design shall avoid sprawling, monotonous façades, long straight-line building fronts, box shapes, and lackluster exterior treatments.
- »» For single-family residential, entrances and windows, not garages, should be the dominant elements of the front façades. Window and door placement, size, material, and style shall help define a building's architectural style.
- »» Multiple buildings on the same site shall be designed and grouped, to the extent possible, to provide a cohesive, visual relationship among buildings, while at the same time provide for pedestrian plazas, open space, and views.
- »» Massing breaks, such as entry courts and stepped-back corners, are required to promote visibility and allow block transparency.
- »» Buildings shall reflect the human scale both vertically and horizontally using inset windows, prominent rooflines, articulation, and highlighted entryways.
- »» A variety of roof forms and heights can be used to alleviate the overall mass of the building and add to its aesthetic quality. Roof forms shall match the overall architectural style of the building.

# 3.6.2.5 Façades

Façade generally refers to a building's external wall that faces a public street or open space. The design and composition of façades involves the arrangement of architectural elements, such as doors, windows, balconies, caps, and pilasters, on the walls of buildings. The façade and ground floor of a building are the most visible components seen by pedestrians, bicyclists, and motorists.

- »» Building façades shall be well defined with a distinct base, body, and roof or parapet.
- »» Façade elements such as materials, textures, patterns, colors, and detailing shall be used to lessen the perceived mass of largerbuildings.

- »» The highest level of architectural detailing should be focused along the building's ground-floor façade or any area visible from the public realm.
- »» Along major corridors such as Vermont Avenue and Carson Street, breaks in the street wall should be restricted to activate the pedestrian realm.

# 3.6.2.6 Awnings, Canopies, and Marquees

Encroachments such as awnings, canopies, and marquees are encouraged but shall be well designed and proportioned so they do not adversely impact the sidewalk environment. Canopies and awnings are encouraged along all retail street frontages.

- »» The minimum vertical clearance between the ground or street level and the encroachment shall be eight-feet. In areas of zero setback, awnings, canopies, and marquees should not project more than two-thirds the width of the sidewalk, subject to the California Building Code. At least two-feet of clearance shall be maintained between the encroachment and the street curb line.
- »» Awnings or canopies that are designed to require ground support are prohibited on sidewalks. In areas where setbacks are required, awnings, canopies, and marquees should not project past the setback line.
- »» For awnings and canopies, the materials, shape, dimensions, rigidity, reflectance, color, lighting, and signage shall relate to the architectural design of the building.

# 3.6.2.7 Architectural Lighting

- »» Lighting shall enhance a building's form and enhance the pedestrian experience at night.
- »» Lighting shall not aim directly at the open sky or project offsite or onto adjacent uses.
- »» Architectural lighting shall highlight main building entrances and special architectural elements along the building façade.
- »» Secondary building entrances shall be properly lighted to maintain asafe environment.
- »» Internal and external storefront lighting shall be designed for ground-floor retail and restaurant spaces to augment the pedestrian space.
- »» Blinking, flashing, and oscillating lights are prohibited.



Example photo illustrating architectural detailing at the street level.



Example photo illustrating awnings and canopies that relate to the architectural design of the building.



Example photo illustrating architectural lighting that enhances the pedestrian experience.

WEST CARSON TOD SPECIFIC PLAN [ 128]



Example photo illustrating the use of color and material to create a modular façade.



Example photo illustrating the use of color and material that creates an interesting streetscape.



Example photo illustrating the use of colors and materials that are consistent with an overall architectural theme.

- »» Use warm white light where possible. Colored lights should be avoided and shall only be used if they are part of a comprehensive architectural lighting theme of commercial areas or establishments.
- "> Use automatic timers where feasible to maximize safety at night and conserve energy.

# 3.6.2.8 Colors and Materials

The colors and materials of buildings can effectively create a streetscape of interest when applied appropriately and in partnership with façade modulation. Quality materials not only last longer and wear better but preserve the quality of the public realm.

- »» Buildings shall use durable, high quality materials that can withstand weather and harsh external factors, are easy to maintain, and enhance the public realm. Where feasible, employ natural and local materials, including natural stone, brick, and precast concrete.
- »» Colors and materials should be consistent with the overall architectural theme and compatible with the adjacent landscape and development.
- »» In mixed-use projects, architectural style and materials can vary slightly to differentiate between residential and commercial portions of the project.
- »» All sides of a building shall be considered and should be finished appropriately to provide continuity. Backs of buildings may use more utilitarian materials provided they are compatible with the overall design.
- »» Material changes should not occur at corners; materials should continue for a minimum distance of four-feet around corners.
- >>> Use variation in materials and colors to distinguish form changes at entrances, different uses or tenants, and between stories. Rough-coated stucco shall be prohibited.
- »» Concrete and similar finishes can be used as long as they are finished and part of an overall architectural composition.

# 3.6.2.9 Windows, Doors, and Balconies

Windows, the main source of natural light and fresh air into buildings, should be designed to maximize the light that enters and to take advantage of natural ventilation.

- »» Clear glass should be used on the ground floor of non-residential buildings with minor obstructions. Windows on the ground floor facing streets shall constitute a minimum of 30 percent of the building façade, with minimal obstruction from signs or interior displays.
- "Eyes on the street" along major corridors shall be emphasized by placing balconies and bay windows along upper stories.
- »» For residential buildings, windows shall be of high quality and afford a shadow line as well as depth. This may be achieved through inset windows with an integral frame or insetting the window into the exterior wall.



Example photo illustrating a balcony on the upper story to provide "eyes on the street."

# 3.6.2.10 Roofs

- »» Roof style shall complement the overall architectural style of the building. A variety in planes, heights, and styles shall be used.
- »» Roof access shall be provided from the interior of the building and not through exterior ladders.
- »» Rooftop mechanical equipment shall be located below the highest vertical element of the building, and properly screened from publicview.
- »» Inclusion of green roofs that include living plants and growing medium on top of a typical roofing system are encouraged.

Example photo illustrating a roof style that complements the architecture and screens mechanical equipment.

# 3.6.2.11 Green/Sustainable Building Design

- »» Energy efficient, non-toxic, and recycled-content building materials shall be used whenever possible, such as EPA "Energy Star" labeled windows.
- »» Natural lighting shall be utilized where possible to maximize daylighting and reduce cooling and heating requirements.
- >>> Use materials that reduce the transfer of heat into and/or out of the building, such as cool roofs.
- »» Buildings and parking garages shall integrate sustainable design features, such as photovoltaic panels, cool roofs, grey water systems, and other features to reduce energy consumption.
- »» In new development, incorporate zero emission and electric vehicle charging stations in parking areas.



Example photo illustrating an electric vehicle charging station.

WEST CARSON TOD SPECIFIC PLAN [130]



Example photo illustrating landscaping in the public realm.



Example photo illustrating bio-filtration and bio-retention features integrated with landscaping.



Example photo illustrating landscaping used as a screening element.

>>> Where feasible, use recyclable and sustainable building materials in new development.

# 3.6.3 PUBLIC REALM DESIGN

# 3.6.3.1 Landscaping

In all zoning areas, all landscaping shall conform to the landscape standards contained in this Specific Plan or, for issues not addressed in the Specific Plan, Title 12 (Environmental Protection), Title 22 (Planning and Zoning), and Title 31 (Green Building Standards) of the County Code.

- »» All commonly owned property and landscaped setback areas, exclusive of structural improvements, shall be landscaped and maintained in a weed-free condition with a combination of trees, shrubs, and ground cover.
- »» Landscaping at intersections shall be designed to not restrict vehicular sight distance.
- »» Projects shall integrate drought-tolerant, native, and lowwater-use plants and grasses where possible.
- »» Permeable surfaces should be used where feasible, and lawns should be limited to areas that serve a functional purpose.
- »» Landscaping shall be used to highlight building façades; screen less attractive elements; add color, texture, and visual interest; provide shade; and define the spatial organization of the site.
- **>>>** Bio-filtration and bio-retention measures are encouraged to slow and treat stormwater runoff.
- »» Plant species and design shall avoid the creation of unsafe places hidden to the public.
- »» Landscaping requiring irrigation systems shall utilize highly efficient irrigation systems such as drip and bubbler irrigation and low-angle, low-flow spray heads.
- »» Inclusion of green roofs may contribute landscaping requirements.

# 3.6.3.2 Screening: Fences, Walls, and Gates

All provisions of the County Code shall apply to the construction of walls, fences, and hedges in the Specific Plan, with the exception of the following:

- »» If fencing is required for security reasons in the front yard, wrought-iron-style fences that do not obscure views are encouraged.
- »» The use of barbed wire, electrified fence, and chain-link fence in conjunction with any fence, wall, roof, or hedge is prohibited unless required by any law or regulation of the County, federal government, or agency thereof, as applicable.
- »» Walls and fences shall be constructed of durable materials and designed to complement the surrounding architecture.
- »» Defacement of walls and fences should be prevented through the use of trees, vines, and other landscaping.

# 3.6.3.3 Outdoor Lighting

- »» Lighting should be human scale and shall be located at all building entryways, parking areas, seating areas, transit stops, open space areas, and pedestrian paths.
- »» Lighting fixtures shall be compatible with the architectural style of surrounding buildings to reflect the character of the area.
- **>>>** Lighting shall be provided at intervals adequate for safety, while minimizing light spillage and glare onto adjacent uses.
- >>> Freestanding light fixtures shall be placed outside of pedestrian and bicycle pathways.
- »» Light fixtures shall provide a warm light and use energyefficient technology, such as solar-powered lighting.

# 3.6.4 SIGNAGE

»» All signage shall be consistent with Chapter 22.114 of Title 22.



Example photo illustrating outdoor lighting located at all building entryways.



Example photo illustrating outdoor lighting provided at regular intervals.

WEST CARSON TOD SPECIFIC PLAN [132]

# 3.6.5 SPECIALTREATMENTS: TRANSIT STATION AREAS & GATEWAYS

Key intersections and gateways require greater attention to detail due to their prominent locations and sensitive relationship to the public realm. Special attention to the treatment of buildings and the public realm at key locations can greatly enhance the character of the area and establish a unique sense of identity.

Key opportunity areas exist along major corridors and entrance points in the Specific Plan area—Vermont Avenue, Carson Street, Torrance Boulevard, 223rd Street, and Normandie Avenue.

- Orient and design buildings located at key gateways and intersections to emphasize the corner as a node of activity and architectural prominence. Solutions for developing projects that are of an exemplary quality at gateways or prominent intersections include:
  - >>> Tower elements as a prominent massing feature.
  - >>> Entry plazas on corner sites.
  - »» Distinct changes in the building volume at the primary entry.
  - >>> Prominent landscape features, such as tall trees.
  - >>> Unique building lighting for nighttime effect.
  - »» Public art installations that reinforce a theme reflective of the community.
- Buildings should serve as iconic representations of the community character.
- Trademark buildings (franchise architecture) shall be prohibited if they are not consistent with other design principles established in the standards and guidelines herein.

# 

MOBILITY AND PUBLIC REALM

# INTRODUCTION

The West Carson Mobility and Public Realm Strategy describes the circulation improvements needed to support transit oriented development within the Specific Plan area. A key component of the Specific Plan is the transformation of the current circulation network, which largely supports vehicular travel, to a network that places a higher priority on the principles of complete streets and multimodal design. The strategies set forth in this document are intended to provide a framework for establishing and maintaining a sustainable circulation network that supports both motorized and non-motorized modes of transportation together in an integrated system.

# **GOALS AND POLICIES**

The following goals and policies set the framework for the mobility and public realm strategy of West Carson. They serve as guidelines and provide direction for future decision-making and development activities. The goals and polices identified in this section were derived from input received from community members, stakeholders, and County staff during the community engagement process and County Task Force meetings. The following lists the major mobility goals and policies for the Specific Plan.

- Goal 1: Provide and maintain a comprehensive circulation system that improves accessibility to transit, connections within the community, and the safe and efficient movement of all users of the roadway.
  - >>> Policy 1.1: Implement complete streets designs that contribute to a multi-modal transportation system.
  - »» Policy 1.2: Ensure that roadway improvements allow for easier, safer, and more efficient transit operations, as well as improved passenger safety and accessibility.
  - »» Policy 1.3: Consult with local jurisdictions to provide attractive and convenient bus stops, including shade/ weather protection, seats, transit information, and bus shelters where appropriate.
  - »» Policy 1.4: Consider the interactions between bus and bicyclists and design bus stops that will help minimize conflicts.
- **Goal 2:** Provide safe, connected, and accessible bikeway and pedestrian network.
  - »» Policy 2.1: Establish a connected pedestrian and bicycle network that links Metro's Silver Line Station, Harbor-UCLA Medical Center, residential neighborhoods, local schools, and retail corridors.

- »» Policy 2.2: Complete bicycle infrastructure improvements that close gaps in the County's Bicycle Master Plan and those providing connections to adjacent communities to enhance regional connectivity.
- »» Policy 2.3: Identify opportunities to create dedicated bicycle lanes and pedestrian sidewalks that connect the neighborhood and commercial areas to community services.
- »» Policy 2.4: Establish and maintain attractive and functional sidewalks that maximize accessibility, enhance the pedestrian environment, and foster social interaction.
- »» Policy 2.5: Design bicycle and pedestrian infrastructure in accordance with federal, State, and local design standards, including ADA accessibility standards.
- Goal 3: Provide and maintain attractive mobility corridors that promote livability and sustainability.
  - »» Policy 3.1: Implement streetscape features such as street lighting, street trees, landscaping, and wayfinding to create safer and attractive corridors.
  - »» Policy 3.2: Integrate pedestrian amenities, such as benches and public art to transform the streetscape and create public space.
  - »» Policy 3.3: Identify new opportunities to incorporate public park and open space improvements within the area that provide small-scale, but well-designed outdoor areas for unstructured play and socializing.
- Goal 4: Promote efficient use of parking resources and support programs that attempt to induce mode shifts from single auto occupancy travel to transit, rideshare, bicycle, or pedestrian travel.
  - »» Policy 4.1: Utilize shared parking where possible and establish guidelines and standards to optimize parking supply.
  - »» Policy 4.2: Encourage and allow shared parking for new development in lieu of the provision of off-street parking spaces.

WEST CARSON TOD SPECIFIC PLAN [ 136]

# STREET NETWORK

The Specific Plan provides guidance for the design of a comprehensive and context sensitive street network as shown in Figure 4.1 Street Network, to connect the West Carson community. Much of the street network within the Specific Plan area will remain the same to support new development and growth within the area, however some streetscape improvements are proposed along key arterials within the Specific Plan area. These improvements are intended to transform the existing auto-oriented streetscape into a more sustainable and multi-modal design. The Specific Plan's roadway and circulation network plans are described below.

# **TORRANCE BOULEVARD**

# **Existing Conditions**

Torrance Boulevard is classified as a Secondary Highway on the County's Highway Plan and runs east and west at the northern edge of the Specific Plan boundary. The corridor currently meets the minimum width right-of-way standards for a Secondary Highway classification as set forth in the General Plan, which is 80-feet. The corridor is surrounded mostly by residential land use with some light industrial and general commercial use. The posted speed limit is 35 miles per hour. Within the project area, the roadway consists of two travel lanes in each direction with a dedicated auxiliary lane in the center. On-street parking is not permitted along the corridor within the project area. Torrance Transit operates a local bus line along a short segment of the corridor.

# Vision

Torrance Boulevard's role as a key corridor connecting neighborhoods and communities within West Carson should be reinforced and enhanced through the provision of a well-connected network of high quality pedestrian and bicycle infrastructure. Wider sidewalks with pedestrian amenities, such as street trees, landscaping, and lighting should be considered to enhance safety and the overall pedestrian environment. Bicycle facilities and amenities should be installed to improve connections to the greater bikeway network, promote active modes of transportation, and to provide first-and-last mile strategies to transit.

# Plan Strategy

Consistent with the County's Bicycle Master Plan, the Specific Plan proposes the addition of Class II bicycle facilities along Torrance Boulevard to improve connections to the regional bikeway

network, which includes the proposed 208th Street multi-use path and the Dominguez Channel located in the neighboring City of Carson. The Specific Plan also encourages the provision of community facilities, such as community centers, community gardens, and libraries, as well as enhancements to the pedestrian environment such as landscaping, street trees, and lighting to encourage more pedestrian activity and social interactions.

# **VERMONT AVENUE**

# **Existing Conditions**

Vermont Avenue is classified as a Major Highway on the County Highway Plan and runs north and south within the Specific Plan boundary. The corridor currently meets the minimum width right-of- way standards for a Major Highway classification as set forth in the General Plan, which is 100-feet. The corridor is surrounded by a variety of land uses including residential, mixed use, light industrial, and public space. The posted speed limit is 40miles per hour. Within the project area, the roadway consists of two travel lanes in each direction with a dedicated auxiliary lane in the center. Class II striped bike lanes also exist in each direction within the project area. On-street parking is permitted along much, but not all of the corridor within the project area. Torrance Transit and Metro operate bus lines along the corridor.

# Vision

Vermont Avenue serves as a primary transit corridor within West Carson, with multiple bus routes from various local transit agencies traversing through the corridor. Vermont Avenue's role as a key transit corridor should be reinforced and enhanced through the provision of high quality transit stop amenities and pedestrian infrastructure, landscaping, lighting, as well as streetscape improvements that will support high levels of pedestrian activity and improve accessibility to the area's rich transit network.

# Plan Strategy

The Specific Plan introduces mixed-use and higher density residential development along Vermont Avenue to activate the corridor and encourage more pedestrian activity. The Specific Plan will also introduce streetscape improvements including a striped buffer between existing Class II bicycle facilities and on-street parking to improve bicycling safety and landscaped medians to improve overall aesthetics along the corridor.

WEST CARSON TOD SPECIFIC PLAN [ 138]

# NORMANDIE AVENUE

# **Existing Conditions**

Normandie Avenue is classified as a Secondary Highway on the County Highway Plan and runs north and south within the Specific Plan boundary. The corridor currently does not meet the minimum width right-of-way standards for a Secondary Highway classification as set forth in the General Plan, which is 80-feet. The roadway is located entirely within the City of Los Angeles and is not maintained by Public Works. The corridor is surrounded by a variety of land uses including residential, mixed use, and public space. The posted speed limit is 35 miles per hour. Within the project area, the roadway consists of two travel lanes in each direction with a dedicated auxiliary lane in the center. On-street parking is permitted along much, but not all of the corridor within the project area. Gardena Municipal and Torrance Transit operate bus lines along the corridor.

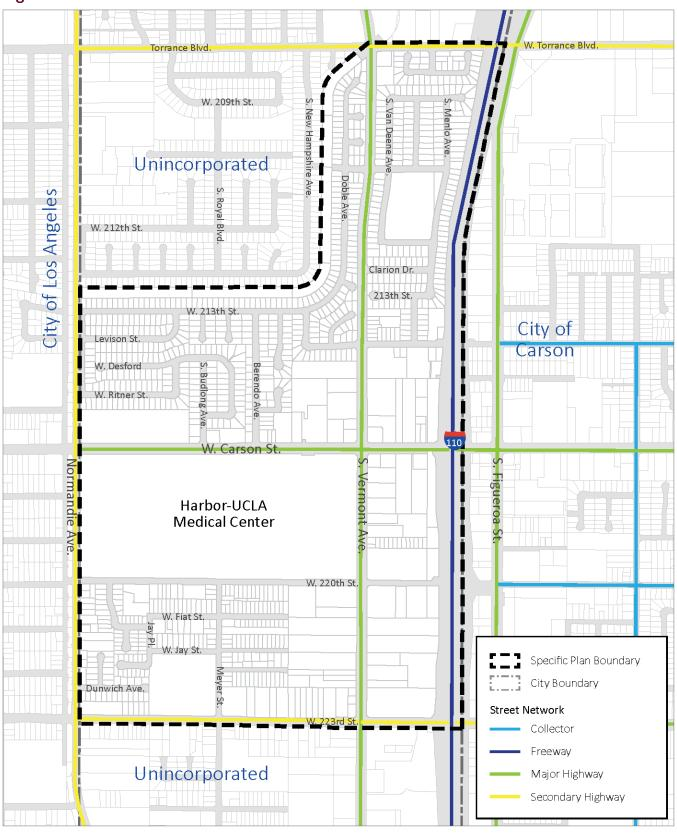
# Vision

Normandie Avenue is a major roadway connector throughout the Specific Plan area as well as throughout the local region. Normandie Avenue is a key point of access to the West Carson area and the Harbor-UCLA Medical Center, with several bus routes from multiple transit agencies servicing the corridor. Its role as a key corridor should be reinforced and enhanced through the provision of streetscape improvements, transit amenities, and a well-connected network of high quality pedestrian and bicycle infrastructure.


# Plan Strategy

The Specific Plan proposes wider sidewalks along Normandie Avenue to accommodate high levels of pedestrian activity generated from the Harbor-UCLA Medical Center and the adjacent proposed mixed-use land use. The Specific Plan also introduces a Class II bicycle facility along Normandie Avenue to improve connections to the greater regional bikeway network.

Figure 4.1 Street Network



WEST CARSON TOD SPECIFIC PLAN [140]



condition of Carson Street.

# CARSON STREET

# **Existing Conditions**

Carson Street is a Major Highway that runs east and west within the Specific Plan boundary. The corridor currently meets the minimum width right-of-way standards for a Major Highway classification as set forth in the General Plan, which is 100-feet. The posted speed limit is 35 miles per hour. Within the Specific Plan area, the roadway consists of two travel lanes in each direction with a dedicated auxiliary lane in the center. On-street parking is permitted along much of the corridor. Torrance Transit and Metro operate bus lines along the corridor.

# Vision

Carson Street is a gateway to the Specific Plan area and serves as a primary roadway connector to the Harbor-UCLA Medical Center. The Specific Plan emphasizes a more livable and sustainable Carson Street with more mixed-use development opportunities, enhanced pedestrian and bicycle infrastructure, and a focus on a multi-modal approach to circulation for the area.

# Plan Strategy

The Specific Plan proposes mixed-use and higher density development along and adjacent to Carson Street to lay the foundation for a more livable and sustainable corridor that works to improve air quality, traffic congestion, and mobility. The Specific Plan introduces wider sidewalks, landscaping, street trees, reduced on-street parking, striped buffers between existing bicycle facilities and vehicular traffic, and a multi-use pathway to support active modes of transportation. The Specific Plan also encourages the provision of transit amenities, such as shelters, benches, lighting, wayfinding, service route maps and information, and streetscape improvements that focus on facilitating the safe and efficient movement of transit.

# 223RD STREET

# **Existing Conditions**

223rd Street is a Secondary Highway that runs east and west within the Specific Plan boundary. The corridor meets the minimum width right-of-way standards set forth in the County Code, which requires various right-of-way widths ranging from 80-feet to 100-feet depending on the location. The corridor is surrounded by a variety of land uses including residential, general commercial, light industrial, and public space. The posted speed limit is 25 miles per hour between Normandie Avenue and Vermont Avenue and 35 miles per hour east of Vermont Avenue. Within the project area, the roadway consists of two travel lanes in each direction. On-street parking is permitted along much of the corridor.



# Vision

The Specific Plan transforms the existing auto-oriented design of 223rd Street to a more multi-modal streetscape, incorporating the principles of complete streets into its design with the provision of bicycle facilities, pedestrian amenities, and traffic calming methods to improve safety.

# Plan Strategy

Consistent with the County's Bicycle Master Plan and recent efforts to secure grant funding for active transportation projects, the Specific Plan introduces both a Class II and a Class III bicycle facility along various segments of the corridor to improve connectivity to the regional bikeway network. The proposed bicycle facilities are also intended to provide first-last mile solutions to transit within the West Carson area.

WEST CARSON TOD SPECIFIC PLAN [142]

# TRANSIT CIRCULATION

A key component of the Specific Plan is to improve accessibility to the existing transit system and the overall transit experience, which encompasses more than the transit ride itself, but also includes getting to and from a transit stop and the rider's experience waiting for transit. The following section describes transit circulation within the study area and identifies strategies to improve transit access and the overall transit experience.

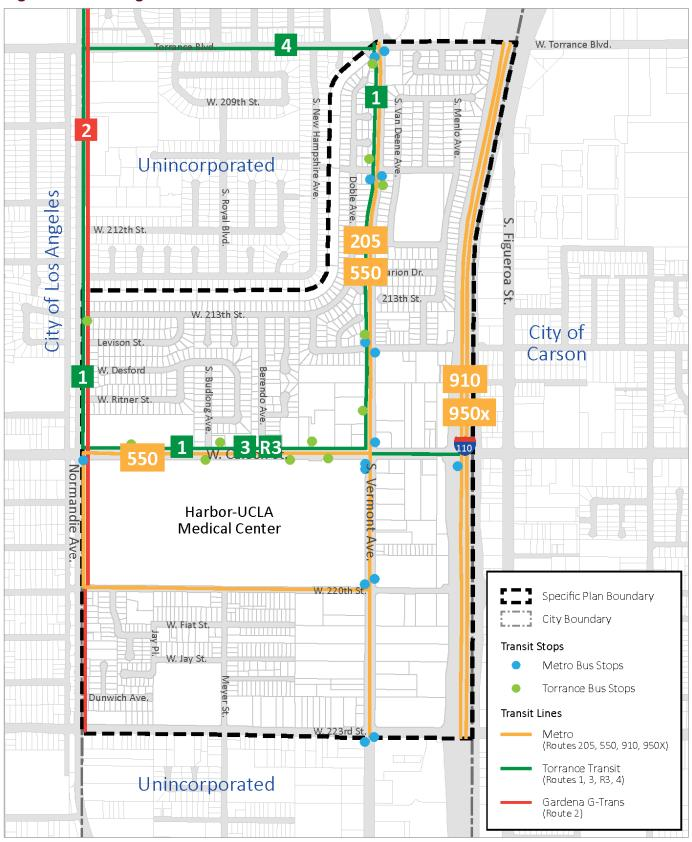
# LOCAL BUS SERVICES

The Specific Plan area encompasses a rich transit network that is serviced by three local transit agencies which includes Metro, Torrance Transit, and Gardena Municipal. As illustrated in Figure 4.2, a total of eight local bus routes traverse throughout the Specific Plan area on primary transit corridors that include Normandie Avenue, Vermont Avenue, Carson Street, and 220th Street. Of these streets, Normandie Avenue, Vermont Avenue, Carson Street, as well as 223rd Street have been identified as streets with completed Traffic Signal Synchronization Programs (TSSP), which help to prioritize the movement of transit vehicles.

The local bus routes identified in Figure 4.2 not only provide service within the West Carson community, but also serve as feeder routes to the Metro Silver Line, located along the Interstate 110 freeway. The Silver Line provides key connections between Downtown Los Angeles and the South Bay communities.

The Specific Plan recommends coordinating operating schedules between local feeder bus routes and the Silver Line to improve overall transit service. Schedule improvements such as minimizing passenger wait times between transfers can help improve efficiency and consequently encourage more transit ridership. Recommended improvements include improvements to bus route arrival/departure times, frequency, and the relocation of bus stops to allow for better connection timing to the Silver Line stop. Local transit agencies should collaborate to ensure service hours for routes improve transit connectivity and the efficiency of multi-operator transit trips.

Figure 4.2 Existing Transit Network



WEST CARSON TOD SPECIFIC PLAN [144]

# **BUS AND BIKE INTERFACE**

The Specific Plan also acknowledges that alternative modes of transportation. such as transit and bicycling complementary modes and must often interact with one another on urban and suburban streets. The coexistence between buses and bikes on roadways, however, can present significant challenges due to differences in size, average speed, and stopping patterns. Conflicts often arise as bicyclists must share the right-hand lane and curb with stopping buses. To minimize these types of conflicts, the Specific Plan encourages the exploration of alternative bus stop designs outside of the conventional curbside stops. One such design includes creating a short bike channel that diverts bicycle traffic behind transit stops as depicted in Figure 4.3. Additional analysis should be conducted to determine feasibility and to evaluate design effectiveness.

Bike Lane

Passenger Waiting Area

Bike Lane

Figure 4.3 Floating Bus Stop And Bike Channel Design

# TRANSIT ACCESS, COMFORT AND SAFETY

 A key element impacting the overall transit experience includes the safety and comfort of the transit stop environment. An individuals' perception of safety and comfort walking to and from a transit station as well as waiting for transit will impact their decision to use public transit. The Specific Plan proposes the following improvements to safety and comfort for the Carson Street stop.

## Transit Stop Relocation Along the Interstate 110

The existing Interstate 110 Carson Street transit stop, which services Metro's Silver Line, is accessed by patrons via stairways and elevators from the Carson Street overpass. The stop's location directly below the Carson Street overpass and along the Interstate 110 freeway contributes to its low levels of perceived safety. Although lighting exists at the transit stop, the stop lacks a sense of transparency, or the degree to which an individual can see or perceive what lies beyond the edge of a street or public space to feel safe. Additionally, high travel speeds along the freeway also impact perceived safety as the existing stop fronts the Interstate 110 freeway. These factors likely contribute to the low utilization of the existing station.

To improve transit access and safety, the Specific Plan proposes to move the existing transit stop from below the Carson Street overpass to a new location along the Interstate 110 freeway. Relocating the stop from underneath the overpass would enhance visibility of waiting transit patrons and improve safety. An example of this configuration is illustrated in Figure 4.4.





## Freeway Underpass and Overpass Enhancements

Because the Interstate-110 freeway forms the eastern boundary of the Specific Plan area, freeway underpass and overpass enhancements are key in improving safety and comfort for the residents and visitors of West Carson. The Specific Plan recommends incorporating visually-engaging elements at freeway crossings to make a friendlier street and transportation users pull active along the pathway. Incorporating public art along the Interstate-110 overpass or underpass can also help engage pedestrians and bicyclists by giving them compelling things to look at.

The pedestrian experience and safety along the overpass can also be improved by installing special paving and bollards along curb edges. These features help to improve safety for pedestrians with visual impairments and provide a valuable cue separating the sidewalk from the roadway and vehicular traffic

#### **Transit Amenities**

Transit stop amenities work to improve operations, ridership levels, and the overall transit experience. Amenities can include shelters, improved plaza areas, benches, lighting, transit information, bicycle racks, and public art. Well-designed transit stops can improve patron comfort and convenience and attract new riders. Installation of transit stop amenities should be done in consultation with the local transit agencies servicing the area, which includes Metro, Torrance Transit, and Gardena Municipal. Figure 4.26 Pocket Park Concept at the Caltrans Park-n-Ride lot at Carson Street and Interstate-110, is another recommendation for improving transit amenities and safety near the Carson Street Station. These improvements would require coordination with Caltrans, the owner of the parcel.

Bus shelters play an important role in transit operations. They provide patrons shelter from varying weather conditions and provide a place to rest and wait. Bus shelters should provide other amenities such as benches, stop ID, route information, and lighting. Additionally, shelter placement should not obstruct the loading and unloading of passengers or the pedestrian pathway.

Transit information is also an important amenity at transit stops. Whenever possible, transit stops should include information on service routes and schedules, as well as local area maps and wayfinding information. Providing transit information at stops allow patrons to determine whether they are waiting at the correct stop and where they need to go once they arrive at their stop. Ideally, real-time arrival information should also be included whenever possible to improve transit reliability and encourage transit usage.

## FIRST-LAST MILE STRATEGIES

In 2014, Metro approved its First Last Mile Strategic Plan, which identifies design strategies to improve active transportation access and connections to public transit. The Specific Plan recognizes that station access is a key element in successful TOD station area planning and identifies strategies that focuses on improving accessibility during the first and last miles of a transit rider's journey. These strategies include streetscape improvements, bicycle and pedestrian infrastructure improvements, as well as signage and wayfinding improvements.

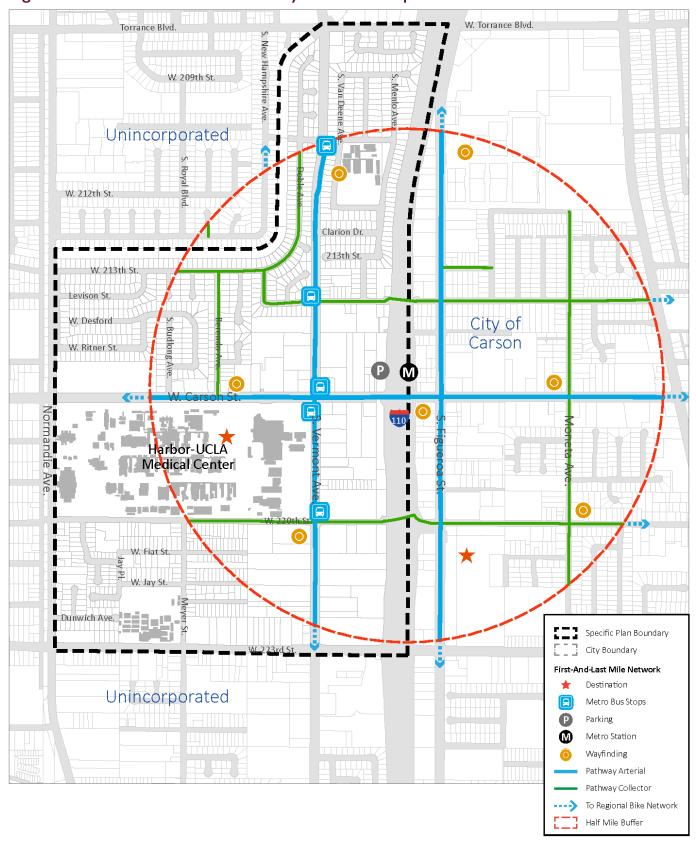
#### **PATHWAYS**

The Metro Pathways concept established in Metro's First-Last Mile Strategic Plan includes a hierarchy of pathways that extend to and from a transit station and is designed to support active modes of transportation. These pathways take into consideration the existing street network, key destinations, feeder transit services, existing and planned infrastructure, existing bike and pedestrian volumes, and surrounding land uses to design a physical active transportation network that improves transit station access. The Metro Pathways concept is comprised of two types of pathways, pathway arterials and pathway collectors. Pathway arterials serve as the main branches of the network, while pathway collectors serve as feeder routes. Figure 4.5 illustrates the proposed Metro Pathway network and includes pathway arterials, pathway collectors, existing Metro bus stops, key destinations, and suggested areas for wayfinding signage.

## Pathway Arterials

Pathway arterials are primary routes that extend from stations and support maximum throughput activity for active transportation users. They are designed to accommodate high levels of active transportation and a broad range of users. They typically include design treatments such as separated active transportation lanes, signal and crossing improvements, wayfinding, and plug-in components (i.e. bike share). Pathway arterials should typically radiate out from a station portal in at least four directions, and extend out at a minimum of one-half mile from the station to an upper limit of three miles from the station. Pathway arterials should also integrate the regional bikeway network at opportune points beyond the one-half mile access shed. As illustrated in Figure 4.5, pathway arterials surrounding the Carson Street station include Carson Street, Vermont Avenue, and Figueroa Street.

Figure 4.5 First And Last Mile Pathway Network Map



## Pathway Collectors

Pathway collectors are routes within the station area that both feed into pathway arterials and support crossing movements and general station area permeability. They work to reduce travel distances for non-motorized users by focusing on the provision of efficient access to pathway arterials. Pathway collectors include streets and routes located within the one-half mile access shed of a transit station and streets that feed into the main branch lines or pathway arterials. They typically include design considerations that improve intersection and mid-block crossings. As illustrated in Figure 4.5, pathway collectors surrounding the Carson Street station include 213th Street, 214th Street, 220th Street, Moneta Avenue, and Berendo Avenue.

#### STREETSCAPE IMPROVEMENTS

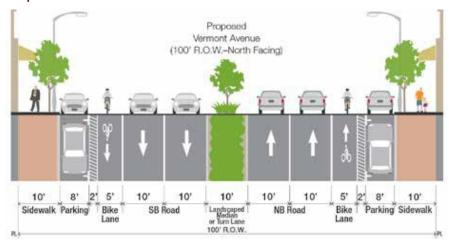
The Specific Plan recognizes the role that the built environment and street design plays on a community's health and wellness. Well-designed streets can provide safer and more attractive settings for people to walk and bike, as well as to encourage more transit use. The Specific Plan focuses on laying the foundation for a more unified network of streets that promote multi-modal circulation as well as the safe and efficient movement of motorized and non- motorized modes of transportation. The Specific Plan proposes the following streetscape improvements to promote more livable and sustainable streets. More detailed landscape and hardscape design recommendations are included in the Public Realm Design and Park Design section below.

WEST CARSON TOD SPECIFIC PLAN [150]

#### Vermont Avenue

Vermont Avenue serves as a pathway arterial connecting the Street transit stop. Proposed streetscape improvements for Vermont Avenue are illustrated in Figure 4.6. The improvements are intended to enhance and promote multi-modal activity along the corridor as well as to support its role as a pathway arterial with high levels of non-motorized activity. Streetscape improvements include a Class II bicvcle facility with striped buffer between on-street parking to enhance safety, street trees, lighting, reduced travel lane widths, and a landscaped median to improve visual aesthetics along the corridor. The Specific Plan also recommends the installation of wayfinding signage along the corridor to improve navigation to the transit stop.

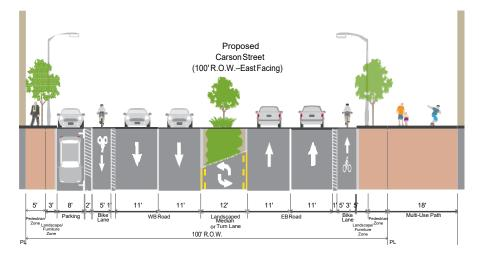
Figure 4.6 Proposed Vermont Avenue Streetscape Improvements



#### Carson Street

Similar to Vermont Avenue. Carson Street also serves as a pathway arterial connecting the Carson Street transit stop and serves as a primary transit corridor with several local bus routes traversing the corridor. Carson Street's role as a pathway arterial and transit corridor solidifies the need for a multi-modal streetscape design that prioritizes the safe and efficient movement of multiple modes of transportation. Streetscape improvements to Carson Street are illustrated in Figure 4.7 and include wider sidewalks, Class II bicycle facilities with striped buffers, reduced travel lane widths, landscaped medians street trees, lighting, and a multi-use path along the south side of Carson Street. The Class II bicycle facilities proposed in this Specific Plan are consistent with existing County street improvement plans. The County was recently awarded grant funding from the California Caltrans Active Transportation Program (ATP) to install a 0.5 mile bicycle facility along Carson Street between Normandie Avenue and Vermont Avenue. The new bikeway is intended to improve connections to existing facilities and the regional bikeway network and support Metro's First-Last Mile Strategic Plan.

Figure 4.7 Proposed Carson Street Streetscape Improvements



WEST CARSON TOD SPECIFIC PLAN [152]

## Figure 4.8 Green-backed Sharrows





Possible treatment options for green-backed sharrows.

#### 223rd Street

223rd Street is classified as a Secondary Highway under the County's Highway Master Plan. Proposed streetscape improvements for the 82-foot right-of-way segment of the corridor between Normandie Avenue and Vermont Avenue are These improvements include illustrated in Figure 4.9. incorporating a Class III bicycle facility along the roadway to improve connectivity with the greater regional bikeway The bicycle facility will incorporate green-backed sharrows to provide high visibility and send a strong signal to bicyclists as to where they should ride as well as to help alert motorists of their presence. Examples of green-backed sharrows provided in Figure 4.8. Streetscape are improvements also include improved landscaping and street trees.

Streetscape improvements for the 100-foot right-of-way segment of the corridor between Vermont Avenue and the city boundary for the City of Carson are illustrated in Figure 4.10. These improvements include reduced travel lane widths, the provision of on-street parking along the westbound portion of the corridor, and the introduction of a Class II bicycle facility in each direction with striped buffers. These proposed improvements are intended to support the Specific Plan's vision of transforming the existing auto-oriented design of 223rd Street to a more multi-modal streetscape.

Figure 4.9 Proposed 223Rd Street 82'-Row Streetscape Improvements

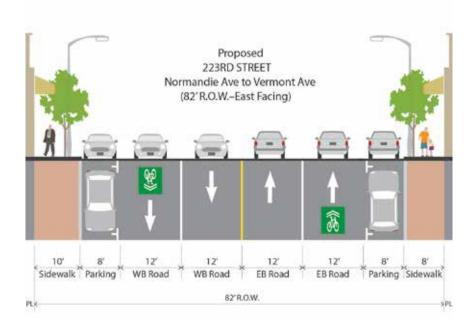




Figure 4.10 Proposed 223<sup>Rd</sup> Street 100'-Row Streetscape Improvements

#### 220th Street

220th Street serves as a pathway collector and provides connections to the Vermont Avenue and Figueroa Street pathway arterials. As a pathway collector, 220th Street is intended to support crossing movements and moderate levels of activity for active transportation users. Streetscape improvements to the segment of 220th Street adjacent to the Harbor-UCLA Medical Center are illustrated in Figure 4.11 Proposed improvements include relocating the exterior fence surrounding the medical center behind the existing culvert and covering the culvert to support an expanded pedestrian pathway and landscaping. Improvements to the remaining segment of 220th Street are illustrated in Figure 4.12 and include Class III bicycle facilities, street trees, lighting, and wider sidewalks.

In addition to the proposed streetscape improvements, the Specific Plan recommends improvements to the existing 220th Street pedestrian bridge. The pedestrian bridge crosses over the Interstate 110 freeway and is accessed via a walkway at 220th Street. The existing bridge has low levels of visibility and poor lighting conditions, which adversely impacts safety and contributes to the bridge's low levels of utility. The Specific Plan proposes to improve safety at the bridge by incorporating overhead lighting as well as lighting along the proposed handrails. The Plan also focuses on enhancing the visual aesthetics of the bridge by introducing a painted walkway, painted support poles, and a mural to help deter and camouflage graffiti. These proposed improvements are illustrated in Figure 4.13.

WEST CARSON TOD SPECIFIC PLAN [154]

Proposed
220TH STREET
Harbor – UCLA Medical Center
(60' R.O.W.–East Facing)

Esoting Colore

10' 10' 8' 8' 12' 12' 8' 12'
Frontage Zone Sidewalk Landscape Parking WB Road EB Road Parking Sidewalk
Flood Control Property

Figure 4.11: Proposed 220th Street Streetscape Improvements (Harbor-UCLA Medical Center)

Figure 4.12: Proposed 220th Street Streetscape Improvements

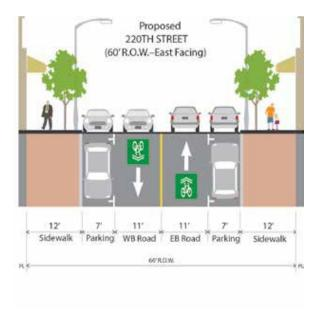



Figure 4.13: Proposed 220th Street Pedestrian Bridge Improvements





Before and after renderings of the 220th Street pedestrian bridge.

WEST CARSON TOD SPECIFIC PLAN [ 156]

#### Normandie Avenue

Similar to Vermont Avenue and Carson Street, Normandie Avenue also serves as a pathway arterial connecting the Carson Street transit stop. Due to right-of-way constraints, only the pedestrian sidewalk along the east side of Normandie Avenue lies within the County's jurisdiction. The remaining section lies within the City of Los Angeles' right-of-way. Streetscape improvements to Normandie Avenue include improved landscaping to enhance the pedestrian environment as illustrated in Figure 4.14.

Figure 4.14: Proposed Normandie Avenue Streetscape Improvements



# PUBLIC REALM DESIGN AND PARK STRATEGIES

One of the most important components of place-making is thoughtful urban design that employs buildings, open space, and landscaping to create engaging and comfortable outdoor places for residents, visitors, and workers of an area. Places such as sidewalks and parkways, multi- purpose trails, parks, plazas, and squares should be linked to each other and to the larger community. This interconnected pattern creates a range of valuable venues that accommodate a full spectrum of urban, commercial, and family-oriented activities.

This section identifies recommendations for change in the public realm, including pedestrian circulation, new small park opportunities, a landscape plan for major roads, and the creation of a transit plaza for riders using Metro's Carson Station. It is important to note that as the Harbor-UCLA Medical Center Master Plan gets implemented overtime, there will be significant improvements in terms of landscaping, fencing, pedestrian paths, lighting, seating, and public art that will significantly upgrade the public realm along the edges of the campus. The landscape design plan for this Specific Plan is intended to be integrated with and complement the medical campus.

The recommended strategies can improve the public realm and park network by utilizing public land/streets and pedestrian connections to bring park and open space amenities within reasonable walking distance for residents. Key components of this strategy include:

- The creation of new open space amenities in tandem with new development. The development regulations for this Specific Plan include detailed requirements for the provision and design of usable open space.
- Requiring new development to have an engaging relationship to public streets, with requirements for how building entrances are designed, front setbacks are designed, and requiring parking to be located to the rear or side of buildings.
- Maximizing visibility and promoting safety of existing and new plaza areas, transit stops, pedestrian bridges, and park areas.
- Transforming vacant or publicly-owned lots, drainage channels, and cul-de-sacs into pocket parks and pathways.
- Improving the sidewalk and parkway systems on the arterial roadways, with the addition of street trees and parkway plantings, street furniture, enhanced street crossings, bus stop improvements, and pedestrian lighting where needed.

WEST CARSON TOD SPECIFIC PLAN [ 158]

 Enhancing pedestrian crossings with improved marked crosswalks, providing pedestrian safety islands and curb extensions where feasible, and other techniques.

#### PEDESTRIAN ENVIRONMENT

## Sidewalk Hierarchy

The quality of the pedestrian environment often impacts a person's decision to walk or drive to an area. Adequate pedestrian infrastructure, together with appropriate land use designations, can help to activate corridors and promote pedestrian activity. This section discusses some of the existing opportunities to improve the pedestrian environment within West Carson and to reinforce the area as a TOD district.

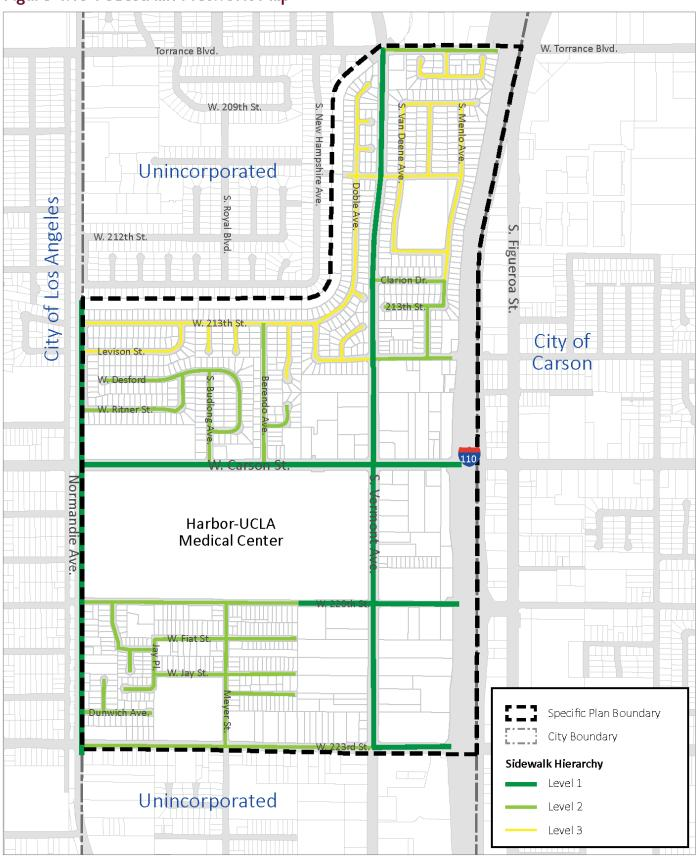
Sidewalks shall be recognized not as a pedestrian amenity, but as the back bone of West Carson's pedestrian network. Sidewalks present inventive opportunities to transform streets into public spaces.

Although sidewalks exist along major streets within the Specific Plan area, most sidewalks are narrow in width and do not support high levels of pedestrian activity. The Specific Plan proposes a sidewalk hierarchy to establish a physical framework for sidewalk design. The sidewalk hierarchy is intended to facilitate the most appropriate allocation of space that encourages people to walk as a part of their everyday routine.

The sidewalk hierarchy is composed of three levels: Level 1, Level 2, and Level 3 as shown in Figure 4.15 Pedestrian Network Map. Each level varies in its allocation of space amongst the frontage zone, pedestrian zone, furniture zone, and curb zone, which are defined as follows:

• Frontage Zone: The frontage zone encompasses the area of the sidewalk that separates pedestrians from the property line or building/store fronts. The frontages zone typically provides space for outdoor seating, store entrances, street vendors, and provides a buffer for pedestrians from opening doors and other architectural elements. There are a variety of frontage types that define how buildings are accessed and how private property interfaces with the sidewalk. Requirements for frontage types on key streets within the Specific Plan area are included in Chapter 3.

Figure 4.15 Pedestrian Network Map



WEST CARSON TOD SPECIFIC PLAN [160]

• Pedestrian Zone: The pedestrian zone is the area of the sidewalk that is specifically reserved for pedestrian travel. It should be free of obstacles, well-lit, and functional in all weather conditions. Street furniture, plantings, outdoor seating, utility boxes, and other elements should not protrude into the pedestrian zone. Additionally, the surface quality of the pedestrian zone is of key importance and should be smooth, stable, and slip resistant, with minimal gaps and rough surfaces.

- Furniture Zone: The furniture zone is the area of the sidewalk between the pedestrian zone and the street curb. The furniture zone provides space for utilities, such as traffic poles and fire hydrants, as well as amenities, such as benches, bus shelters, and street trees. Items placed in this zone shall be strategically located so not to obstruct sight lines, prevent damage from vehicles on the street, and to allow for access to and from parked cars.
- Curb Zone: The curb zone is the first six inches of sidewalk area immediately adjacent to the roadway. The curb zone discourages motor vehicles from driving onto the sidewalk, prevents excess water from collecting onto the sidewalk, and provides a valuable cue that separates the sidewalk from the roadway and vehiculartraffic.

Each level within the hierarchy is designed to support varying levels of pedestrian activity. Locations of each level corresponds with the locations of the various pathways in the Metro Pathways hierarchy. For instance, Level 1 sidewalks, which are the widest sidewalks, should be located along pathway arterials to accommodate high levels of pedestrian activity. Level 2 sidewalks should be located along pathway collectors to accommodate moderate levels of pedestrian activity, while Level 3 sidewalks should be reserved for low-density residential streets. The various levels of the sidewalk hierarchy are defined as follows:

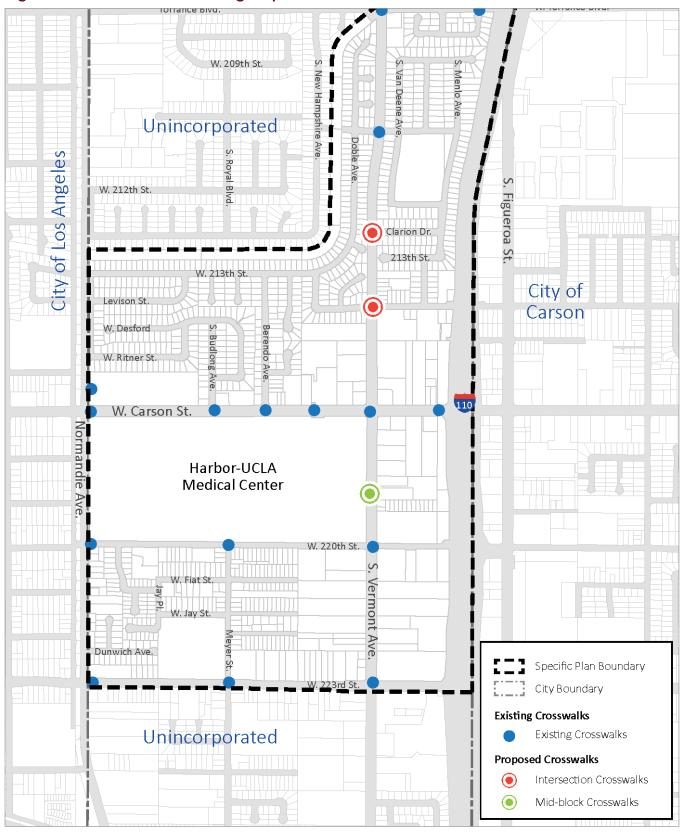
• Level 1: Level 1 sidewalks are the widest sidewalks within the hierarchy and should have a minimum width of 10-feet to support high pedestrian volumes and to accommodate the street trees, benches, outdoor seating, and other amenities. Level 1 sidewalks should be located along pathway arterials and areas with higher density, mixed-use, or commercial land use development. Space allocation for Level 1 sidewalks should favor the pedestrian and frontage zone to provide adequate passing space between pedestrians and to accommodate for store-front amenities such as outdoor seating within commercial or mixed-use zones. Examples of a Level 1 sidewalk can be seen in the Vermont Avenue and Carson Street streetscape improvements illustrated in Figures 4.6 and 4.7.

- Level 2: Level 2 sidewalks are slightly narrower in width than Level 1 sidewalks and should have a minimum width of seven-feet to accommodate moderate levels of pedestrian activity and to accommodate some pedestrian amenities. Level 2 sidewalks should be located along pathway collectors. Space allocation for Level 2 sidewalks should favor the pedestrian and furniture zone. Examples of a Level 2 sidewalk can be seen in the 82-foot right-of-way streetscape improvement for 223rd Street as illustrated in Figure 4.9.
- Level 3: Level 3 sidewalks are the narrowest sidewalks within the hierarchy and should be located along low-density residential streets that do not carry high volumes of traffic or pedestrian activity. They should have a minimum width of fivefeet to meet ADA standards and should favor the pedestrian zone.

Figure 4.15 illustrates the suggested locations of the various sidewalk levels. The Specific Plan, however, recognizes that sidewalk design and construction often occurs under constrained conditions, such as narrow rights-of-way, utilities, grading, and topography. These are all key factors to consider when designing and constructing accessible sidewalks.

WEST CARSON TOD SPECIFIC PLAN [ 162 ]

Figure 4.16 Pedestrian Crossing Map



## Pedestrian Crossings

A safe and comprehensive pedestrian network requires the ability to complete two important functions: walking along streets and crossing streets safely. Several tools exist to enhance the overall pedestrian experience and to help make crossing streets easier and safer for pedestrians. They include the installation of crosswalks at intersections and mid-block, curb ramps, pedestrian crossing signs, signals, and more. Figure 4.16 illustrates existing and proposed locations for pedestrian crosswalks. In addition, the Specific Plan recommends the following design guidelines to facilitate safe pedestrian crossing:

Marked Crosswalks: Marked crosswalks are a key element in providing safe pedestrian crossings. Crosswalks help to guide pedestrians and identify locations where it is safe to cross, as well as inform drivers of pedestrian movements. Crosswalks can be located at intersections, mid-block crossings, or uncontrolled crossings. Crosswalks should meet basic requirements for visibility and should follow guidelines set forth in the Federal Highway Administration (FHWA) Manual on Uniform Traffic Control Devices (MUTCD). The Specific Plan recommends that crosswalks be in place at the following locations whenever possible:

- 1. All signalized intersections
- 2. Near key transit stops and stations
- 3. Locations with heavy pedestrian volumes (such as along Vermont Avenue)
- 4. Along school walking routes (such as along Meyler Street)
- 5. Trail crossings

**Pedestrian Safety Islands:** Pedestrian safety islands provide pedestrians refuge and reduce the exposure time experienced at crossing wide intersections and should be installed at locations where pedestrians are required to cross three or more lanes of traffic in one direction, such as along Carson Street and Vermont Avenue.

**Curb Extensions:** Curb extensions are traffic calming treatments that narrow the roadway to create safer and shorter crossing distance for pedestrians. They also help to improve the overall visibility of pedestrians by placing them in alignment with on-street parking. They should be placed on streets with high pedestrian volumes or along wide streets that are difficult to cross.

**Curb Ramps:** Curb ramps are critical features to improve accessibility pedestrians with mobility limitations and visual impairments. They should be installed at all crosswalks to comply with ADA requirements.



Example photo illustrating signage used to indicate a pedestrian crossing.

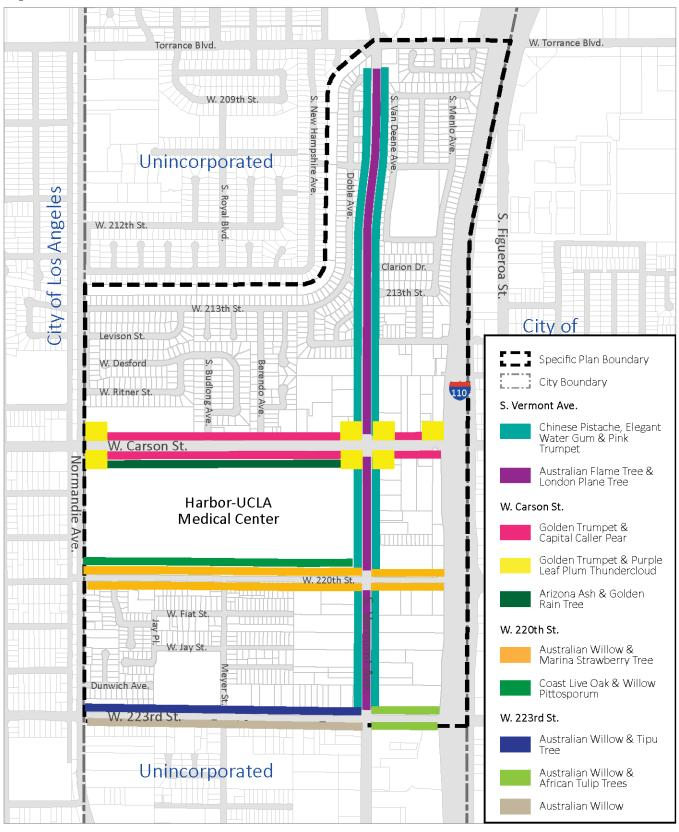
**Pedestrian Signage:** Pedestrian crossing signage is used to alert motorists of the presence of pedestrians along roadways. They should be installed at uncontrolled crossings and near key destinations, such as Meyler Elementary School and Van Deene Avenue Elementary School to alert motorists in advance.

## Streetscape Design

Streets with comfortable sidewalks and planted parkways provide the unifying structure of the plan area. Pedestrian friendly sidewalks should incorporate amenities that are attractive, pleasant, offer visual stimulation, promote activity. The Specific Plan recommends the following design guidelines to guide the installation of streetscape amenities:

- 1. Street Trees: Street trees serve a variety of urban design functions such as acting as a pedestrian buffer, accentuating spaces, creating a sense of enclosure, improving air quality, reduction of heat island effect by providing shade and filtered light, and improving visual aesthetics along a corridor. Street trees should be incorporated whenever possible, especially along pathway arterials. All street trees should be planted in accordance with established County planting standards.
- 2. Seating: Seating provides reprieve for pedestrians and provides a place to rest or wait. Providing comfortable places to sit can transform a sidewalk into a gathering place for social activity. Pedestrian seating and benches should be installed when feasible and should adhere to ADA standards and should not obstruct pedestrian pathways.
- 3. Street Lights: Street lights provide a sense of safety and security for pedestrians and waiting transit patrons, as well as facilitate the safe movement of vehicular traffic. Appropriate levels of street lighting should be installed to provide safe, consistent lighting along a corridor, while reducing energy consumption and costs. The addition of pedestrian lighting on Carson Street and segments of Vermont Avenue within the Specific Plan area is highly recommended to increase safety.
- 4. Public Art: Public art features help provide visual stimulation and improve visual aesthetics along a corridor. They can help unify an area or district or help to identify a neighborhood gateway. Care should be given to the installation of public art to ensure that they do not obstruct pedestrian pathways and they adhere to ADA standards. The introduction of public art would be appropriate within the

Figure 4.17 Street Tree Plan



WEST CARSON TOD SPECIFIC PLAN [166]



Example photo of public art used to brand a district.

- median at the intersection of Carson Street and the Interstate 110 off/on ramps. The art could be an extension of the art improvements planned for Harbor-UCLA Medical Center.
- 5. Furnishings: Furnishings such as seating and bike racks encourage pedestrian and bicycle activity by providing a sense of comfort and convenience. Pedestrian-oriented streets and hubs of high pedestrian activity should provide appropriate seating at regular intervals. Seating should be located in areas with shelter, shade, trees, and lighting and may be enhanced with seat walls, landscaping, fountains, and trellises, and other features. Bike racks should be placed in areas with ample space per bike and an adequate pedestrian clearance. Encourage bike rack design to enhance the identity of the community.

The streetscape design recommendations as shown in Figures 4.17 - 4.24 are focused on the major roadways: Carson Street, South Vermont Avenue, West 220th Street, and West 223rd street. There are currently very few street trees or planted parkways within the public rights-of-way. some trees that have been planted along front property lines that help to provide shade for pedestrians. In general, a consistent, well-designed landscape plan for the streets can provide shade, introduce seasonal color, define the street edge, and invite pedestrian activity. The following landscape and planting design recommendations are based on Public Works' Tree Selection Catalog, Los Angeles County's Drought Tolerant Plant List, and Harbor UCLA's Master Plan Landscape Design Guidelines. The landscape recommendations in this chapter are conceptual only. When the County considers such improvements, these recommendations will be further evaluated and supplemented on a case-by-case basis.

- Major streets will be composed signature plantings from the plant palette to create clearly defined identities unique to each street to improve wayfinding and announce arrival into West Carson.
- Formal plantings will be arranged along parkways and landscape easements at intervals appropriate with street scale and canopy cover to provide a sense of rhythm and movement within the streetscape.
- Flowering trees and trees with seasonal color have been selected to provide a dynamic color palette, the use of color is key for creating an active landscape which denotes the passing of time and creates visual interest.

- The plant palette incorporates deciduous plant material to provide shade canopies during the warm season while allowing penetration of sunlight during the cooler months to provide a more comfortable and inviting atmosphere.
- Incorporate suspended pavement system(s) improving soil volume to support larger tree species development and improve plant health, promoting higher plant success rates. Additionally, these systems provide stormwater quality management through capture, evapotranspiration and storage.
- The placement of trees and portions of planted parkways will provide greater separation for pedestrians from the vehicle traffic, promoting the use of sidewalks by creating a more comfortable experience for pedestrians.



Pink Trumpet Tree



**Australian Flame Tree** 



**London Plane Tree** 



Tipu Tree



Golden Rain Tree



Golden Trumpet Tree



Purple Leaf Plum Thundercloud



**New Zealand Christmas Tree** 

WEST CARSON TOD SPECIFIC PLAN [ 168]



Proposed Carson Street (100' R.O.W.-East Facing) GOLDENTRUMPET 5' 3 5' Landscaped Median or Turn Lane 100' R.O.W. GOLDEN RAINTREE **NEWZEALAND CHRISTMAS TREE ARIZONA ASH** SEATING AREA PLANTED 4' SPACINGMIN. 7' PLANTER TYP. @45DEGREES 6'PLANTER TYP. @45DEGREES SCALE: 1"=20'

Figure 4.18 Street Trees: Carson Street

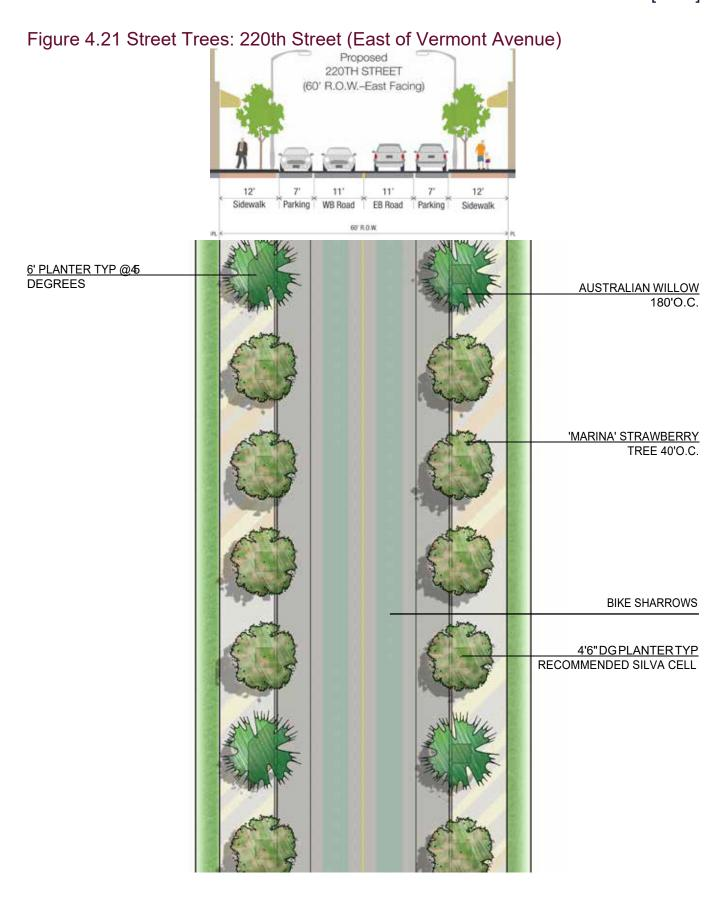
HOA.103086245.1

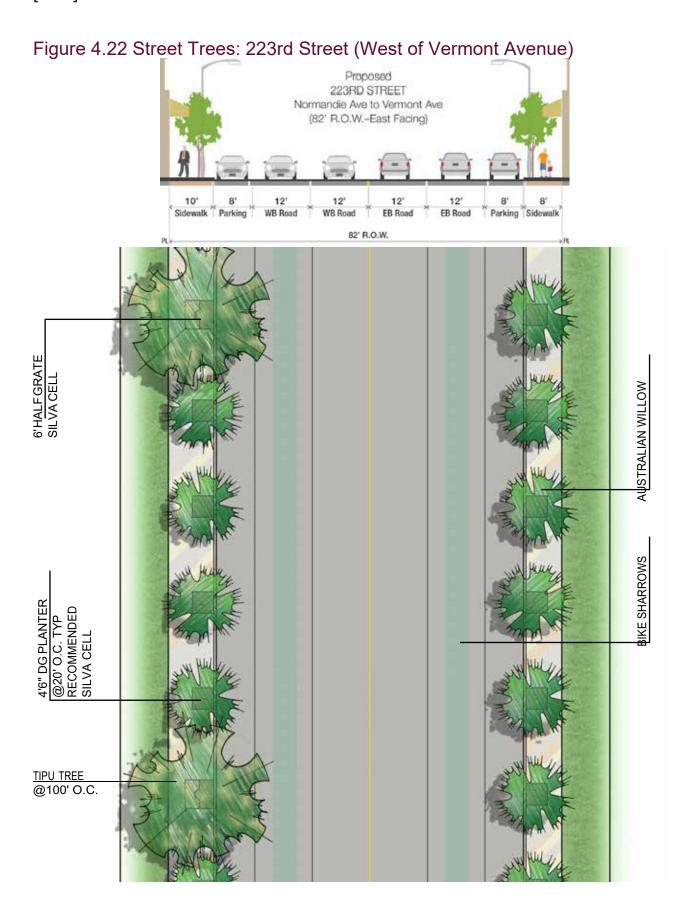
Proposed Vermont Avenue (100' R.O.W.-North Facing) 10' 5' 10' 10' 10' 10' 10' 5' 8' 10' Bike Lane Bike Parking Sidewalk Lane Sidewalk Parking SB Road NB Road 4'6" DG PLANTER TYP. @ 30' ၂႘ LONDON PLANE TREE 150' O.C. AUSTRALIAN FLAME TREE

Figure 4.19 Street Trees: Vermont Avenue

Figure 4.20 Street Trees: 220th Street (West of Vermont Avenue) Proposed 220TH STREET Harbor - UCLA Medical Center (60' R.O.W.-East Facing) Frontage Zone Sidewalk WB Road EB Road Parking 60'R.O.W. **AUSTRALIAN** WILLOW 180'O.C. **WILLOW** PITTOSPORUM @ 100' O.C. 6'PLANTER TYP @45 **DEGREES** 'MARINA' STRAWBERRY TREE 20'O.C. **SEATING AREA** COAST LIVE OAK @ **BIKE SHARROWS** 100' O.C. 4'6" DG PLANTER TYP RECOMMENDED **LOW SHRUB** SILVA CELL 6"-2' **LOW-MED SHRUB** 1'-2'6" MEDIUM SHRUB 2'6"-3'6"

WEST CARSON TOD SPECIFIC PLAN





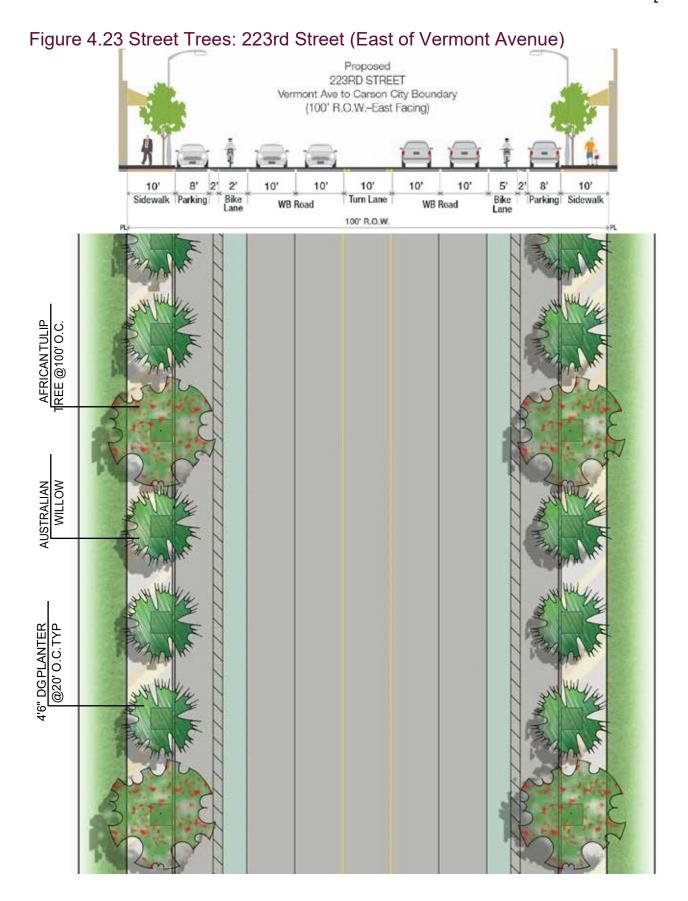


Figure 4.24 Design Recommendations













WEST CARSON TOD SPECIFIC PLAN [ 176]

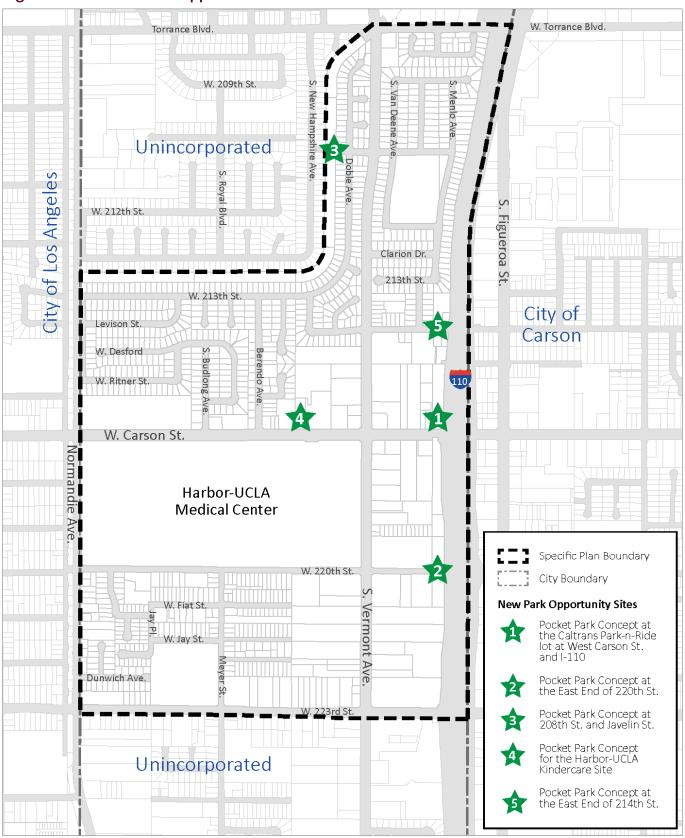
#### **NEW PARK OPPORTUNITIES**

Within the entire unincorporated West Carson area, there is an average of about 0.4 park acres per 1,000 residents, which is well below the County average of 3.3 park acres per 1,000 people. In addition, only 24 percent of people in West Carson live within walking distance (half-mile) of a park, as opposed to the County's average of 49 percent. While the majority of Specific Plan area residents have a high need for parkland and park amenities, there is almost no vacant publicly-owned land available to develop new parks.

Within the Specific Plan area, half an acre of parkland is available for recreational and public use at the Park Learning Grove County Park. This park is a small public green space with no amenities, and is used as a joint-use facility with Meyler Street Elementary School. Park amenities, including basketball courts and playground equipment, are available at another joint use park facility located in the Specific Plan area at Van Deene Avenue Elementary School, but does not include any green or open space. Beyond the Specific Plan area, the nearest park facilities can be found at the Normandale Recreation Center in the City of Los Angeles, the Veterans Sports Complex in Carson, Carson Park in Carson, and joint-use facilities at White Middle School.

Figures 4.25 - 4.31 identify potential locations for the creation of pocket parks by converting cul-de-sacs, partially covering a drainage channel, and ultimately reclaiming property that will no longer be needed by Harbor-UCLA Medical Center. Each of these concepts shows the potential for passive and active recreation. The ultimate design and programming of these spaces should be done in conjunction with the neighborhood in which they are located. Pocket parks can provide socialization opportunities for a wide variety of age groups.

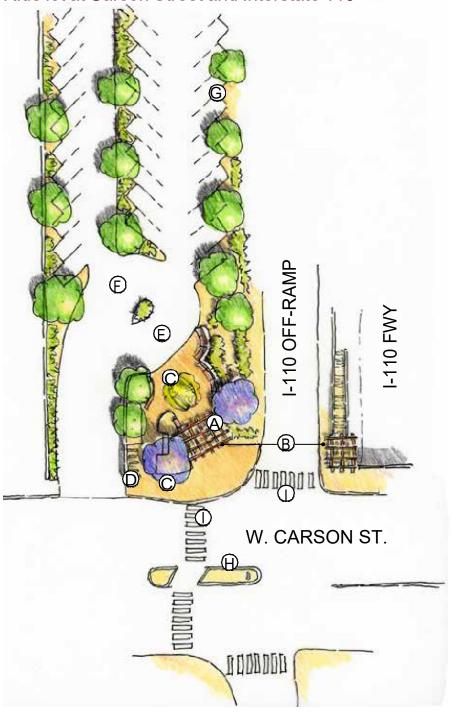
Figure 4.25 New Park Opportunities



WEST CARSON TOD SPECIFIC PLAN [178]

Figure 4.26 Pocket Park Concept at the Caltrans Park-n-Ride lot at Carson Street and Interstate 110

- Pergola or other type of overhead structure to anchor corners and provide shade
- Real-time bus tracking kiosk
- O Introduction of new W. Carson St. landscape palette
- Bike parking/sharing
- Benches against planterwalls
- Modified entry to parking lot and restriping
- Parking lot landscaping
- Entrymonumentorpublicart
- Enhanced cross-walk for safety



## Opportunity

- Redesign Caltrans park-n-ride to include transit waiting plaza.
- Create a gateway to West Carson with landscape/hardscape elements that also bring visibility to the transit station.

Figure 4.27 Pocket Park Concept at the East End of 220th Street

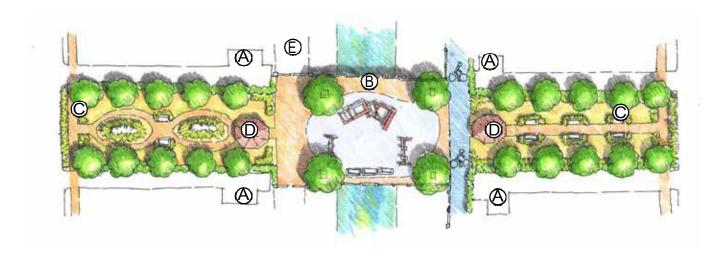


- Decorative pathway leading to bridge
- Play area for children and waiting area for parents
- (C) Play structure
- Small covered area with picnic tables
- Enhanced lighting for park and pathways
- Shadetrees
- Reconfigured access within the storage site
- New signage/monumentation at intersection with Vermont

## Opportunity

- To provide children and parents with a safer and inviting walking experience to White Middle School via a pedestrian bridge over the Interstate 110.
- To create a small pocket park within the cul-de-sac at 220th Street.
- To improve the pedestrian bridge with new fencing and lighting.

Figure 4.28 Pocket Park Concept at 208th Street and Javelin Street



## Opportunity

- To provide new park space to serve the single-family neighborhood north of Carson Street.
- Converts the two cul-de-sacs along Javelin St., connected by a channel cap for additional playground space.
- Includes bike path on one side of the channel and access road on other side.

- (A) New 10' drive to garage
- Channel cap with hardscape, playground equipment and boxed trees for shade
- Areas for unstructured play, seating, picnics
- (D) Shade structure with table
- Existing maintenance road with gates at edge of park

Figure 4.29 Pocket Park Concept for the Harbor-UCLA Kindercare Site (Option 1)



- A Parking for the park site only
- Opportunity for differently programmed park areas
- C Community garden
- Re-purposed parks and recreation building

# Opportunity

- To repurpose the Harbor-UCLA Medical Center Kindercare site, if and when this use relocates to the main hospital campus.
- To provide new park and recreation opportunities accessible from Carson Street and the residential neighborhoods to the north.
- To repurpose the Kindercare building as the West Carson Youth Center, with structured programs and events.
- Create a combined access drive to both the multi-family apartment project and the park at the signalized intersection.

WEST CARSON TOD SPECIFIC PLAN [182]

Figure 4.30 Pocket Park Concept for the Harbor-UCLA Kindercare Site (Option 2)

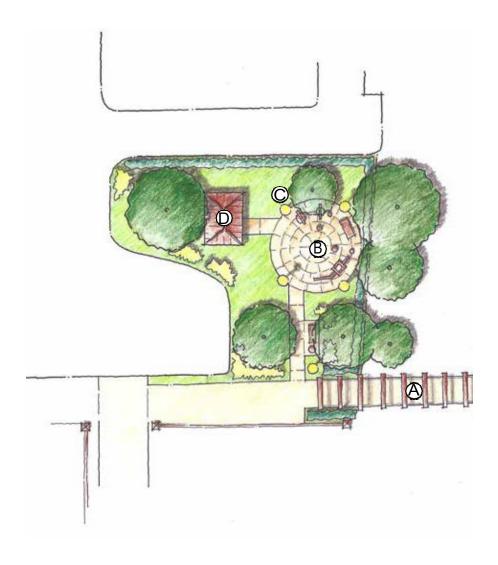
- Ombined parking for the park and guests of the residential project
- Opportunity for differently programmed park areas
- C Community garden
- Re-purposed parks and recreation building



# Opportunity

- To repurpose the Harbor-UCLA Medical Center Kindercare site, if and when this use relocates to the main hospital campus.
- To provide new park and recreation opportunities accessible from Carson Street and the residential neighborhoods to the north.
- To repurpose the Kindercare building as the West Carson Youth Center, with structured programs and events.
- Create a combined access drive to both the multifamily apartment project and the park at the signalized intersection.

Figure 4.31 Pocket Park Concept for the East End of 214th Street



- Decorative pathway leading to bridge
- B Enhanced paving area with play equipment for children and waiting area for parents
- Enhanced lighting for park and pathways
- © Small covered pavilion with picnic amenities

# Opportunity

- To provide children and parents with a safer and inviting walking experience via a pedestrian bridge over the Interstate 110.
- To create a small pocket park within the cul-de-sac at 214<sup>th</sup> Street.
- To improve the pedestrian bridge with new fencing and lighting.

WEST CARSON TOD SPECIFIC PLAN [184]

#### **BICYCLE CIRCULATION**

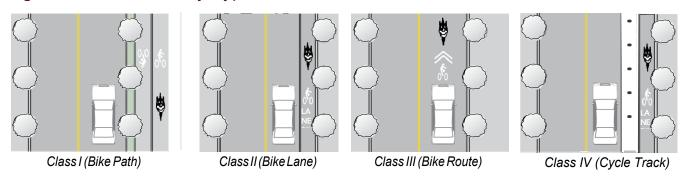
Bicycling provides a sustainable solution for traveling the first and last mile to and from a transit station. While transit and bicycling are complementary modes, issues of infrastructure connectivity often impacts a person's decision to bike the first and last mile of their journey from transit. The following section describes improvements to bicycle network to promote bicycling within the Specific Plan area.

## **Bicycle Facility Types**

Bikeways are facilities that are designated primarily for bicycle travel. They are generally divided into three types: Class I, Class II, Class IV.

- »» Class I (Bike Path): Provides a completely separated right- ofway (off-street) designated for the exclusive use of bicycles and pedestrians with crossflow traffic minimized.
- »» Class II (Bike Lane): Provides a restricted right-of-way (onstreet) designated for the exclusive or semi-exclusive use of bicycles with through travel by motor vehicles or pedestrians prohibited, but with crossflows by pedestrians and motorists permitted. Vehicle parking can be allowed to the right of bike lane if sufficient right-of-way width exists.
- »» Class III (Bike Route): Provides for shared use with pedestrians or motor vehicles and is (on-street) designated by signs or permanent markings.
- »» Class IV (Cycle Track): Provides bikeways (cycle tracks) located in or adjacent to a roadway and separated from traffic by a physical barrier such as bollards, on-street parking, or planters. This design allows an exclusive right-of-way for bicycle travel.

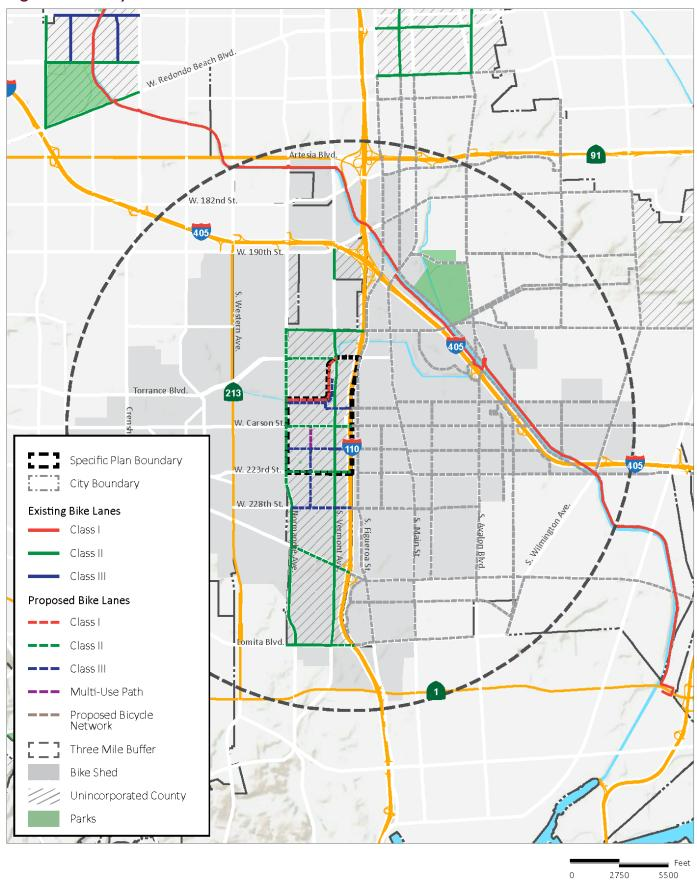
Figure 4.32 Bike Facility Types



# Bicycle Network

- 1. Figure 4.33 illustrates the level of bicycle accessibility within a three mile radius of the Carson/Harbor Freeway transit station. Using the station as a starting point, all possible bicycle routes were mapped based on the street grid and then consolidated into a larger catchment shape or bike shed. The existing bicycle network within the Specific Plan area provides limited accessibility and connectivity, with approximately five miles of existing bikeway infrastructure. Of the five miles, four and one half miles are Class II bicycle facilities and one half miles are Class III. One of the main constraints of the existing bicycle network is the limited north and south access, with only two north-south bike paths that traverse through West Carson.
- 2. The Specific Plan proposes to add approximately 7.50 miles of bikeways to the existing network. These streets were selected based on the opportunities they presented to improve connectivity within West Carson and the regional bikeway network of neighboring cities. The Specific Plan proposes to add the following bicyclefacilities:
- 208th Street Drainage Channel Multi-Use Path or Class I bicycle facility
- Meyler Avenue Multi-Use Path (between 220th Street and Carson Street)
- Normandie Avenue Class II bicycle facility
- Carson Street Class II bicycle facility with striped buffer
- 223rd Street Class II bicycle facility with striped buffer (between Vermont Avenue and City of Carson boundary)
- 223rd Street Class III bicyclefacility (between Normandie Avenue and Vermont Avenue)
- 220th Street Class III bicycle facility
- Meyler Avenue Class III bicycle facility
- Doble Avenue Class III bicycle facility
- 214th Street Class III bicycle facility
- 3. Buffered Class II bicycle lanes are proposed along Carson Street, and the segment of 223rd Street between Vermont Avenue and the City of Carson boundary. Buffered bicycle lanes are created by painting a striped buffer between the bicycle facility and on- street parking. These striped buffers help to improve safety and provide additional space between parked cars and bicyclists.

Figure 4.33 Bicycle Network



- Striped buffers are recommended along streets with average speeds of 40 mph or more.
- 4. Additionally, the County, on behalf of West Carson, applied and received funding assistance for its West Carson Community Bikeways project under the Caltrans ATP Cycle 2 program. The West Carson Community Bikeways project includes the design and construction of 0.5 mile Class II bicycle facilities on both Lomita Boulevard and Carson Street, as well as 0.65 miles of Class III bicycle facilities on 220th Street, between Normandie Avenue and Vermont Avenue.

WEST CARSON TOD SPECIFIC PLAN [188]



Example photo of multi-use path in a drainage channel.

#### 208th Street Multi-Use Path

The 208th Street drainage channel presents an opportunity to implement a multi-use path to encourage and promote active transportation. The 208th Street drainage channel located along the northern boundary of the Specific Plan area provides opportunities to connect to the larger regional bikeway network, which includes the existing Class I bicycle facility along the Dominguez Channel. Figure 4.33 illustrates where the proposed multi-use pathway would be located, while Figure 4.34 illustrates its proposed design.

Figure 4.34 Proposed 208th Street Drain Channel Bikeway



# **Bicycle Infrastructure Amenities**

In addition to provision of bikeways, the Specific Plan recommends the following design guidelines to guide installation of bicycle infrastructure amenities:

- 1. Bicycle Parking: Providing ample, well-designed bicycle parking is a key component to increasing bicycling within an area. Bicycle parking consists of racks that supports the bicycle upright and provides a secure place to lock. Care should be given to their installation to ensure that they do not obstruct pedestrian pathways and they adhere to ADA standards. Consideration should be given to installing bicycle parking near key transit stops and key destinations. The required amount of bicycle parking to be provided per land use is discussed in detail in the Bicycle Parking Standards section.
- 2. Bicycle Crossing Signals: Bicycle signals facilitate safe intersection crossing by instructing bicyclists when they are able to enter an intersection and by restricting conflicting vehicular movement.
- Bicycle Wayfinding Signage: Bicycle wayfinding systems typically consists of signs or pavement markings that indicate

information regarding route, destinations, and directions. They help familiarize bicyclists with the bikeway network, identify best routes to destinations, and alert motorists of the presence of bicyclists. They should be placed along all streets that are part of the bikeway network.

# Bicycle Parking Standards

The provision of bicycle parking provides a number of benefits that can enhance the overall bicycling experience in West Carson. These benefits include reducing bicycle damage from improperly parked bicycles, as well as reducing sidewalk hazards for pedestrians caused by improperly parked bicycles on sidewalks, reducing bicycle thefts, preventing damage to trees and other street furniture, and improving access to local shops, jobs, and transit.

The West Carson TOD Specific Plan provides modifications to the existing bicycle parking requirements contained in Chapter 22.112. Bicycle parking requirements are provided for both short-term and long-term parking. Per the County Code, short-term bicycle parking is defined as bicycle parking intended for a period of two hours or less, while long-term bicycle parking is defined as bicycle parking intended for a period of two hours or longer. Short-term bicycle parking is appropriate for individuals making short visits to commercial establishments, offices, or other uses, while long-term bicycle parking is appropriate for residents, employees, transit users, and visitors to hotels nearby.

The proposed modifications to the existing bicycle parking requirements are intended to provide a bicycle parking supply that supports TOD districts and encourages the use of bicycling as an alternative mode of transportation. The Specific Plan proposes the following bicycle parking requirements:



WEST CARSON TOD SPECIFIC PLAN [190]

Table 4.1 Minimum Bicycle Parking Requirements

USE	SHORT-TERM	LONG-TERM
Multi-Family Residential	1 per 10 DU (2 minimum)	1 per 10 DU
General Retail	1 per 4,000 gsf (2 minimum)	1 per 6,000 gsf (2 minimum)
Hotel	1 per 30 guest rooms (2 minimum)	1 per 20 guest rooms (2 minimum)
Office	1 per 13,000 gsf (2 minimum)	1 per 6,000 gsf (2 minimum)
Theaters/Auditoriums/ Other Entertainment	1 per 50 intended visitors (2 minimum)	1 per 100 intended visitors (2 minimum)
Industrial	1 per 20,000 gsf (2 minimum)	1 per 10,000 gsf (2 minimum)
Hospitals	1 per 15,000 gsf (2 minimum)	1 per 10,000 gsf (2 minimum)
Schools	4 per classroom (4 minimum)	1 per 10 classrooms (2 minimum)
Churches	1 per 50 intended visitors (2 minimum)	1 per 100 intended visitors (2 minimum)

DU denotes dwelling units, gsf denotes gross square feet.

# SAFETY AND COMFORT

#### SAFE ROUTES TO SCHOOL

Safe Routes to School (SRTS) is a program that focuses on helping children get to school safely by walking and bicycling. Meyler Street Elementary School and Van Deene Avenue Elementary School both lie within the Specific Plan area, creating the need to develop a safe network of pedestrian and bicycle infrastructure for children to utilize. Public Works identified suggested crossings to be used by children for various elementary schools within the unincorporated areas of the County. Figures 4.35 and 4.36 illustrates the County's suggested routes for both schools. Although some controlled intersections exist within the area, there is a general lack of pedestrian crossing signage and protected crosswalks surrounding the area. The Specific Plan proposes the following design guidelines to promote safer routes to school:

- **1.** Appropriate levels of street lighting should be installed on both sides of wide streets.
- 2. Appropriate traffic controls, such as marked crosswalks, traffic signals, and warning signs or flashers should be utilized at pedestrian crossing locations.
- **3.** Curb ramps with warning strips, such as truncated domes, should be provided at pedestrian street crossings to facilitate the safe crossings of pedestrians with mobility or vison impairments.





Example photo of children walking to school on a sidewalk.

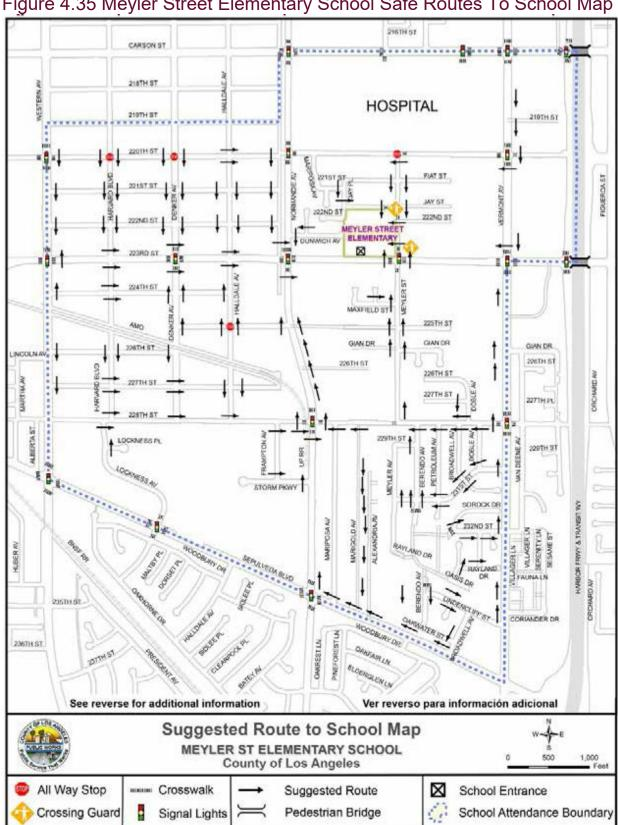


Figure 4.35 Meyler Street Elementary School Safe Routes To School Map

Source: Los Angeles County Department of Public Works

INDUSTRIAL **EMPTY FIELD** MILTON ST TORRANCE BLVD GREENHEDGE ST 209TH ST SHOPPING CENTER CLARION DR 213TH ST 213TH ST 213TH.ST 214TH ST DESFORD ST MARIGOLD AV 215TH ST BUDLONG AV. RITNER ST CARSON ST See reverse for additional information Ver reverso para información adicional Suggested Route to School Map VAN DEENE AVE ELEMENTARY SCHOOL 1.000 500 County of Los Angeles All Way Stop ...... Crosswalk Suggested Route School Entrance Crossing Guard Signal Lights Pedestrian Bridge School Attendance Boundary

Figure 4.36 Van Deene Avenue Elementary School Safe Routes To School Map

Source: Los Angeles County Department of Public Works

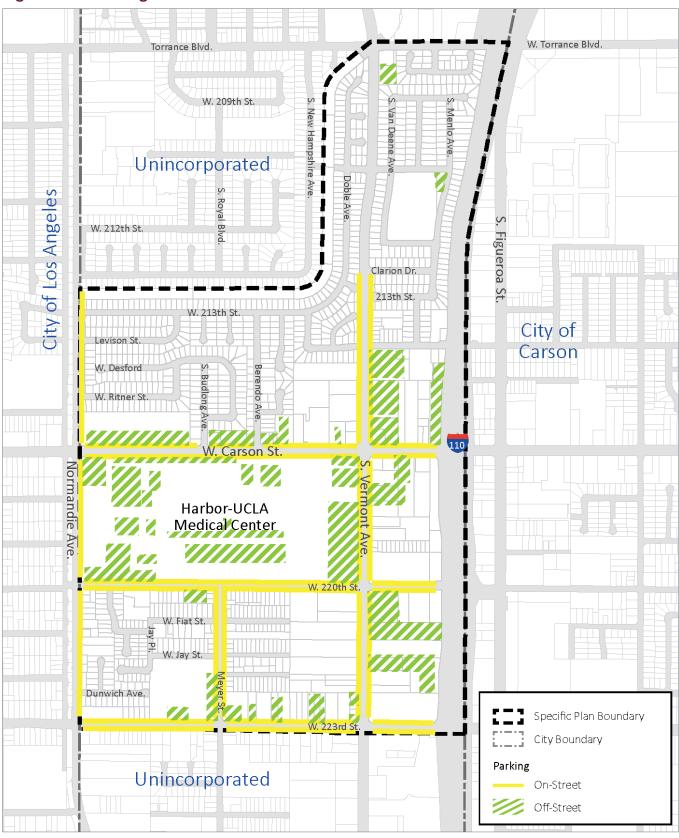
### PARKING STANDARDS

Parking policies play a significant role in the viability and success of TOD projects and districts. These policies can help to shape an area's travel behavior, community design, and local economic growth. The existing parking supply within the Specific Plan area is comprised of a combination of on-street and off-street parking resources as shown in Figure 4.36. The Specific Plan provides modifications to the parking requirements contained in Chapter 22.112 of Title 22 of the County Code. These modifications are intended to provide a parking supply that supports TOD districts and allows for greater flexibility in the provision of minimum parking spaces.

The Specific Plan proposes the following off-street parking requirements:

- 1. Required parking shall be provided on site; and is not permitted within the required front yard or corner side yard. Required parking for new single-family uses may be uncovered. A Ministerial Site Plan Review (SPR) application is required for the conversion of covered parking to uncovered parking in existing single-family uses.
- 2. Tandem parking is allowed for single family uses. A parking space for an accessory dwelling unit may be located in tandem with a space serving the existing single-family residence if the design is necessary to provide the required number of spaces for both units.
- **3.** The provisions regarding shared parking contained in Chapter 22.180 (Parking Permits) of Title 22 shall apply.

Figure 4.37 Parking



WEST CARSON TOD SPECIFIC PLAN [196]

Table 4.2 Parking Requirements

USE	MINIMUM	MAXIMUM
Residential Zone 1		
Single-Family Residential	2.00 spaces/DU	2.00 spaces/DU
Residential Zone 3		
Bachelor Apartment	0.60 space/DU	1.00 space/DU
1 Bedroom	0.90 space/DU	1.25 spaces/DU
2+ Bedroom	1.20 spaces/DU	2.00 spaces/DU
Guest	0.15 space/DU	0.25 space/DU
Residential Zone 4		
Bachelor Apartment	0.60 space/DU	1.00 space/DU
1 Bedroom	0.90 space/DU	1.25 spaces/DU
2+ Bedroom	1.20 spaces/DU	2.00 spaces/DU
Guest	0.15 space/DU	0.25 space/DU
Mixed-Use Zone 1		
Bachelor Apartment	0.60 space/DU	1.00 space/DU
1 Bedroom	0.90 space/DU	1.25 spaces/DU
2+ Bedroom	1.20 spaces/DU	2.00 spaces/DU
Guest	0.15 space/DU	0.25 space/DU
Office	1.50 spaces/ 1,000 sf	2.50 spaces/ 1,000 sf
Retail	2.50 spaces/ 1,000 sf	3.50 spaces/ 1,000 sf
Restaurant	1.00 space/200 seats	1.00 space/ 100 seats

Mixed-Use Zone 2			
Bachelor Apartment	0.60 space/DU	1.00 space/DU	
1 Bedroom	0.90 space/DU	1.00 space/DU	
2+ Bedroom	1.20 spaces/DU	2.00 spaces/DU	
Guest	0.15 space/DU	0.25 space/DU	
Office	1.50 spaces/ 1,000 sf	2.00 spaces/ 1,000 sf	
Retail	2.40 spaces/ 1,000 sf	3.00 spaces/ 1,000 sf	
Restaurant	1.00 space/200 seats	1.00 space/ 100 seats	
Harbor-UCLA Medical Zone			
Medical Office	2.50 spaces/ 1,000 sf	3.50 spaces/ 1,000 sf	
Clinic	2.50 spaces/ 1,000 sf	3.50 spaces/ 1,000 sf	
Industrial Flex Zone			
Light Industrial	1.20 spaces/ 1,000 sf	2.00 spaces/ 1,000 sf	

DU denotes dwelling units, sf denotes square feet. Guest parking is only required when calculated to greater than one (1). Guest parking spots are rounded down to the nearest whole number.

# 05

**INFRASTRUCTURE** 

# INTRODUCTION

Utility service infrastructure such as water, wastewater, gas and electric facilities, and stormwater drainage facilities are critical services for ensuring orderly growth and community investment. The infrastructure discussion provides an overview of existing and future conditions for water, sewer, and storm drain systems serving the West Carson Specific Plan area. This section identifies the current conditions for these infrastructure systems, along with recommended upgrades to accommodate the levels of new development proposed as part of the Specific Plan land use concepts.

# WATER SERVICES

The Rancho Dominguez District of the California Water Service is the provider of potable water within the boundary of the West Carson TOD Specific Plan. The customer needs are met by a combination of local groundwater and surface water purchased from the Metropolitan Water District of Southern California.

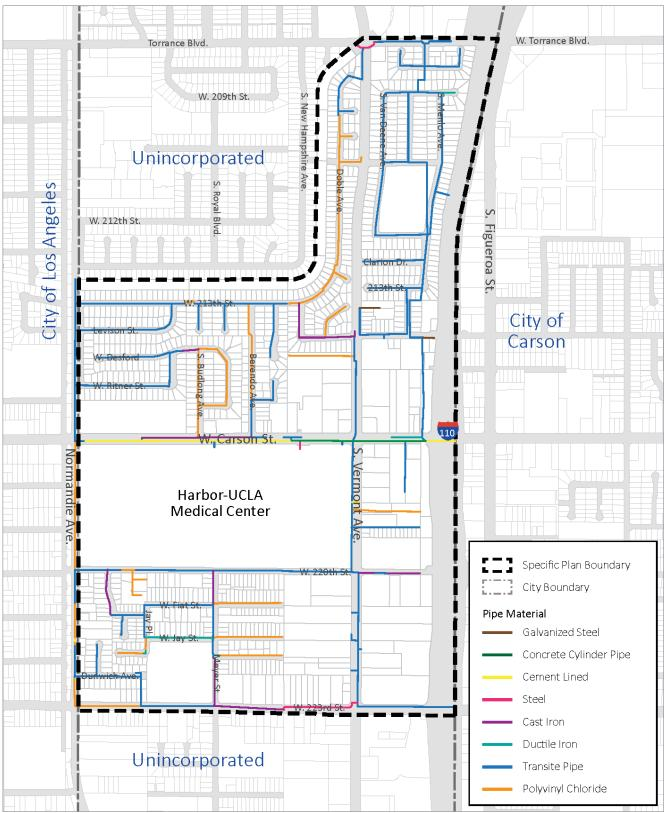
#### WATER SERVICES EXISTING CONDITIONS

The Specific Plan area is serviced by pipe sizes varying from two inch connectors to 33 inch main lines. The vast majority of pipe is composed of one of two materials – transite and PVC. The largest pipe connects the plan area to the east side of Interstate 110 via a 33 inch water main. This decreases to a 16 inch main before connecting to the 10 inch distribution pipe on the west boundary of the plan area on Normandie Avenue. The majority of distribution pipes off the main lines are six inch and eight inch water lines. Figures 5.1 and 5.2 illustrate water pipe materials and size for the Specific Plan area.

Water supply requirements and flows were estimated using industry standards to determine capacities. The Harbor-UCLA Medical Center located along the 33 inch to 24 inch main is the largest estimated consumer in the area. The large water main located next to the medical center campus is capable of providing both water supply and fire flow protection with minimal head loss. The distribution pipe size is large enough to sufficiently supply the Specific Plan area with water.

[ 200] CHAPTER 5. INFRASTRUCTURE

Figure 5.1 Water System- Pipe Material



WEST CARSON TOD SPECIFIC PLAN [201]

California Water Service has a waterline replacement plan in place with the goal to replace water mains every 50 years. The pipes in West Carson are included in this plan. The district no longer uses transite pipes for water mains, and so existing transite pipes will be phased out and replaced over time.

#### WATER SERVICES FUTURE CONDITIONS

Buildout of the Specific Plan includes a substantial influx of households which in turn results in an increase in water demand and water flow on the north end of Carson Street and the east side of Vermont Avenue around the Harbor-UCLA Medical Center. South from West 220th Street along Vermont Avenue, this increase in flow is a result of additional proposed development on both sides of Vermont Avenue. The water main service line in the area is the 33 inch and 24 inch pipe along Carson Street coming from the east.

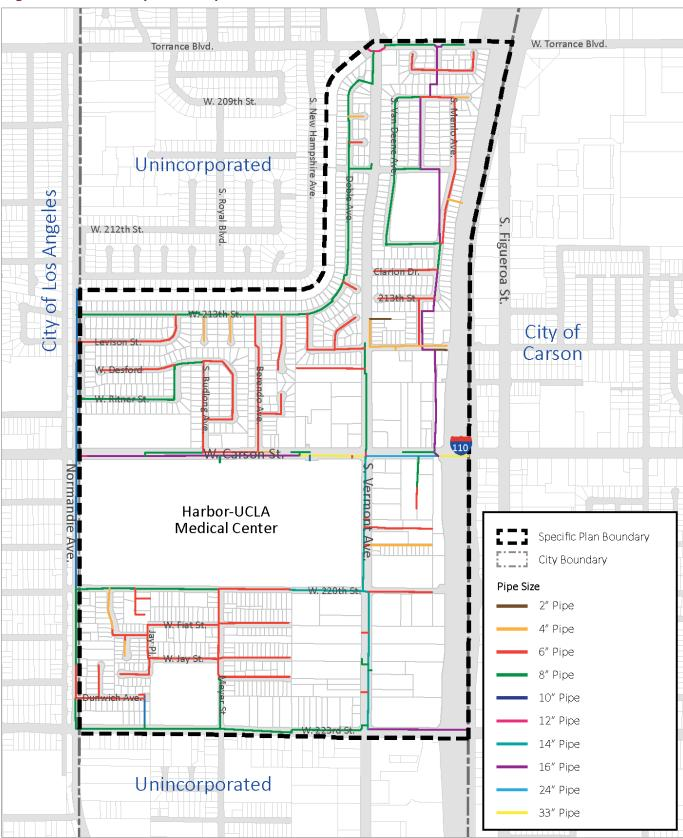
The two largest areas associated with planning zone West Carson Residential 1 have no need to increase capacity of service lines because the decrease in square footage will decrease flow to the areas.

To meet the demand of water consumption and flows with buildout of the Specific Plan land uses, the following upgrades in water line pipe sizes are recommended:

- The 14 inch Pipe from Carson Street to 220th Street along Vermont Avenue has such a dramatic increase in flow that it will require resizing to a minimum of a 20 inch pipe.
- South from 220th Street to 223rd Street, the 14 inch pipeline is near the headloss threshold. The flow rate north from Carson Street to 214th Street is split between two lines: an eight inch pipe along Vermont Avenue, and a 16 inch along Menlo Avenue. Depending on the locations of the planned households and which distribution line supplies the water, one or both of these lines will need to be replaced. Without knowing flow into each pipeline, exact sizing cannot be recommended at this time. Figure 5.3 highlights the general location of these water system impacts.
- A fact sheet from California Water Boards titled "August 2015 Statewide Conservation Data" shows that the average flow in the South Coast Hydrologic Region has decreased significantly to roughly 100 gallons per capita per day. Using this flow, with an assumption that water conservation measures such as low water use toilets, low flow showerheads, watering lawns and gardens in morning or evening hours, improved leak

[ 202] CHAPTER 5. INFRASTRUCTURE

Figure 5.2 Water System- Pipe Size



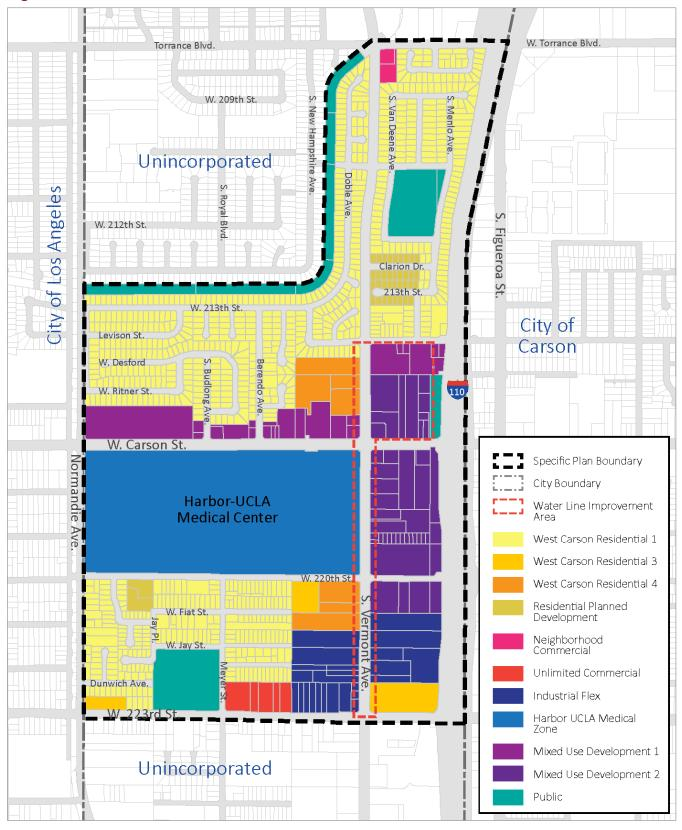
WEST CARSON TOD SPECIFIC PLAN [ 203 ]

detection and repair, etc., are in place to maintain a low average daily demand, there is no pipe that exceeds the threshold of headloss per 1,000 feet.

These recommendations are based on an assumption of flow into the area that is independent of factors in the surrounding area. The water provider, California Water Service, will evaluate all development that will occur in the future and analyze and decide whether water facilities require upgrades.

[ 204] CHAPTER 5. INFRASTRUCTURE

Figure 5.3 Water Services Area of Concern



# **SEWER SERVICES**

#### SEWER SERVICES EXISTING CONDITIONS

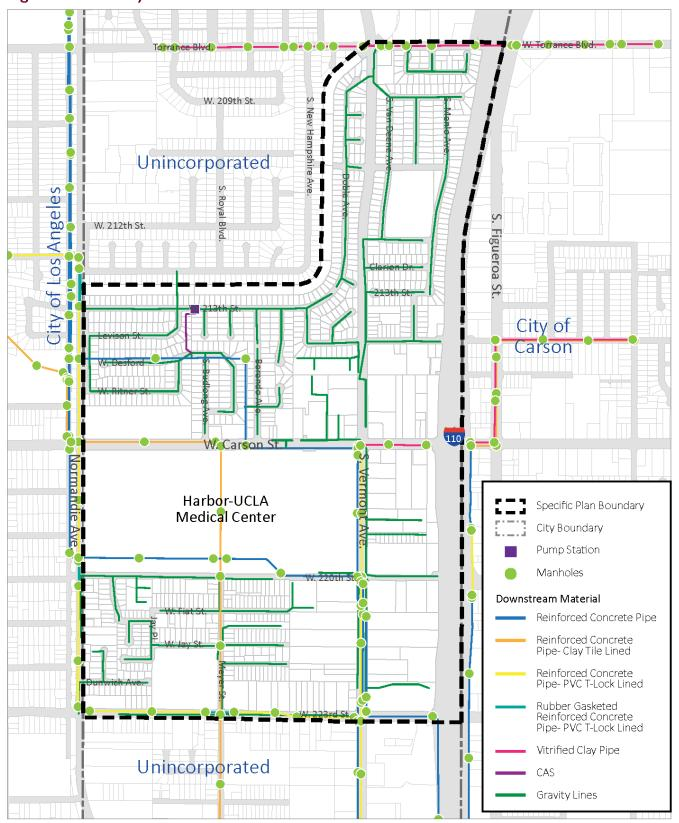
Two sanitary systems exist in the Specific Plan area – local lines and trunk sewers. The local lines are a series of primarily eight inch gravity mains with laterals connecting to existing buildings. All of these sewers are composed of Vitrified Clay Pipe (VCP). The northwest section of the Specific Plan area collects into a pump of the main trunk. All local sewer lines are owned and operated by Public Works.

[205]

The trunk sewer lines are owned and operated by the Carson District of the Los Angeles County Sanitation Districts (LACSAN). There are four main segments of these trunk lines collecting the sewage from the Specific Plan area. northeast corner is served by a 12 inch VCP Trunk. Another trunk line runs east on Desford Street, south on Berendo Avenue, and east on Carson Street before connecting up with the large trunk that runs south on Vermont Avenue. A third trunk, 54 inch in size, runs east on Carson Street at the Specific Plan boundary, cutting south through the Harbor-UCLA Medical Center campus along the same center line as Meyler Street, continuing south past the Specific Plan boundary. The final trunk line runs east on 223rd Street, connecting with the second trunk and continuing south on Vermont Avenue. There are three segments of trunk line that are out of service: 1) 63 inch trunk running east along the southern Harbor-UCLA access road (adjacent to 220th Street) connecting at Vermont Avenue, 2) 66 inch to 78 inch trunk running south along Vermont Avenue from Carson Street to 223rd Street, and 3). The continuation of the first unused trunk running south from 220th Street to 223rd Street. The majority of these lines are reinforced concrete with linings as shown in Figure 5.4.

[ 206] CHAPTER 5. INFRASTRUCTURE

Figure 5.4 Sanitary Utilities



The eight inch sanitary collection lines are of sufficient size to collect sanitary waste from houses and shops in the area and transport them to the main collection trunks. The medical center is located in close proximity to one of the larger trunks. Because of this, the higher volume of waste produced from the medical facilities is sufficiently captured. In the event the status of the plan area would change with the addition of industrial sites, the collection lines would require evaluation.

#### SEWER SERVICES FUTURE CONDITIONS

Sewer services in the Specific Plan area would require updating under buildout of the Specific Plan. The connection laterals of the largest zone: West Carson Residential 1, are large enough to accommodate the changes of the area. The large increase in flows under buildout result from a large anticipated increase of population located along a sanitary trunk main that runs along Carson Street north of Harbor-UCLA Medical Center and then along Vermont Avenue east of Harbor-UCLA; and along West 223rd Street, between Normandie Avenue and Vermont Avenue.

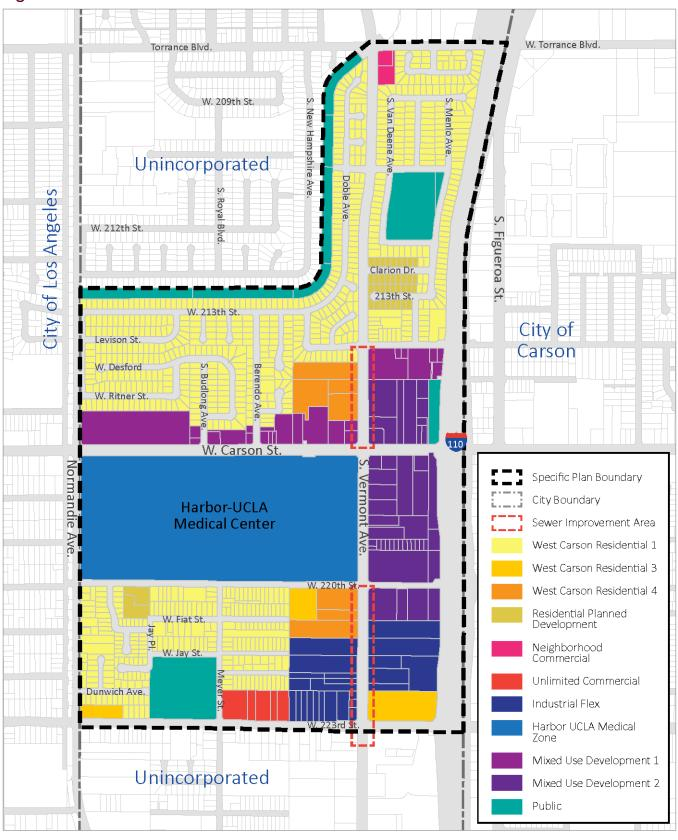
Due to the location of increased development in the Specific Plan, substantial amounts of new development will occur near existing collection trunks. Therefore, collection laterals are not anticipated to need to be resized. However, with buildout of the Specific Plan, area north of Carson Street and east of Vermont Avenue would require connection to the trunk line south of Carson Street. The increased flow in that area cannot be handled by the existing eight inch collection laterals. With the large increase in flow along the east side of Vermont Avenue, more collection laterals may need to be installed to adequately capture the flow and distribute it to the trunk line servicing the area. The total increased flow to the area will have an increase of peak flow from 4.23 cubic feet per second to 9.90 cubic feet per second. Areas of potential impact are shown in Figure 5.5.

Trunk sewer capacity is highly dependent on upstream and downstream flows. The trunk line south of 220th Street past the Specific Plan area is undersized for flow in the area. With an increase of 5.6 cubic feet per second, this trunk line would need to be addressed. Strategies that could address the flow need include:

- Installation of a pumping station which could provide pressure to the line
- Allowing more sewage flow through it;
- Increasing the size of the trunk; or
- Increasing the slope at which the trunk carries the sewage.

Using the same low flow data from the water service, the trunk line would still be undersized and would need to be addressed. The peak factor would increase the flow by 2.8 cubic feet per second. As these collection trunks span the entire collection system of LACSAN, it will evaluate all development that will occur and conduct its own analysis of changes to the service trunk and necessary sewer infrastructure upgrades.

Figure 5.5 Sewer Services Area of Concern



# STORMWATER SERVICE

#### STORM DRAINAGE EXISTING CONDITIONS

Stormwater runoff in the Specific Plan area is managed by closed and open drainage channels. The primary source for drainage is a 10-foot reinforced cement concrete channel, which is also the north boundary of the Specific Plan Area. All but two sections of pipe drain into this channel, including the five-foot reinforced cement concrete channel that is located on the north side of West 220th Street. All drainage basins in the area connected to this channel connect via reinforced concrete pipe ranging from 18 inches to 84 inches in size. This drainage channel drains east and connects to the Dominguez Channel located to the northeast in the City of Carson. The storm drains on the southern part of the Specific Plan area drain south, eventually connecting with the Wilmington Drain. Figure 5.6 illustrates the storm drain system within the Specific Plan area.

#### STORM DRAINAGE FUTURE CONDITIONS

Stormwater services in the Specific Plan area are connected to the large network of open channel drains which are tied to a larger collection basin. Stormwater flow in these channels is greatly dependent on upstream and downstream flow. Buildout of the Specific Plan will generate little increase in runoff to the existing drainage system, since the area is completely developed.

New development will primarily affect the existing impervious surfaces surrounding Harbor-UCLA Medical Center and Vermont Avenue. The volume of stormwater runoff is expected to not significantly change due to the minimal disturbance of areas having existing pervious surfaces. Areas designated as West Carson Residential 1 are the primary pervious surface locations in the Plan Area, which will remain primarily undisturbed.

Recent trends from the National Oceanic and Atmospheric Administration (NOAA) indicate rainfall events increasing in intensity, but decreasing in duration. This increased intensity does not allow as much stormwater to be captured by pervious surfaces and increases instantaneous flow on impervious surfaces. This trend should be monitored by the County's stormwater management team for future development.



Example photo of a pervious surfaces used to manage stormwater.



Example photo of a pervious surfaces used to manage stormwater.


WEST CARSON TOD SPECIFIC PLAN [211]

#### GREEN INFRASTRUCTURERECOMMENDATIONS

Impervious roadways frequently wash stormwater runoff containing harmful pollutants into nearby water bodies, such as rivers and flood control channels, which lead directly to the ocean. These harmful pollutants include substances commonly present on roadway surfaces, such as dirt, oil, grease, toxic chemicals, and trash, and can harm wildlife in local water bodies as well as nearby plants and vegetation. Impervious roadways can also contribute to problems with stormwater quantity. When stormwater falls onto impervious surfaces, it cannot seep into the ground and therefore can cause flooding on roadways.

Public Works has developed Green Infrastructure Guidelines to guide new construction and reconstruction of road and flood projects. The goal of the guidelines is to incorporate sustainable practices into the design, construction, and operation of Public Works' infrastructure. The guidelines provide low-impact development (LID) design options to consider during planning or designing of road and flood projects intended to manage stormwater runoff.

The Specific Plan recommends that all new development projects that involve the construction of new roadway projects shall conform to the Green Infrastructure Guidelines as set forth by Public Works. The guidelines define roadway projects to include the new and reconstruction of public roads, maintenance access roads, road widening, medians, bike paths, sidewalks, parking lots, grade separation, etc. Further, all new development projects shall incorporate the following best management practices as identified by the guidelines:



HOA.103086245.1

#### Permeable Surfaces

Permeable surfaces should be incorporated whenever feasible to allow infiltration of rainfall and to reduce the total volume of runoff, replenish groundwater, and improve water quality. The following lists some of the guidelines for the application of permeable surfaces from Public Works' Green Infrastructure Guidelines:

- »» Permeable sidewalks shall adhere to existing Public Works standards for sidewalk design.
- »» Permeable access roads are not recommended for roadways with high volume of equipment trucks, as they can cause damage to permeable surfaces.
- »» Permeable pavement and underdrain systems for parking lots shall be directed toward LID-type best management practices if needed to achieve the required volume reduction.
- »» Permeable alleys are recommended for alleys that are less than eight-feet wide since they prevent access from heavy vehicles.

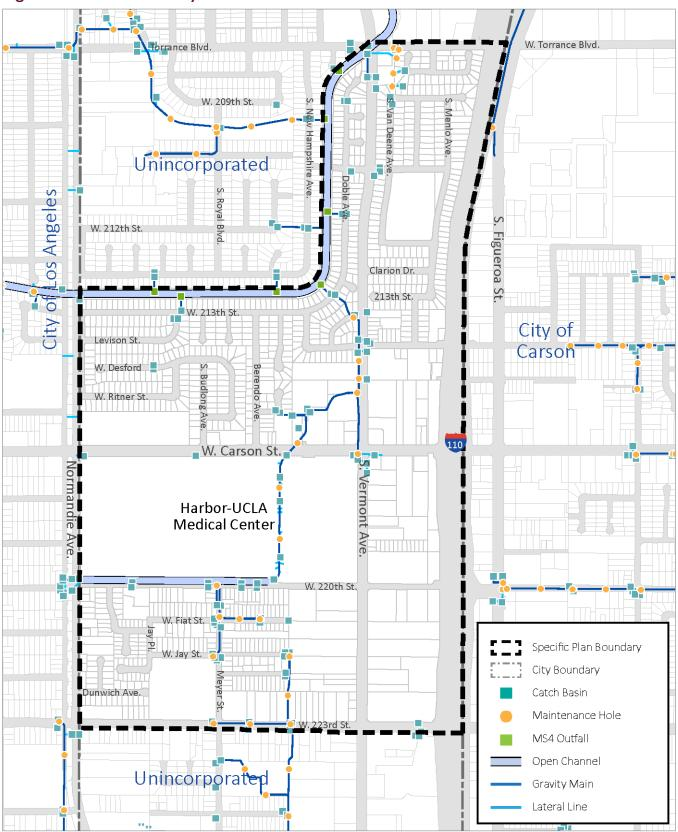
#### Vegetation and Landscaping

Vegetation and landscaping elements such as vegetated swales, vegetated buffers, planter/tree box filters, bioretention, and filter strips are intended to maximize available permeable space in an area to reduce pollutant concentrations in stormwater runoff and reduce runoff rates. The following lists some of the guidelines for the application of vegetation and landscaping from Public Works' Green Infrastructure Guidelines.

- Vegetated swales shall be designed in accordance with Chapter 3 of Public Works' Best Management Practices Design and Maintenance Manual.
- **2.** Vegetated swales are recommended in areas where slope is between one and six percent.
- Plant species for vegetates swales shall be tolerant to both extreme wet and dry conditions. Refer to the vegetated swale plant list of Public Works' Best Management Practices Design and Maintenance Manual.
- **4.** Vegetated swales should be greater than 100 linear feet in length and at least 12 inches in depth from the top of the sidewalk to the swale bottom.

WEST CARSON TOD SPECIFIC PLAN [213]

Figure 5.6 Storm Drain System



- 5. Bioretention facilities shall be designed in accordance with Chapter 5 of Public Works' Best Management Practices Design and Maintenance Manual.
- 6. Planting/tree box filter designs should typically incorporate a concrete vault filled with a bioretention soil mix and vegetation, and may contain an underdrain connected to an adjacent flood control conveyance.

# SOLID WASTE MANAGEMENT

The Specific Plan area utilizes the residential/commercial franchise system for solid waste collection services. Currently, Calmet Services Incorporated provides trash collection and recycling services to the unincorporated residents of Oceanview-La Rambla-West Carson under an exclusive residential franchise agreement with the County.

Key issues surrounding waste management within the County include increasing volumes of waste being disposed and generated, lack of solid waste processing facilities to accommodate volumes of waste generated, and public opposition towards the construction of new solid waste management facilities. As available space for landfills becomes more limited, local jurisdictions shall implement effective waste management strategies to reduce solid waste volumes.

In 2014, the County Board of Supervisors (Board) adopted a Roadmap to a Sustainable Waste Management Future. This roadmap outlines the process by which the County can implement strategies to reduce solid waste generation in unincorporated areas and with County operations. The West Carson community is part of this program, which includes goals of reducing solid waste destined for landfills by 80 percent by 2030 and 95 percent by 2040.

# **ELECTRICAL SERVICES**

Electricity is provided to the Specific Plan area by Southern California Edison (SCE), a private utility company. SCE sets its own service standards, with oversight from the California Public Utilities Commission (CPUC), and facility improvement strategies. Electricity is transmitted by above-ground power lines that currently supply sufficient electrical service to the Specific Plan and have adequate capacity to serve the area with buildout of the Plan.

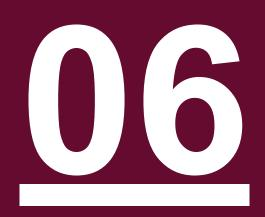
# NATURAL GAS SERVICES

The Southern California Gas Company, a subsidiary of Sempra Utilities (The Gas Company), a private utility company, is the natural gas service provider for the Specific Plan area. Natural gas pipelines exist along all major street rights-of-way within the area.

The analysis and decision on capacity to meet future demand under buildout of the Specific Plan will be conducted by The Gas Company in coordination with the County at the time development occurs and building plans are submitted.

# TELECOMMUNICATIONS AND CABLE SERVICES

AT&T and Time Warner, two separate private utility companies. both provide local and lona distance telecommunications services in the Specific Plan area. Time Warner Cable provides cable and high-speed internet services. Various wireless carriers provide service within the Specific Wireless communications facilities, either Plan area. freestanding or attached to a building or structure, are required to comply with the design guidelines, as well as approval of a conditional use permit. Conditional use permits for wireless communications facilities shall expire 10 years from the date of approval, unless amended or extended by the planning commission or hearing officer.



**ECONOMIC DEVELOPMENT STRATEGY** 

WEST CARSON TOD SPECIFIC PLAN [217]

# ECONOMIC DEVELOPMENT STRATEGY

#### INTRODUCTION

This chapter provides the Economic Development Strategy for the Specific Plan. The Specific Plan area is expected to undergo sizable growth in employment to support uses related to the hospital such as medical offices; education, research, and development uses; and commercial offices and retail. The strategy provides economic analysis, a financing strategy, and policy recommendations to realize the full potential of the County's investments in the Harbor-UCLA Medical Center campus and Metro's investments in the Silver Line Carson Street station.

The economic development strategy includes:

- »» Implementation strategies to help local stakeholders that enhance West Carson's ongoing economic vitality.
- »» Assessment of the extent to which current strategies are relevant given the unique context of this unincorporated area.
- »» Recommendations for stimulating job growth, balancing employment and housing opportunities, and spurring new investment to help revitalize the West Carson area.

#### OPPORTUNITIES FOR ECONOMIC DEVELOPMENT

Three events present incredible economic opportunity drivers for the West Carson community:

- »» Redevelopment and expansion of the Harbor-UCLA Medical Center campus that will nurture emerging biomedical cluster.
- »» The extension of the Metro Silver Line to San Pedro (and potential station relocation) that could bring more commuters and increase demand for new housing.
- »» Potential synergies with new mixed-use developments underway in the City of Carson.

The intent of this Specific Plan is to leverage these public and private investments by creating employment and housing development opportunities in the plan area to serve the greater West Carson community.

The following strategies and recommendations offer a road map to help West Carson achieve its full economic development potential. This includes capitalizing on the district's existing strengths, evaluating key policies already in place, and refining the approach to meet the unique needs of West Carson.

Strategies and initiatives targeted to the Specific Plan Area include:

- **1.** Support the health and biotechnology industries with logistical support and new funding tools.
- **2.** Preserve employment-rich land uses in industrial flex zones while allowing for new residential where appropriate.
- Improve perceptions of public safety to help attract new investment.

#### Support Health and Biotech Industries

The County already has a specific economic development policy to support the healthcare and biomed industries:

#### 1.1 Economic Development Element

The General Plan Economic Development Element was designed to help the unincorporated County expand its economy, provide jobs, support businesses, and achieve revenue growth.

**Policy ED 1.4:** Encourage the expansion and retention of targeted industries and other growth economic sectors, such as the entertainment industry, aerospace industry, agriculture, transportation/logistics, healthcare, biomed/biotech, hospitality, and tourism.

The West Carson community has strong ties to at least two of the high-growth sectors targeted for expansion in the above policy—healthcare and biomed/biotech.

The County's active involvement in the redevelopment of Harbor-UCLA Medical Center indicates that nurturing the healthcare industry in West Carson remains a significant priority. With respect to biomed and biotechnology, the economic development element cites the lack of high-tech industrial or office space as a major impediment to growing this well-paying cluster. To this end, the inclusion of 200,000 square feet of new research space for biomedical research at the Harbor-UCLA campus should help establish momentum.

WEST CARSON TOD SPECIFIC PLAN [219]

A feasibility assessment for developing a biotechnology partnership plan, released in 2011, confirmed this need. Among the findings—Enhancing the feasibility of a thriving biotech field would require seeding the initial development of multi-tenant commercial bioscience facilities "as part of an integrated medical district development approach at several of the public hospital campuses, especially those which have research partnerships in place." While LA BioMed currently has its own plans for expansion, the County seeks to amplify these efforts further by helping support a new Biotech Park at the western edge of Harbor-UCLA Medical Center through a public/private partnership to develop an additional 250,000 square feet of biotech park space.

#### 1.2 County Economic Development Trust Fund (CEDTF)

In an effort to promote economic development and increase County household income through job attraction and retention, the Board voted to create the County Economic Development Trust Fund (CEDTF). The CEDTF uses one-time funds from the sale of redevelopment agency assets to target catalytic projects, support small businesses and manufacturers, invest in emerging sectors, and promote exports. Specifically, the CEDTF includes a revolving loan fund targeted to the bioscience industry.

The Bioscience Revolving Loan Fund would support the County's cluster-based development strategy by supporting organizations that represent the bioscience cluster, including emerging businesses in the area surrounding LA BioMed. The fund would start with a \$1 million initial balance and grow to \$4 million in fiscal year 2021–22; it would also include a grant program to fund best-practice cluster development (\$125,000 initially, increasing to \$2 million by 2021–22). Initial funds could be used to help attract and provide technical assistance to biomed firms and encourage campus success.

#### 1.3 Other Strategies

In addition to the implementation plan that the County is currently undertaking, there are additional strategies for promoting the success of the healthcare and biomed industries in West Carson.

#### 1.3.1 Promote Coordination with Local Universities and Colleges

A key component to the success of the biomed industry will be collaboration with local universities and colleges. Mission Bay in San Francisco was able to create a successful biotech hub due to its co- location with UCSF. The inclusion of UCLA on the campus is critical, but the County should also facilitate collaboration with CalTech and USC because its students and faculty will be critical allies.

#### 1.3.2 Improve Infrastructure Related to the Biomed Industry

The County should ensure that broadband and/or other relevant infrastructure is available at competitive prices and levels of service. The County should consider making the unused capacity available to businesses at a reasonable cost.

#### 2. Preserve High-Value Industrial with Employment-Rich Uses

Developers continue to pressure the County to convert industrial-zoned land into residential uses. With a housing affordability crisis and general lack of supply, the idea of creating more housing on sites with aging industrial uses can be tempting. However, it is critical to the economic health of the County and West Carson that any conversion of industrial land be done strategically to avoid incompatible use adjacencies and preserve job-generating uses. The County's employment district classifications (below) can help ensure a nuanced approach that supports a gradual transition to other uses where appropriate.

#### 2.1 Economic Development Element

**Policy ED 2.1:** Protect industrial lands, especially within Employment Protection Districts, from conversion to non-industrial uses.

The General Plan analyzes employment districts throughout the County and organizes them into two general categories.

- »» Employment Protection Districts
- »» Industrial Flex Districts

**Employment Protection Districts,** with high employment densities and heavy industrial activity, feature policies that discourage land conversion to more profitable short-term uses. Such conversions are increasingly common as rising home prices incentivize developers to seek zone changes to pursue greater returns on cost.

**Industrial Flex Districts** are slightly less restrictive; they preserve existing employment uses while simultaneously allowing for non-industrial uses, where appropriate.

The General Plan does not call for any Employment Protection Districts in West Carson, but it does designate at least four Industrial Flex Districts.

The Specific Plan area itself has one Industrial Flex District along Vermont Avenue just south of Carson Street. Employment generators there vary widely and include music production and metal fabrication facilities, silk-screening and embroidered apparel, medical supply outlets, and freight-forwarding brokerages.

However, the General Plan also notes that the Specific Plan area has seen a significant amount of large-scale residential development over the past several years. The remaining Industrial Flex District represents a very small portion of the Specific Plan area. Some residents would be attracted to residential opportunities in proximity to a major employment node—allowing for shortened commute times and less spending on transportation—the Flex District therefore allows for conversion to other uses over time, depending on market demand. These districts should retain the flexibility to preserve existing uses—including light industrial and/or uses related to the medical center—but still allow for other development as the market dictates.

#### 2.2 County Economic Development Program

The County has made significant strides toward developing a comprehensive economic development program over the past several years. The CEDTF mentioned above addresses industrial-zoned land as well as bioscience space. Articulating a holistic strategy was made especially urgent by the demise of Redevelopment and the elimination of the Enterprise Zone program. A dedicated implementation plan ("Economic Development Implementation Roadmap") provides strategies for achieving its four main goals:

- Supporting small business and manufacturers
- Investing in emerging sectors
- Targeting catalytic projects
- Attracting foreign investment and promoting exports

Specific programs and funding mechanisms that may be applicable to West Carson include the following:

#### 2.3 Manufacturing Business Loan Program

The Manufacturing Business Loan Program would be targeted toward manufacturers in Employment Protection Districts and Industrial Flex Districts. To qualified applicants, it would provide \$100,000 to \$500,000 in below market loans (fixed at three percent) for land acquisition, construction, working capital, machinery and equipment, and debt refinancing.

<sup>1</sup> http://file.lacounty.gov/bos/supdocs/98389.pdf.

#### 2.4 Catalytic Development Fund

The proposed Catalytic Development Fund would promote infill and brownfield development along designated transit corridors like West Carson. This fund would leverage new market tax credits and conventional bank financing to rehabilitate and upgrade industrial properties to house industries targeted by the County for development. The program parameters are currently under development.

#### 2.5 Façade Improvement Program

Improving existing façades is a relatively inexpensive means of updating the local streetscape to attract new tenants and activate the streetscape. The County has an existing Façade Improvement Program that could benefit the West Carson community. Under this program, the Community Development Commission (CDC) helps revitalize older commercial corridors by way of grants and technical assistance for property owners to design, construct, and otherwise improve their storefront facades.

Although West Carson is not currently targeted under this program, the County may want to consider West Carson for this program in the future. As discussed earlier, the Study Area has seen no new retail development in at least 10 years. Meanwhile, the principal shopping center, located north of West Carson Street between Normandie Avenue and South Vermont Avenue, is showing signs of age, with a strip mall configuration dating back to 1962.

### 3. Address Public Safety Issues Related to Homelessness

West Carson residents and other local stakeholders cite homelessness as a significant obstacle to revitalizing the Study Area. Already at crisis levels across the County, homelessness in West Carson is exacerbated by mental health patients being discharged from Harbor-UCLA. According to law enforcement, Harbor-UCLA is an emergency center for mental health patients, who are often discharged without access to transportation or transitional housing. This results in a large mentally ill homeless population surrounding the medical center campus, and few residents feel safe enough to walk along West 220th Street at its southern border.<sup>2</sup>

The following strategies should be implemented to address issues related to homelessness in West Carson:

## 3.1 New Public Health Initiatives and Homeless Strategies

The County has the second largest publicly run healthcare system in the nation. The County Department of Health Services (Health Services) currently operates four public hospitals, including Harbor-UCLA Medical Center. The County also provides mental health services through the Department of Mental Health (Mental Health), the largest municipal mental health department in the nation.

Coordination among the myriad departments and agencies that treat mentally ill homeless patients in the area has been a challenge, but may soon become easier. The Board voted in August 2015 to consolidate three of its health agencies under a single director. Some of the goals for this change are to improve information sharing between departments, lessen overcrowding in hospitals' psychiatric wards, and reduce homelessness among people with medical problems.

#### 3.2 New Funding Sources and Strategies

New dedicated funding sources at the County level may also help alleviate some of the issues associated with homelessness. In September 2015, the Board voted to pledge \$51 million in surplus revenue to expand funding for homeless programs and services. In February 2016, the Board released a detailed strategy for combating homelessness, which brought together 25 County departments, 30 cities, and dozens of community partners

Strategies from this Initiative that might be particularly beneficial in the case of West Carson include the following.

**Strategy A2:** Set of Discharge Planning Guidelines. Strategy A2 articulates a set of discharge planning guidelines for at-risk patients, bringing together the Departments of Health Services, Children and Family Services (Children and Family Services), Mental Health, Public Health, the Sheriff's Department (Sheriff's), Probation (Probation), the Veterans Administration, the Los Angeles Homeless Services Authority (LAHSA), the Hospital Association of Southern California, and others. The goal of this program is to prevent individuals from becoming homeless upon discharge.

**Strategy B7:** Interim/Bridge Housing for Those Exiting Institutions. Strategy B7 would address a critical gap in care for patients discharged from mental health care at Harbor-UCLA. It would bring together the

Homeless Services Authority, Health Services, Mental Health, Probation, Children and Family Services, and Sheriff's to develop and implement a plan to increase the interim/bridge housing stock across the County, including identification of funding that can be used to support the increase. Proposed zoning changes—particularly in the MU2 Zone—in the Specific Plan may also help support this, allowing bridge housing to be developed near the hospital at appropriate densities.

**Strategy E9:** Discharge Data Tracking System. There is currently no consistent method of identifying and tracking current and potentially homeless persons in jails, hospitals, the foster care system, or other public systems that may discharge people into homelessness. To the extent permitted by law, such identification is crucial to the implementation of effective and appropriate discharge planning.

#### 3.3 Other Revitalization Strategies

#### 3.3.1 Inter-jurisdictional Coordination

West Carson's central location borders a number of jurisdictions and municipalities, each with its own set of strategies for furthering economic development. Familiarity with these should inform any strategy for West Carson, which should be effectively coordinated to amplify their positive effects.

In Carson, for example, future plans for the 157-acre development site once proposed for an NFL stadium could have a significant impact on the West Carson community. The city has completed much of the environmental cleanup needed to remediate the property and recently entered into exclusive negotiations with Macerich Real Estate company to develop a large, regional-destination retail complex with a high-end fashion outlet. Such a large project may affect the viability of new local retail and increase the value of surrounding property for potential developers.

Closer to the Study Area, Carson is currently renovating Carson Street with a \$20 million streetscape program, extending from the Harbor Freeway (Interstate-110) east to the downtown. Meanwhile, housing developers in particular have been making significant investments along the corridor, intensifying Carson Street with vertical and horizontal mixed use. Outreach to these developers could provide helpful strategies for steering appropriate development to the West Carson community.

WEST CARSON TOD SPECIFIC PLAN [ 225]

#### 3.3.2 Improve Bicycle/Pedestrian Connections to Transit

Improving connectivity for cyclists and pedestrians between the Specific Plan area and the Metro Silver Line will increase nonmotorized activity along commercial corridors. Increased bike and foot traffic generally improves public safety and provides a critical mass to support more retail uses that can serve the community and the Harbor-UCLA Medical Center campus, making the campus more desirable for new tenants. Connectivity improvements identified in the Specific Plan should be implemented to assist with revitalization and increased retail strategies.

# 

IMPLEMENTATION AND ADMINISTRATION

WEST CARSON TOD SPECIFIC PLAN [227]

# IMPLEMENTATION AND ADMINISTRATION

#### **GENERAL ADMINISTRATION**

#### Specific Plan Adoption

The Specific Plan shall be adopted by ordinance according to the procedures established in Division 9 of Title 22 of the County Code.

#### Amendment to the Specific Plan

A Specific Plan Amendment may be initiated by the Board, the Commission, or upon application by a property owner or their designated representative. An amendment to the Specific Plan shall be processed in accordance with Division 9 of Title 22 of the County Code.

#### **Enforcement**

The Director is responsible for the overall administration and enforcement of the provisions of this Specific Plan.

#### **Applicability**

The Specific Plan shall apply to all new development projects for which a complete application has been filed on or after of the ordinance establishing this Specific Plan. Complete applications that were filed before the effective date of this Specific Plan shall comply with the regulations and applicable Title 22 provisions that were in effect at the time that the respective complete applications were filed.

#### Severability

If any provision of this Specific Plan or the application thereof to any person or circumstance is held to be invalid by a court of competent jurisdiction, such invalidity shall not affect the other Specific Plan provisions, clauses, or applications thereof which can be implemented without the invalid provision, clause, or application, and to this end the provisions and clauses of this Specific Plan are declared to be severable.

#### Relationship to Title 22

The provisions contained in the Specific Plan shall be considered to be in combination with the other applicable provisions of Title 22. Where provisions of this Specific Plan conflict with any other provision of Title 22, the Specific Plan shall govern. Where provisions of the Regulating Code in this Plan are silent, the other applicable provisions of Title 22 (Planning and Zoning) of the County Code shall govern.

Other requirements may apply. No provision in this Specific Plan shall eliminate the need for obtaining any other permit, approval, or entitlement required by the County, or any other applicable special district or agency, or the State or federal government or their agencies, or otherwise comply with applicable State and federal regulations or laws.

#### Interpretation

The Director or designee has the authority to interpret the intent of this Specific Plan if ambiguity arises concerning the meaning or appropriate application of the provisions of the plan. In so doing, the Director shall consider the following factors:

- >>> The case is similar to previous interpretations of similar provisions.
- "> The interpretation reflects satisfactorily the vision, intent and purpose of the Specific Plan.
- **>>>** The resulting project is consistent with the General Plan.
- »» The decision constitutes sound precedent for other similar situations.

Such interpretations may be appealed to the Commission and ultimately the Board in accordance with the appeal procedures of Division 9 of Title 22 of the County Code.

#### Nonconforming Uses

The nonconforming use and structure provisions in Section 22.172 of Title 22 of the County Code shall apply to all uses and structures in the area governed by the Specific Plan that were legally established or built prior to the effective date of this Specific Plan.

#### Specific Plan EIR Mitigation Monitoring

Pursuant to California Public Resources Code (PRC) section 21091.6, a summary of conditions of project approval shall be prepared to mitigate or avoid significant effects on the environment. The Environmental Impact Report (EIR) for the Specific Plan includes a Mitigation Monitoring Report that was completed prior to adoption of this Specific Plan.

WEST CARSON TOD SPECIFIC PLAN [ 229]

#### **Environmental Clearance**

The EIR is primarily a source of environmental information and disclosure for the County, the lead agency for the project. The EIR describes the potential impacts from the adoption of the Specific Plan. Subsequent development projects in the Specific Plan are anticipated as it builds out. The EIR has been prepared as a Program EIR (PEIR), as defined by section 15168 of the California Environmental Quality Act (CEQA) Guidelines, and subsequent projects that are within the scope of this EIR may be subject to a more limited environmental review process, as guided by the provisions of CEQA.

Use of a PEIR provides the County with the opportunity to consider broad policy alternatives and program-wide mitigation measures. It provides the County with greater flexibility to address project-specific and cumulative environmental impacts on a comprehensive basis. Agencies generally prepare PEIRs for programs or a series of related actions that are linked geographically; are logical parts of a chain of contemplated events, rules, regulations, or plans that govern the conduct of a continuing program; or are individual activities carried out under the same authority and having generally similar environmental effects that can be mitigated in similar ways.

#### Tiering for future projects consistent with the Specific Plan and EIR

2015 CEQA Guidelines § 15183 (excerpt):

- (a) CEQA mandates that projects which are consistent with the development density established by existing zoning, community plan, or general plan policies for which an EIR was certified shall not require additional environmental review, except as might be necessary to examine whether there are project-specific significant effects which are peculiar to the project or its site. This streamlines the review of such projects and reduces the need to prepare repetitive environmental studies.
- (b) In approving a project meeting the requirements of this section, a public agency shall limit its examination of environmental effects to those which the agency determines, in an initial study or other analysis:
- (1) Are peculiar to the project or the parcel on which the project would belocated,

- (2) Were not analyzed as significant effects in a prior EIR on the zoning action, general plan, or community plan, with which the project is consistent,
- (3) Are potentially significant off-site impacts and cumulative impacts which were not discussed in the prior EIR prepared for the general plan, community plan, or zoning action, or
- (4) Are previously identified significant effects which, as a result of substantial new information which was not known at the time the EIR was certified, are determined to have a more severe adverse impact than discussed in the prior EIR.
- (c) If an impact is not peculiar to the parcel or to the project, has been addressed as a significant effect in the prior EIR, or can be substantially mitigated by the imposition of uniformly applied development policies or standards, as contemplated by subdivision (e) below, then an additional EIR need not be prepared for the project solely on the basis of that impact.

This approach is consistent with the tiering provision in PRC section 21083.3 and CEQA Guidelines section 15183 for "Projects Consistent with a Community Plan, General Plan or Zoning." This tiering opportunity is only available for plans (e.g., specific plan) for which an EIR has been prepared.

Note that tiering under these provisions will require environmental review and documentation to substantiate that a subsequent project does not result in any new potentially significant impacts. Such review (under PRC section 21083.3/15083) could be documented in the form of an Initial Study to ensure "topic by topic" review and substantiation. Once consistency has been substantiated and review shows that the project would not result in new significant impacts, neither a mitigated negative declaration nor an EIR would be required.

Additionally, no formal public review would be required. Projects may also be exempt from CEQA review pursuant to other sections of CEQA (e.g., exemptions for residential infill projects, statutory exemptions, or categorical exemptions) depending on the size of the project and type of development. The type of CEQA review needed for each project will be determined by County staff during their review of the type of project or development proposed.

In addition to a more limited review process, infill and transitoriented infill projects may qualify for streamlined environmental review. CEQA Guidelines section 15183.3 allows eligible projects to streamline the environmental review process by limiting the topics subject to review at the project level. California Public Resources Code sections 21099 and 21155.4 also limit review of environmental topics and exempt certain types of projects.

#### PROJECT REVIEW PROCEDURES

#### **Applications**

No new development or use shall be established under the Specific Plan, and no grading or building permits shall be issued for these uses, until an application has been approved for the required permit type listed in the Use Regulation tables in section 3.4 and pursuant to the applicable procedures set forth below.

#### Ministerial Site Plan Review

- Review Authority. For uses that are permitted in the respective Use Regulation table, the Director shall have the authority to review projects subject to a MSPR for compliance with the Specific Plan and other provisions of Title 22 of the County Code.
- Application Requirements. A Ministerial Site Plan Review application shall include all information required by the form provided by the Department, and payment of the required fee established in Title 22 of the County Code.
- 3. Determination. If the project complies with the provisions of the Specific Plan and other applicable provisions of Title 22, the Director shall grant the MSPR approval. Otherwise, the Director shall deny the application for a Ministerial Site Plan approval.

#### Minor Modifications

Minor modifications, as defined herein, shall not require a Specific Plan Amendment, but will be subject to the following "substantial conformance" determination.

- Review Authority. The Hearing Officer shall have the authority to review projects requesting a modification to the development standards identified in subsection 4 below, for substantial compliance with the applicable requirements of the Specific Plan and other provisions of Title 22 (Planning and Zoning) of the County Code.
- **2. Application Requirements.** A modification application shall include all information required by the form provided by the Department, and the payment of the required fee.
- **3. Procedures.** A modification request shall be subject to the public hearing procedures and requirements set forth in Title 22 (Planning and Zoning) of the County Code.
- **4. Determination.** If the Hearing Officer determines that the request for a modification is consistent with the principles and standards of the County Code, the Hearing Officer may approve the modification. Notwithstanding the foregoing, only the following development standards may be modified:

Table 7.1 Modifications

REQUIREMENT	MAXIMUM MODIFICATIONS
Setback	10%
Building Height	10%
Building Size/Massing	15%
Open Space Area/Landscaping	15%
Sign Height/Width/Area	10%
Parking Spaces	10%
Loading Areas	May be modified or waived

- **5. Appeals.** The decision of the Hearing Officer may be appealed or called up for review pursuant to the procedures and requirements of Division 9 of Title 22 of the County Code.
- **6.** Revisions to Modification. Revisions to a modification grant may be approved by the Director if the revisions do not affect the intent of the original approval. Revisions that would deviate from the intent of the original approval shall require approval of a new modification.

#### Specific Plan Modification Review

- Review Authority. The Hearing Officer shall have the authority to review projects subject to a Specific Plan Modification Review for substantial compliance with the applicable standards and implementing options of this Specific Plan and other applicable provisions of Title 22 (Planning and Zoning) of the County Code.
- **2. Application Requirements.** A Specific Plan Modification Review application shall include all information required by the form provided by the Department, and the payment of the fee set forth in Division 9 of Title 22 of the County Code.
- **3. Procedures.** A Specific Plan Modification Review shall be subject to the public hearing procedures and requirements set forth in Division 9 of Title 22 of the County Code.
- **4. Burden of Proof.** The applicant shall substantiate to the satisfaction of the Hearing Officer that:
  - a. Approval of the project conforms with the applicable provisions of this Specific Plan and other applicable provisions of Title 22 (Planning and Zoning) of the County Code.
  - **b.** Approval of the project is in the interest of the public health, safety, and general welfare.
  - c. Site layout, open space, orientation and location of buildings, vehicular access, circulation and parking, setbacks, heights, and walls and fences are designed to provide a desirable environment within a unifying context that encourages increased pedestrian activity and promotes compatibility among neighboring land uses.
  - **d.** Architectural character, scale, quality of design, building materials, colors, screening of exterior appurtenances, and signs are designed to ensure compatibility of the development with the Specific Plan and the character of the neighborhood.
  - e. Project landscaping, including its location, type, size, color, texture, and coverage of plant materials at the time of planting are designed and developed to provide visual interest, complement buildings and structures, and provide an attractive environment for the public. The project landscaping shall also include measures to provide for irrigation, maintenance, and protection of landscaped areas.

- f. Parking areas are designed and developed to buffer surrounding land uses, complement pedestrian-oriented development, enhance the environmental quality of the site such as to minimize stormwater run-off and the heatisland effect, and achieve a safe, efficient, and harmonious development.
- **g.** Lighting and lighting fixtures are designed to complement buildings, are of appropriate scale, avoid creating glare, and provide adequate light over walkways and parking areas to foster pedestrian safety.
- **5. Appeals.** The decision of the Hearing Officer for the Substantial Conformance Review may be appealed or called up for review pursuant to the procedures and requirements of Division 9 of Title 22 of the County Code.
- 6. Revisions to Specific Plan Modification Review. Revisions to the Substantial Conformance Review may be approved by the Director if the revisions do not affect the intent of the original approval. Revisions that would deviate from the intent of the original approval shall require the approval of a new Specific Plan Modification Review.

#### Conditional Use Permit

When a conditional use permit is required under this Specific Plan or otherwise required under Title 22 (Planning and Zoning) of the County Code, the review procedures for a conditional use permit shall be the same as those prescribed in Division 9 of Title 22 of the County Code.

## IMPLEMENTATION AND FINANCING STRATEGY

There are a number of grant, loan, and value capture funding mechanisms that could finance the infrastructure and community benefits identified in this Specific Plan. These resources are detailed in this section.

## LOCAL TAX INCREMENT AND ASSESSMENT DISTRICTS

#### **Enhanced Infrastructure Financing District**

The Enhanced Infrastructure Financing District (EIFD) is a new funding mechanism that was signed into law on September 2014. Its main purpose is to finance a wide array of infrastructure projects with "communitywide significance," from parks and brownfield remediation to transit improvements and affordable housing.

An EIFD can be created by a city, county, or joint powers authority to fund specific infrastructure and economic development projects as outlined in the financing plan. EIFDs can also leverage multiple funding streams to achieve these goals—including a tax increment (if approved by voters), assessment revenues, fees, and other sources such as State and federal grants.

EIFDs share a number of similarities to Community Revitalization Investment Authorities (CRIAs)—another funding mechanism recently authorized in California to help carry out revitalization activities. However, a CRIA must operate within an investment area that meets the State's criteria of a disadvantaged community (generally, the district must consist of households making no more than 80 percent of the State's median household income). Therefore, an EIFD would be more viable in West Carson's case than a CRIA, with the census-designated place's (CDP) higher incomes and below average unemployment rates.

Unlike a CRIA, however, an EIFD can be established without voter approval and does not require an affordable housing set-aside. EIFDs may not issue debt without a 55 percent vote of the district's registered voters, nor can revenues be used to fund ongoing maintenance and operations. Because an EIFD's strength lies in the power of tax increment financing, Harbor-UCLA's tax exempt status would be a constraint in West Carson's case; none of the assessed improvements associated with the medical campus could be applied toward the increment. Nonetheless, if the Specific Plan were to jumpstart a new wave of investment along West Carson and Vermont, those revenues could be tapped for any number of

improvements, including transit station improvements, water and sewer infrastructure, pedestrian connectivity, and other streetscape amenities.

#### **Special Assessment Districts**

Special Assessment Districts can be used to fund any improvement that provides a "direct and special" benefit to the assessed property. By this definition, improvements like the recommended medians, sidewalks, lighting, art, and benches that improve connectivity, as well as safety improvements like private security, can be funded via Special Assessment, while "general" benefits like schools may not.

There are two primary challenges in establishing Special Assessment Districts, particularly for those in already developed areas. The first is that total property taxes can only increase a certain amount before new development is disadvantaged relative to properties not subject to an assessment. The second challenge is that assessment districts require a majority vote of property owners weighted by property value to pass. All the affected properties must stand to benefit from that particular improvement, and no assessment can exceed the "reasonable cost" of its special benefit to that parcel. One benefit to forming a Special Assessment District in West Carson's case, however, is that non-profit uses like Harbor-UCLA would *not* be exempt from paying dues, thereby substantially increasing the available revenue stream.

#### **Business Improvement District**

A Business Improvement District (BID) is a common type of Special Assessment District that assesses business and/or property owners to fund maintenance, marketing, and other activities, including additional public services or improvements. If such a district were to be formed in West Carson, funding could be applied toward enhanced sanitation and cleaning as well as other streetscape and pedestrian improvements.

The County would need to undertake extensive outreach to the property owners to educate them on the benefits and obtain majority support before moving forward with formation. If support can be obtained, a BID is a powerful tool for raising funds to provide enhancements to the area, but cannot be used to issue bonds.

Under the California Parking and Business Improvement Area Law of 1989 and Property and Business Improvement District Law of 1994, a district can be established via a County resolution of intent to form a BID. If a majority of property owners do not protest the resolution during a subsequent public hearing, an advisory board would be

WEST CARSON TOD SPECIFIC PLAN [237]

appointed. Once formed, a special assessment can be charged to commercial property or business owners for an amount proportional to the benefits they will receive.<sup>1</sup>

#### **Landscape and Lighting District**

Like a BID, a Landscape and Lighting Assessment District (LLAD) is another type of Special Assessment District that could be applied in West Carson to fund new street and pedestrian lights, landscaping, parkways, medians, and other amenities, and require benefits to accrue proportionately to the assessed properties. LLADs are more flexible than BIDs in that they can issue bonds and require a simple majority of property owners for formation. The Study Area is already encompassed by one such LLAD that provides funding to maintain street lights. There have been no LLADs established by the County for amenities like pedestrian lighting; forming such a district in West Carson would require creating a new Special Assessment District dedicated to that purpose.

Given the same barrier to entry as a BID, formation of an LLAD that can issue bonds for the commercial areas that are supported by and include the Harbor-UCLA Medical Center is a better approach for raising local funds than the formation of a BID.

#### OTHER LOCAL SOURCES OF FUNDS

#### **Development Impact Fees**

Development impact fees are another potential funding source for affordable housing, parks, and recreational open space. These fees, paid by new residential and commercial development projects, must only be used to pay for improvements that can be demonstrated to serve new residents and businesses (from new development), but these fees can be combined with other funding sources to fund a project that serves both new and existing residents or businesses. A nexus study—which calculates the new increment of development, estimates the portion of an improvement project attributable to that increment of growth, and allocates the fee among the new development projects by land use—is required by State law for implementation. Additional impact fees, such as a transportation and traffic impact fee, could be considered as a means to fund additional improvements that enhance mobility.

BID assessments cannot be charged to residential properties or land zoned for agriculture.

#### Revenue Bonds

Public activities that are revenue generating and create sufficient cash flow to cover operating costs and debt service can potentially issue tax-free municipal debt to cover the cost of capital improvements. A common example of this is revenue bonds for parking garage construction where there is pay parking.

#### General Obligation Bonds and Other Public Debt

New commercial and lodging projects could generate significant new sales tax and transit occupancy (lodging) tax revenues that will flow into the County's General Fund. This new money could be used to finance debt service on tax-exempt debt obligations so that existing activities provided through the General Fund are not impacted. Such a General Obligation bond, however, requires a two-thirds vote of local residents (except for educational facilities) to approve. Alternatively, for facilities that can serve as collateral for debt, certificates of participation are a public finance technique that do not require voter approval.

#### REGIONALAND STATE SOURCES OF FUNDS

#### Affordable Housing and Sustainable Communities

The 2006 Global Warming Solutions Acts (AB 32) established a cap and trade system in California. The system establishes quarterly auctions of carbon allowances, whose proceeds are deposited into a Greenhouse Gas Reduction Fund. Using revenue from this fund, the Strategic Growth Council administers the Affordable Housing and Sustainable Communities (AHSC) program, which funds land-use, housing, transportation, and land preservation projects to support infill and compact development that reduces greenhouse gas emissions.

Projects that can show the Strategic Growth Council that they reduce vehicle miles traveled by locating near transit are most competitive for funds. However, the market for carbon emissions has shown itself to be relatively unstable. Rather than trading emission allowances, companies are reducing emissions. While this is certainly beneficial to the environment, it means that the future of this funding source is uncertain.

#### Infrastructure State Revolving Loan Fund

The California Infrastructure and Economic Development Bank (I-Bank) loans money for infrastructure projects around the State. The I-Bank is the State's general purpose financing authority that finances public infrastructure and private development projects that promote economic development and revitalize communities.

Eligible project categories in West Carson could include the rehabilitation of streets and highways, water supply and flood control, new parks and recreational facilities, expanded public transit, public safety features, and power and communications facilities.

Recent loan recipients in Southern California have included the City of San Gabriel, which borrowed \$3.8 million at 3.5 percent interest to upgrade, reconstruct, and rehabilitate its public streets.

#### Integrated Regional Water Management Grant

Using funds from Proposition 1, the water bond passed by California voters in 2014, the California Department of Water Resources will award over \$510 million in Integrated Regional Water Management Grants for planning and implementation projects throughout the State, with \$98 million specifically allocated to the Los Angeles region starting in 2016. Projects can include stormwater capture, water reuse, and other green streets measures.

Eligible projects for West Carson could include stormwater capture, water reuse, providing new open space, and other green streets measures.

#### Caltrans Active Transportation Program

Caltrans's Active Transportation Program (ATP) consolidates various State and federal transportation programs, including the federal Transportation Alternatives Set-Aside (TA Set-Aside), Bicycle Transportation Account, and State SRTS. Approximately \$122 million were awarded through the fiscal year 2016–2017 ATP and distributed to three categories: statewide competition (50 percent), MPO projects for regions with 200,000 or more residents (40 percent), and small urban and rural regions with populations of less than 200,000 (10 percent). In 2016–2017, ATP funds came from the following sources.<sup>2</sup>

Source	FY 2016–2017 Funding
State Funds	\$34,200,000
Surface Transportation Block Grant Program Set-Aside for Transportation Alternatives	
(Federal)	\$65,455,000
Other Federal	\$19,950,000

Although some programs request only State funds, most include a combination of funding from all available sources.

The goal of ATP is to encourage increased use of active modes of transportation, including walking and biking, as well as the safety and mobility of non-motorized users. Eligible projects in West Carson could include developing new bikeways and walkways, including a pedestrian bridge, and adding new landscaping, traffic control devices, and enhanced street lighting.

Southern California Association of Governments (SCAG) administers the regional portion of the ATP and relies on the California Transportation Commission's Call for Proposals process to select the capital projects to be funded through the regional program.

Funding for the West Carson Community Bikeways plan was awarded through this program in 2015, with \$425,000 to be allocated for bike improvements through 2019.<sup>3</sup>

http://www.dot.ca.gov/hq/transprog/ctcliaison/2016/0516/22\_4.12\_orig\_PPt.pdf.

<sup>3</sup> http://www.catc.ca.gov/programs/ATP/2015/2015 ATP Staff Recommendation-Statewide Small Urban-Rural.pdf.

WEST CARSON TOD SPECIFIC PLAN [241]

#### FEDERAL SOURCES

#### **Federal Transportation Sources**

The Fixing America's Surface Transportation (FAST) Act was signed into law in December 2015, and authorizes federal funding for a wide array of transit improvements through fiscal year 2020. It includes a number of potential funding sources that could benefit the West Carson TOD Study Area, including Capital Investment Grants, Urbanized Area Formula Grants, and Surface Transportation Block Grant Programs. These funds are administered through Caltrans's ATP program, described above.

The FAST Act also established a new National Surface Transportation and Innovative Finance Bureau within the United States. Department of Transportation to serve as a consolidated resource for providing local government agencies with federal funding, financing, and technical assistance.

#### **Grants: Surface Transportation Block Grant Program**

The Surface Transportation Block Grant Program (STBG) is one of the primary flexible funding sources available for transit at the local level. These funds may be used for a wide array of transit corridor capital improvements, including public transportation capital improvements, fringe and corridor parking facilities, bicycle and pedestrian facilities, and intercity or intracity bus terminals and bus facilities.

STBG funding is apportioned directly to SCAG by the Federal Highway Administration. The funding is allocated by the State of California, with a nonfederal funding match requirement of 11.47 percent.

With respect to planning, SGBG funds can be used for surface transportation planning activities, wetland mitigation, transit research and development, and environmental analysis. Other eligible projects under STP include transit safety improvements and most transportation control measures. STP funds are distributed in a state based on population and other programmatic categories.

#### Transportation Alternatives Set-Aside

Within the STBG funding above is a set amount called the Transportation Alternatives "Set-Aside" (formerly Transportation Alternatives Program, or TAP). The TA Set-Aside finances projects defined as "transportation alternatives," including on-road and off-road pedestrian and bicycle facilities, recreational programs, infrastructure projects for improving "nondriver" access to public transportation, enhanced mobility, community

improvement activities, and environmental mitigation. It also funds activities related to the former SRTS program, which helped fund the construction of infrastructure-related projects on public roads and bicycle-pedestrian pathways near schools. A funding commitment in the vicinity of Meyler Street Elementary School or Van Deene Avenue Elementary School, for example, could finance sidewalk improvements, traffic calming and speed reduction improvements, pedestrian and bicycle crossing improvements and bridges, on-street bicycle facilities, off-street bicycle and pedestrian facilities, secure bicycle parking facilities, and traffic diversion improvements anywhere within two miles of the school.

State Departments of Transportation (DOTs) and MPOs are not eligible entities as defined under the statute, and therefore are not eligible project sponsors for TA Set-Aside funds. However, such agencies may partner with an eligible entity project sponsor to carry out a project.

#### Economic Adjustment/Revolving Loan Fund

The Economic Development Administration, a bureau in the United States Department of Commerce, administers the Economic Adjustment/Revolving Loan Fund (RLF), which assists State and local entities in creating and implementing strategies to improve local economic conditions in areas that have experienced structural change in their economic bases.

The RLF provides capital to help small businesses and entrepreneurs expand production capabilities with gap financing. Businesses in West Carson looking for assistance would contact the local EDA Regional Office (Pacific Coast Regional) for information on interest rates. Maximum loans are \$650,000 per borrower with terms of seven years for working capital, 15 years for fixed assets, and 20 years for real estate. Start-up firms in the Biotech Park, as well as those looking to expand, could benefit from use of this loan program.

